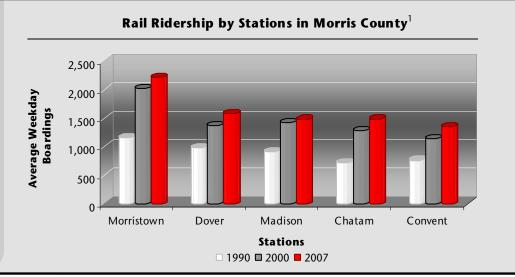
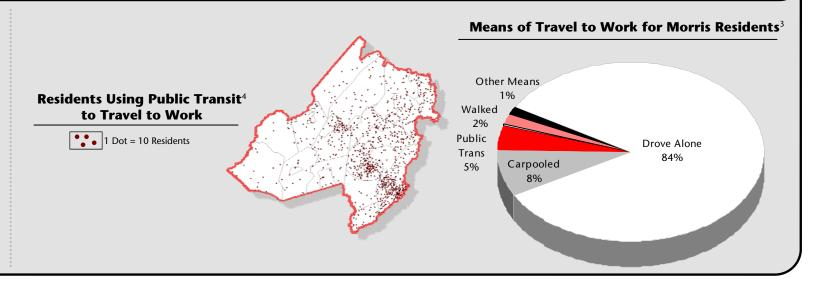


Public Transportation

- ◆ Total Rail Ridership for Morris County: 1990 — 6,578 2000 — 9,836 2007 — 11,263
- ♦ Over 20 Bus Lines
- ♦ 48 Park & Rides
- ♦ 19 Train Stations
- ♦ Rail Lines: Boonton, Morris & Essex



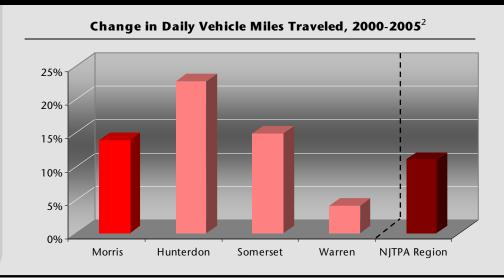


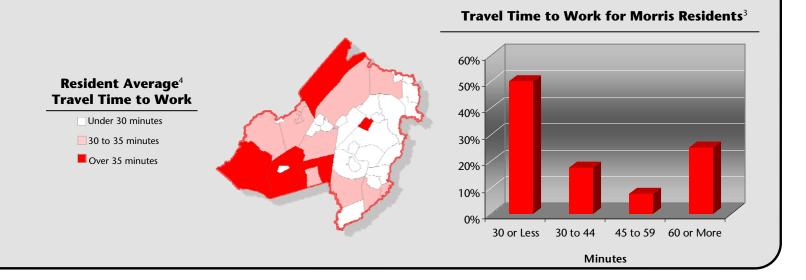
Automobile Travel

- ◆ Daily Vehicle Miles in 2005 for:
 Morris County 15.2 million
 NJTPA Region 144.8 million
 Statewide 203.1 million
- Over 160 Miles of Highway: I-80, I-287, US 46, US 202, US 206, NJ 10, NJ 15, NJ 23, NJ 124, NJ 159, and NJ 183 are available for travel
- ◆ Average Travel Time to Work in 2006 (in minutes) for:

Morris County — 28.3 (+/- 0.8) NJTPA Region — 31.0 (+/- 0.6) Statewide — 29.1 (+/- 0.2)

(Margin of Error shown in parenthesis)





Walking and Biking

- Trails fall under the varied jurisdiction of State, County and several different municipalities
- ♦ Over 100 miles of designated paths
- ♦ Households without Vehicles in 2006 for:
 Morris Co. 8,450 (+/- 1,628)
 NJTPA 285,738 (+/- 7,429)
 Statewide 358,636 (+/- 9,258)

(Margin of Error shown in parenthesis)

