
Transportation Improvement Program Fiscal Years 2020 - 2023

Routes Mileposts: N/A DBNUM: 15412

Name: ADA North, Contract 2

This contract will projects into compliance with current ADA design requirements that could not be completed within original design or construction time frames.



Counties:
Sussex Morris
Municipalities:

Various

NJDOT CIS Category: Multimodal Programs

RCIS Category:

Bike/Ped **Sponsor:**NJDOT

Air Quality Code: AQ2 (Exempt)

Est. Total Project Cost:

(Million) \$4.828

FY 2020 - 2023 TIP Cost: (Million) \$2.640

PHASE	SOURCE	2020	2021	2022	2023	
DES	STATE	\$.640				lΓ
CON	STBGP-FLEX		\$2.000			
		\$.640	\$2.000			

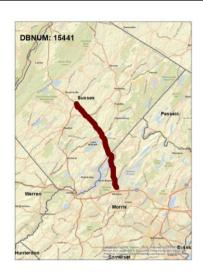
2024-2029

Transportation Improvement Program Fiscal Years 2020 - 2023

Routes 15 **Mileposts:** 3.0-19.53 **DBNUM:** 15441

Name: Route 15 Corridor, Rockfall Mitigation

This section of rock cuts includes the 2 highest-ranked cut slopes within the Rockfall Hazard Management System (RHMS) yet to be assigned for mitigation design; the group contains several other cut slopes ranked within the top 12%. The slopes exhibit many loose boulders and overhanging blocks, which, in conjunction with the limited catch areas, present the potential for falling material to impact the traveled roadway. In addition, within the last year, one location had a Rockfall event where a 20-ton boulder fell upon guiderail.



Counties:

Morris Sussex

Municipalities:

Jefferson Twp Lafayette Twp Sparta Twp

NJDOT CIS Category:

Safety Management

RCIS Category:

Safety

Sponsor:

NJDOT

Air Quality Code:

S2 (Exempt)

Est. Total Project Cost:

(Million) \$22.661

FY 2020 - 2023 TIP Cost: (Million) \$0.000

PHASE	SOURCE	2020	2021	2022	2023
CON	NHPP				

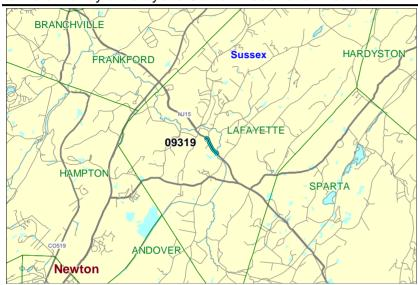
2024-2029
\$20.000
\$20.000

Transportation Improvement Program Fiscal Years 2020 - 2023

Routes 15 **Mileposts:** 17.56 **DBNUM:** 09319

Name: Route 15, Bridge over Paulins Kill

Initiated from the Bridge Management System, this project will replace the existing bridge, built in 1915, with a precast reinforced concrete three-sided rigid frame that will accommodate a 12' lane, 8' shoulder and 6' sidewalk in the northbound direction and a 15' lane and 7' sidewalk in the southbound direction. ADA compliant sidewalk and curb ramps will be provided to extend the southbound sidewalk to the driveway of Lafayette Center Preservation Foundation.



Counties:

Sussex

Municipalities: Lafayette Twp

NJDOT CIS Category:

Bridge Assets

RCIS Category:

Bridges

Sponsor:

NJDOT

Air Quality Code:

S19 (Exempt)

Est. Total Project Cost:

(Million) \$4.877

FY 2020 - 2023 TIP Cost: (Million) \$3.750

 PHASE
 SOURCE
 2020
 2021
 2022
 2023

 ROW
 STATE
 \$.250
 \$3.500

 CON
 NHPP
 \$3.500

 \$.250
 \$3.500

2024-2029

Transportation Improvement Program Fiscal Years 2020 - 2023

Routes 15 **Mileposts:** 17.00-19.53 **DBNUM:** 18344

Name: Route 15, Route 94 to Route 206/CR 565

Pavement resurfacing for Route 15, Route 94 to Route 206/CR 565. Pavement resurfacing to extend functional life. Project limit is from MP 17.00-MP 19.53 in Lafayette & Frankford Township, Sussex County.



Counties:

Sussex

Municipalities:

Lafayette Twp Frankford Twp

NJDOT CIS Category:

Road Assets

RCIS Category:

Road Preservation

Sponsor:

NJDOT

Air Quality Code:

O10a (Exempt)

Est. Total Project Cost:

(Million) \$5.967

FY 2020 - 2023 TIP Cost: (Million) \$7.248

PHASE	SOURCE	2020	2021	2022	2023
CON	NHPP		\$7.248		
			\$7.248		

	2024-2029
ľ	
ľ	

Transportation Improvement Program Fiscal Years 2020 - 2023

Routes 23 Mileposts: 27.00 - 31.20 DBNUM: 96039

Name: Route 23, Hardyston Township Improvements

This project provides safety, operational and drainage improvements within three sections of Route 23 in Hardyston Twp., Sussex County; Northern/Laceytown Road, East Shore Road, and Holland Mountain Road. Within the Northern/Laceytown Road and the East Shore Road sections, localized operational and safety enhancements will be implemented with; minor geometric improvements, drainage upgrades, pavement resurfacing, pavement striping and marking and other safety countermeasures. The Holland Mountain Road section will be extensively reconstructed to improve intersection operation and enhance safety. This work will consist of widening Route 23 and Holland Mountain Road to accommodate through traffic and all turning movements at the intersection. A two-way left turn lane will be constructed on Route 23, at the Holland Mountain intersection, extending approximately 2,500 feet (0.45 mile) north of the intersection. A portion of Snufftown Road will also be reconstructed to improve the intersection alignment with Route 23 and Holland Mountain Road. A new traffic signal at the Route 23/Holland Mountain Road/Snufftown Road intersection will also be constructed.



Counties:

Sussex

Municipalities:

Hardyston Twp

NJDOT CIS Category:

Safety Management

RCIS Category:

Safety

Sponsor:

NJDOT

Air Quality Code:

NR1 (Exempt)

Est. Total Project Cost:

(Million) \$18.049

FY 2020 - 2023 TIP Cost: (Million) \$12.800

	1 1 2020 2020 11	. 000. (Ψ	121000	
PHASE	SOURCE	2020	2021	2022	2023
CON	HWYINF		\$1.490		
CON	STBGP-FLEX		\$11.310		
			\$12.800		

Unconstrained			
Information Yea	r		

2024-2029

Transportation Improvement Program Fiscal Years 2020 - 2023

Routes 23 **Mileposts:** 27.00 - 31.20 **DBNUM:** 96039

Name: Route 23, Hardyston Township Improvements

This project provides safety, operational and drainage improvements within three sections of Route 23 in Hardyston Twp., Sussex County; Northern/Laceytown Road, East Shore Road, and Holland Mountain Road. Within the Northern/Laceytown Road and the East Shore Road sections, localized operational and safety enhancements will be implemented with; minor geometric improvements, drainage upgrades, pavement resurfacing, pavement striping and marking and other safety countermeasures. The Holland Mountain Road section will be extensively reconstructed to improve intersection operation and enhance safety. This work will consist of widening Route 23 and Holland Mountain Road to accommodate through traffic and all turning movements at the intersection. A two-way left turn lane will be constructed on Route 23, at the Holland Mountain intersection, extending approximately 2,500 feet (0.45 mile) north of the intersection. A portion of Snufftown Road will also be reconstructed to improve the intersection alignment with Route 23 and Holland Mountain Road. A new traffic signal at the Route 23/Holland Mountain Road/Snufftown Road intersection will also be constructed.



Counties:

Sussex

Municipalities:

Hardyston Twp

NJDOT CIS Category:

Safety Management

RCIS Category:

Safety

Sponsor:

NJDOT

Air Quality Code:

NR1 (Exempt)

Est. Total Project Cost:

(Million) \$18.049

FY 2020 - 2023 TIP Cost: (Million) \$12.800

PHASE	SOURCE	2020	2021	2022	2023
CON	NHPP		\$12.800		
			\$12.800	_	

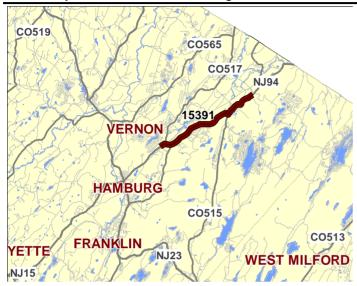
20	024	-202	9

Transportation Improvement Program Fiscal Years 2020 - 2023

Routes 94 Mileposts: 38.0-43.0 DBNUM: 15391

Name: Route 94, Pleasant Valley Drive to Maple Grange Road

This study will examine resurfacing/rehabilitation of the pavement.



Counties:

Sussex

Municipalities:

Vernon Twp

NJDOT CIS Category:

Road Assets

RCIS Category:

Road Preservation

Sponsor:

NJDOT

Air Quality Code:

S10 (Exempt)

Est. Total Project Cost:

(Million) \$11.000

FY 2020 - 2023 TIP Cost: (Million) \$11.000

PHASE	SOURCE	2020	2021	2022	2023
CON	STBGP-FLEX			\$11.000	
				\$11.000	

2024-2029			