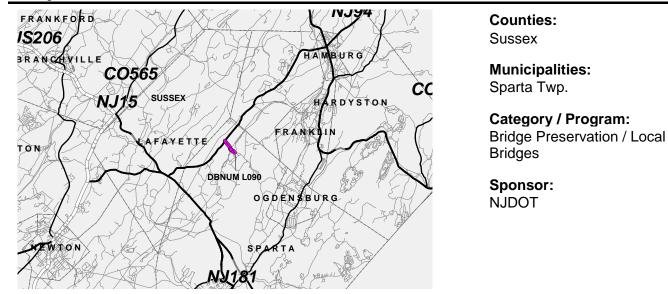
# **Transportation Improvement Program Fiscal Years 2002 - 2004**

Routes:	Section:	West Mountain Road <b>Mileposts:</b> Bridge (AKA Bridge	N/A	DBNUM: L090
		Q-25)		

West Mountain Road Bridge over New York, Susquehanna, and Western Railroad, replacement This project will provide for the replacement of a timber bridge over the New York, Susquehanna & Western Railroad on a new alignment.



	Total Cost FY 2002	-2004: (M	lillion) \$0.	400 l	Unconsti nformatio	
PHASE	SOURCE	2002	2003	2004	2005	2006
DES	BRIDGE-OFF	\$.300				
ROW	BRIDGE-OFF		\$.100			
CON	TBD				\$4.000	
		\$.300	\$.100			

# **Transportation Improvement Program Fiscal Years 2002 - 2004**

Routes: 15 Section: 4C Mileposts: 14.46 - 15.30 DBNUM: L080

Houses Corner Road, realignment of intersection with Route 15 and railroad grade separation

Houses Corner Road will be realigned and widened to two 12-foot lanes, with 8-foot shoulders. The roadway will intersect Route 15 approximately 350 feet north of the existing intersection and will be signalized. Route 15 will be widened to two 12-foot lanes with 12-foot shoulders, and a 14-foot left-turn lane. A railroad grade separation will be constructed where Route 15 crosses the NYS&W Railroad.

This is a multi-year funded project under the provisions of Section 13 of P. L. 1995, c.108.



Counties: Sussex

Municipalities: Sparta Twp.

Category / Program: Local Aid / Local Roadway Improvements

Sponsor: NJDOT

.

. .

Unconstrained Total Cost FY 2002 -2004: (Million) \$13.000 Information Years								
PHASE	SOURCE	2002	2003	2004	2005	2006		
CON	NHS	\$10.000	\$3.000					
-	-	\$10.000	\$3.000					

THIS PAGE HAS BEEN REPLACED BY REVISION 1 NJTPA

# **Transportation Improvement Program Fiscal Years 2002 - 2004**

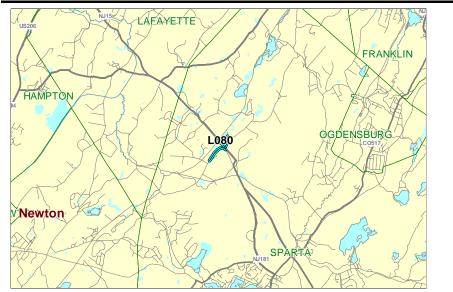
Routes: 15 Section: 4C

Mileposts: 14.46 - 15.30 DBNUM: L080

Houses Corner Road, realignment of intersection with Route 15 and railroad grade separation

Houses Corner Road will be realigned and widened to two 12-foot lanes, with 8-foot shoulders. The roadway will intersect Route 15 approximately 350 feet north of the existing intersection and will be signalized. Route 15 will be widened to two 12-foot lanes with 12-foot shoulders, and a 14-foot left-turn lane. A railroad grade separation will be constructed where Route 15 crosses the NYS&W Railroad.

This is a multi-year funded project under the provisions of Section 13 of P. L. 1995, c.108.



Counties: Sussex

Municipalities: Sparta Twp.

Category / Program: Local Aid / Local Roadway Improvements

Sponsor: NJDOT

-

. .

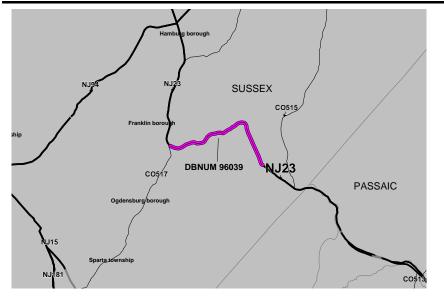
	Total Cost FY 2002		Unconstrained Information Years			
PHASE	SOURCE	2002	2003	2004	2005	2006
CON	NHS	\$1.000	\$10.300			
	-	\$1.000	\$10.300			

## **Transportation Improvement Program Fiscal Years 2002 - 2004**

Routes: 23 Section: Hardyston Twp. Mileposts: 26.80 - 31.80 DBNUM: 96039

#### Silver Grove Road to Holland Mountain Road, improvements

Improvements in the vicinity of milepost 30.9 will include the addition of shoulders as well as improving the horizontal alignment by straightening the reverse curves. In the vicinity of Lake Shore Road, improvements will include a two-way, left-turn lane and shoulder in each direction, with left-turn slots for turning movements to Silver Grove Road and Lake Shore Road. By the request of the Township the left-turn lane will be extended to East Shore Trail. In the vicinity of Holland Mountain Road, Snufftown Road will be realigned to form a four-way, signalized intersection with Route 23 and Holland Mountain Road. The alignment will be upgraded to provide shoulder and adequate vertical sight distance and a left-turn slot will be provided for access to Holland Mountain Road and Snufftown Road as well as a two-way, left-turn lane. The Pacock Brook culvert will also be replaced.



Counties: Sussex

Municipalities: Hardyston Twp. / Franklin Boro

# Category / Program:

Roadway Preservation / Hwy Rehab and Recon

Sponsor: NJDOT

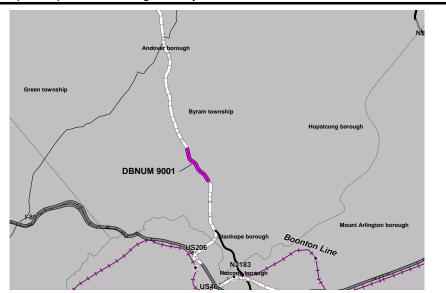
	Unconstrained Total Cost FY 2002 -2004: (Million) \$3.800 Information Years								
PHASE	SOURCE	2002	2003	2004	2005	2006			
DES	STP-NJ	\$.800							
ROW	STP-NJ		\$3.000						
CON	TBD				\$10.000				
	-	\$.800	\$3.000						

# **Transportation Improvement Program Fiscal Years 2002 - 2004**

Routes: 206 Section: Cat Swamp Mountain Mileposts: 99.50 - DBNUM: 9001 100.50

#### Cat Swamp Mountain, operational and safety improvements

This project will include the extension of the northbound climbing lane, the addition of outside shoulders on northbound and southbound Route 206, as well as a widened, painted median with cross-hatched pavement markings and rumble strips to replace the existing double yellow center lines.



Counties: Sussex

Municipalities: Byram Twp.

**Category / Program:** Roadway Preservation / Hwy Rehab and Recon

Sponsor: NJDOT

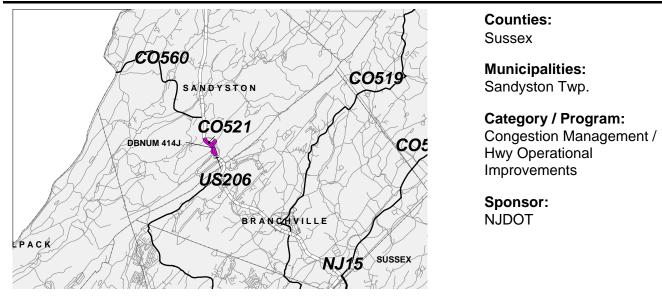
	Total Cost FY 2002	-2004: (M	illion) \$1.	450 l	Unconstr nformatio	
PHASE	SOURCE	2002	2003	2004	2005	2006
DES	STP-NJ	\$.900				
ROW	STP-NJ		\$.550			
CON	TBD				\$3.700	
		\$.900	\$.550			

# **Transportation Improvement Program Fiscal Years 2002 - 2004**

Routes: 206	Section:	Stokes State Park	Mileposts:	120.40 -	DBNUM: 414J
				121.10	

Kittatiny Brook to south of Struble Road, intersection improvements at entrance to Stokes State Park

The roadway is currently two travel lanes. This project will provide for a southbound left-turn lane at the entrance to Stokes State Park. In addition, the southbound truck climbing lane will be extended. Identified drainage issues will be addressed at this location.



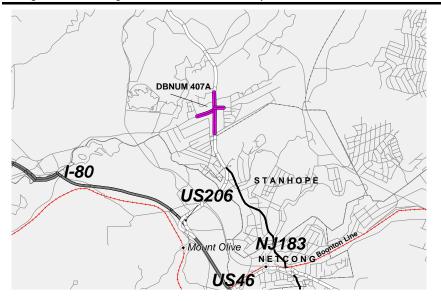
	Total Cost FY 2002	-2004: (N	Unconstraine (Million) \$1.550 Information Ye					
PHASE	SOURCE	2002	2003	2004	2005	2006		
CON	STP		\$1.550					
	-		\$1.550		<u>=</u>			

## **Transportation Improvement Program Fiscal Years 2002 - 2004**

Routes: 206 / CR 604 Section: Waterloo/Brookwood Mileposts: 98.38 - 99.70 DBNUM: 407A Roads

#### Acorn Street to vicinity of Waterloo Inn, operational improvements

This project will provide for operational improvements including widening northbound and southbound approaches of Route 206 to two through lanes and an exclusive left-turn lane; realigning Waterloo Road with Brookwood Road. Both Waterloo Road and Brookwood Road will be widened and will consist of a right-turn lane and a shared left-turn and through lane. Drainage deficiencies in the vicinity of Lake Lackawanna Road will also be addressed.



Counties: Sussex

Municipalities: Byram Twp.

**Category / Program:** Roadway Preservation / Hwy Rehab and Recon

Sponsor: NJDOT

. .

				l l	Jnconstra	ined
Total Cost FY 2002	-2004:	(Milli	on) \$6.4	00 In	formation	Years
SOURCE	200	2	2003	2004	2005	2006

PHASE	SOURCE	2002	2003	2004	2005	2006
UTI	MIN GAR		\$1.650			
CON	MIN GAR			\$4.750		
	-		\$1.650	\$4.750		