


# RAIL FREIGHT CAPACITY AND NEEDS ASSESSMENT TO THE YEAR 2040 Final Report | March 2013

Prepared by HDR Engineering, Inc. in association with Cheng Solutions, LLC.,

Egan Consulting Group and Northeast Logistics Systems



## Disclaimer

The preparation of this report has been financed in part by the U.S. Department of Transportation, North Jersey Transportation Planning Authority, Inc., Federal Transit Administration and the Federal Highway Administration. This document is disseminated under the sponsorship of the U.S. Department of Transportation in the interest of information exchange. The United States Government assumes no liability for its contents or its use thereof.

#### Defining the Vision. Shaping the Future.

One Newark Center, 17th floor, Newark, NJ 07102 (973) 639-8400 • fax (973) 639-1953 • www.njtpa.org



Matthew Holt, Chairman Mary K. Murphy, Executive Director

The North Jersey Planning Authority wishes to thank the Technical Advisory Committee and the Advisory Group for their time, effort and expertise in supporting the formulation of the NJTPA Rail Freight Capacity and Needs Assessment to Year 2040 Study

Brian Appezzato
David Dieck
Donna Orbach
Liza Betz
Jerry Rohsler
Laura Shabe

Miki Krakauer Bob Bailey Rick Crawford Kamal Saleh

Steve Brown

George Ververides Walter Lane William Goetz Tom Washbon Michael Fesen Douglas Greenfeld Tom Drabic

Sue Dziamara Rich Wisneski Michael Gelin Brian Appezzato David Antonio

NJTPA

Zenobia Fields Dave Dawson Jeffrey Vernick Gabrielle Fausel Warren County
New Jersey Transit
Bergen County
Union County
Morris County

Port Authority of New York and New

Jersey NJ DOT

New Jersey Shortlines

NS Corp. Union County

Port Authority of New York and New

Jersey

Middlesex County Somerset County

CSX, Inc. NS Corp. NS Corp.

City of Jersey City Sussex County Hunterdon County New Jersey Transit City of Newark Warren County Essex County

Ted Matthews Jakub Rowinski Amy Magnuson





# TABLE OF CONTENTS

Tal	ole of C	ontents	2
Tal	ole of F	igures	5
Tal	ole of T	ables	7
SE	CTION	1. Introduction and Overview	8
SE	CTION	2. Current Rail System Conditions	10
2	2.1	Methodology for Assessing Current Rail System Conditions	10
	2.1.1	Data Validation	10
	2.1.2	Site Visits and Interviews	11
2	2.2	Study Area Definition	11
2	2.3	Norfolk Southern (NS) Lehigh Line	12
	2.3.1	Physical Characteristics – NS Lehigh Line	13
	2.3.2	Operational Characteristics – NS Lehigh Line	15
2	2.4	CSX Trenton Line	15
	2.4.1	Physical Characteristics – CSX Trenton Line	16
	2.4.2	Operational Characteristics – CSX Trenton Line	17
2	2.5	Conrail (CR) Lehigh Line	17
	2.5.1	Physical Characteristics - Conrail (CR) Lehigh Line	18
	2.5.2	Operational Characteristics – CR Lehigh Line	19
2	2.6	Conrail P&H Branch	20
	2.6.1	Physical Characteristics – Conrail P&H Line	21
	2.6.2	Operational Characteristics - Conrail P&H Line	22
2	2.7	Conrail National Docks Secondary	22
	2.7.1	Physical Characteristics - Conrail (CR) National Docks Secondary	23
	2.7.2	Operational Characteristics – Conrail National Docks Secondary	24
2	2.8	Conrail Northern Branch	24
	2.8.1	Physical Characteristics – Conrail (CR) Northern Branch	25
	2.8.2	Operational Characteristics - CR Northern Branch	26
2	2.9	CSX River Line	26
	2.9.1	Physical Characteristics – CSX River Line	27
	2.9.2	Operational Characteristics – CSX River Line	28
SE	CTION	3. Freight Demand	30
3	3.1	Methodology for Developing Freight Demand Forecasts and the Mode Share Model	30
	3.1.1	Feasibility of Mode Shift	31
	3.1.2	Freight Data	32
	3.1.3	Generalized Transportation Costs	33
	3.1.4	Rail Freight Demand Modeling	34





3.2	Summary of Total Freight Traffic for the NJTPA Region	35
3.3	Summary of Total Freight Forecasts to 2040 for the NJTPA Region	37
3.4	Rail Freight Demand Forecasts to 2040	38
3.4.1	Domestic Carload	41
3.4.2	International Intermodal	43
3.4.3	Rail Intermodal	44
3.5	Anticipated Impacts of Major Economic Trends	46
3.5.1	Review of Port Authority of New York / New Jersey Forecasts	47
3.5.2	Rail Freight Forecasts Including Major Economic Trends	47
SECTION	4. Summary of Public Outreach	50
4.1	Technical Advisory Committee	50
4.2	Survey Outreach	51
4.3	Listening Session Outreach.	53
4.4	Public Information Session	55
SECTION	5. Key Corridor Evaluation	57
5.1	Primary Corridors	57
5.2	Freight Railroads Operating on Primary Corridors in the NJTPA Region	59
5.3	Analytical Methodology, Rail Corridor Capacity Analysis	59
5.3.1	Capacity Estimation Based on Association of American Railroads (AAR) Study	60
5.3.2	Throughput Analysis	61
5.4	Summary of Approach to Identifying Rail Corridor Constraints	62
5.4.1	Step One – Meetings and Interviews	62
5.4.2	Step Two - Working Session with Technical Advisory Committee	63
5.4.3	Step Three – Data Analysis	63
5.4.4	Step Four - Assessment of New Rail Corridors and Enhancements to Existing Rail Corridors	63
5.5	Data Analysis by Rail Line	63
5.5.1	CSX Trenton Line	64
5.5.2	Lehigh Line	68
5.5.3	Passaic and Harsimus (P&H) Branch	74
5.5.4	National Docks Secondary	77
5.5.5	Conrail Northern Branch	80
5.5.6	CSX River Line	82
5.6	Identified Current Constraints	83
5.7	Freight Rail Traffic Growth and Future Constraints	88
5.7.1	Land Bridge and Panama Canal	
5.7.2	Projected Constraints by Line Segment	
5.8	Congestion and Capacity Issues at Rail Yards	
5.8.1	Greenville Yard	97



## The Rail Freight Capacity and Needs Assessment to Year 2040

5.8.2	Kearny Yard	98
5.8.3	Oak Island Yard Complex	98
5.8.4	Croxton Yard	99
5.9 Gr	ade Crossing Issues	99
5.9.1	Evaluation Approach	99
5.9.2	CSX Trenton Line	101
5.9.3	Lehigh Line	101
5.9.4	Conrail Northern Branch	103
5.9.5	CSX River Line	105
5.10 Co	nstraints off the Key Corridor Lines	107
5.10.1	Washington Secondary and Philipsburg	108
5.10.2	Chemical Coast	113
5.10.3	Northeast Corridor (NEC)	114
5.11 Ot	ner Issues of Importance in Evaluating Corridor Constraint	114
5.11.1	Weight on Rail	114
5.11.2	Vertical Clearances	116
5.11.3	Physical Constraints	116
5.11.4	Positive Train Control (PTC)	116
5.11.5	Joint Use Issues - Amtrak and New Jersey Transit	117
5.12 Ne	w Rail or Upgraded Corridor Possibility and Needs Analysis	
5.12.1	Methodology and Approach	117
5.12.2	Primary Freight Rail Corridors in the NJTPA Region	119
5.12.3	Other Existing Freight Rail Corridors	121
5.12.4	Existing Local Routes that Might be Upgraded	122
5.12.5	Constructing Entirely New Freight Rail Corridors	122
5.12.6	Order of Magnitude Cost Estimates and Investment Impact on Capacity	130
5.12.7	Install Second Track on Single Track Sections of CSX Trenton Line	
5.12.8	Expand Rail Head Room for Local Switching at Manville Yard	131
5.12.9	Install a Third Track on the Conrail Lehigh Line between Aldene and NK	131
5.12.10	Improve Interlockings on Conrail Lehigh Line between Aldene and Newark	132
5.12.11	Install Second Track on Single Track Sections at Marion Junction	132
5.12.12	Install Second Track on Single Track Sections of CSX River Line	132
5.12.13	Make Improvement to Grade Crossings on Corridor Lines	133
5.12.14	Other Improvements	134





# TABLE OF FIGURES

Figure 1: Study Corridor Lines within NJTPA Region	
Figure 2: NS Lehigh Line within the NJTPA Region	13
Figure 3: CSX Trenton Line within the NJTPA Region	
Figure 4: CR Lehigh Line within the NJTPA Region	
Figure 5: Conrail P&H Line within the NJTPA Region	
Figure 6: CR National Docks Secondary within the NJTPA Region	23
Figure 7: CR Northern Branch within the NJTPA Region	
Figure 8: CSX River Line within the NJTPA Region	
Figure 9: Mode Competition for Different Freight Shipping Distances	
Figure 10: 2007 Share of Tonnage of by Freight Flow	
Figure 11: Compound Annual Growth Rate of Tonnage by Freight Flow for the NJTPA Region	
Figure 12: Rail Tonnage by Type of Rail Freight 2007-10 for the NJTPA Region	
Figure 13: Rail Tonnage Shares by Type of Rail Freight in 2040 for the NJTPA Region	
Figure 14: Domestic Rail Carload Share of the NJTPA Freight	42
Figure 15: International Rail Carload Share	44
Figure 16: Rail Intermodal Share of Total Rail Intermodal and Truck Share	
Figure 17: Primary Corridor Lines in the NJTPA Region	
Figure 18: Key Corridors in the NJTPA Region's Rail Network	
Figure 19: Trenton Line and Manville Yard	
Figure 20: Speed Limit Profile by Mile Post, Trenton Line	
Figure 21: Number of Tracks by Mile Post, Trenton Line	
Figure 22: Speed Limit Profile by Mile Post, Lehigh Line	
Figure 23: Number of Tracks by Mile Post, Lehigh Line	
Figure 24: Lehigh Line and Manville Yard	
Figure 25: Bound Brook and Port Reading Secondary	
Figure 26: Aldene	
Figure 27: Newark	
Figure 28: P&H near Northern Branch	
Figure 29: Number of Tracks by Mile Post – P&H Branch	
Figure 30: Speed Limit Profile by Mile Post, P&H Branch	
Figure 31: Number of Tracks by Mile Post, National Docks	
Figure 32: Speed Limit Profile by Mile Post, National Docks	
Figure 33: Greenville Yard Access	
Figure 34: Conrail Northern Branch and Marion Junction	
Figure 35: Speed Limit Profile by Mile Post, Northern Branch	
Figure 36: Number of Tracks by Mile Post, Northern Branch	
Figure 37: Speed Limit Profile by Mile Post, River Line	
Figure 38: Number of Tracks by Mile Post, River Line	
Figure 39: Rail Line Segments and Key Constraint Areas, 2012	
Figure 40: Marion Junction Area	
Figure 41: Marion Junction	
Figure 42: Volume of Rail Traffic on the Key Corridor Lines in the NJTPA Region – 2012	
Figure 43: Estimated Volume of Rail Traffic on the Key Corridor Lines in the NJTPA Region – 2020	
Figure 44: Estimated Freight Volume of Rail Traffic on the Key Corridor Lines in the NJTPA Region – 2030	
Figure 45: Estimated Freight Rail Traffic in the NJTPA Region – 2040	
Figure 46: CR Lehigh Line	
Figure 47: Port of New York and New Jersey Area Rail Facilities	
Figure 48: Roadway Network in Area of St. Paul's Ave	
Figure 49: Phillipsburg Bridge Concepts	112
Figure 50: Phillipsburg Bridge Area Property Owners	
Figure 51: Weight on Rail in New Jersey	
Figure 52: Alternate Routes in the NJTPA Region	1J9



## The Rail Freight Capacity and Needs Assessment to Year 2040



Figure 53: 1-78 Corridor Elevation Profile	125
Figure 54: Wildlife Overpass through Watchung Reservation near Mile Marker 46	
Figure 55: Overpasses Spanning the Delaware River in Western NJ	
Figure 56: Impacts to Wetlands along I-78 in the NJTPA Region	





# TABLE OF TABLES

Table 1: Grade Crossings on NS Lehigh Line	14
Table 1: Grade Crossings on NS Lehigh Line	17
Table 3: Grade Crossings on the CR Lehigh Line	
Table 4: Grade Crossings on CSX River Line	27
Table 5: Aggregation of Commodities	33
Table 6: Total Freight Outbound from the NJTPA Region (All Modes)	35
Table 7: Total Freight Destined for the NJTPA Region (All Modes)	35
Table 8: Total Through Freight for the NJTPA Region (All Modes)	36
Table 9: The NJTPA Region Freight Forecasts (thousands of tons)	
Table 10: Rail Tonnage Forecasts for the NJTPA Region (in thousands)	41
Table 11: Total Domestic Rail Carload Tonnage for the NJTPA Region (in Thousands, all modes)	41
Table 12: International Rail Carload Tonnage for the NJTPA Region (in thousands)	43
Table 13: Rail Intermodal Freight Tonnage for the NJTPA Region (thousands)	45
Table 14: Port Authority of New York / New Jersey TEU Forecast (in Millions)	47
Table 15: Rail Freight Forecasts Incorporating Major Economic Trends (thousands of tons)	48
Table 16: Estimated Number of Trains per Day	49
Table 17: Forecast of Number of Trains per Day through 2040	49
Table 18: Summary of Survey Responses	52
Table 19: Listening Session Summary	
Table 20: Freight Volume to Capacity Ratios	61
Table 21: Capacity Estimation Results, Both Approaches	62
Table 22: Engineering Challenges along I-78	124
Table 23: +/- 50 Percent Order Of Magnitude Cost Estimate	129
Table 24 Order of Magnitude Estimate Breakdown by Category	129
Table 25: Moveable Bridges in North Jersey	134





#### SECTION 1. INTRODUCTION AND OVERVIEW

Freight issues are extremely important in the North Jersey Transportation Planning Authority (NJTPA) planning Region, which includes thirteen counties in Northern New Jersey and the major cities of Newark and Jersey City. The Region hosts: the Port of New York and New Jersey, one of the nation's top three ports on the basis of tonnage and containers; heavily-used local, regional, and interstate truck corridors and crossings; significant national and international air cargo facilities; heavy concentrations of intermodal and non-intermodal rail activity and hundreds of millions of square feet of warehouse/distribution space. In addition it is home to the northern most and 2<sup>rd</sup> largest refinery on the East Coast and the major terminus for two major product pipelines from the U.S. Gulf. These freight networks and facilities are essential to the economic and transportation well-being of 6.6 million residents in the NJTPA Region and 20 million in the NY/NJ metropolitan statistical area. Understanding the effects and importance of rail freight is therefore critical – not only to ensure the accuracy of the regional transportation planning process, but also to effectively communicate the importance of freight movement to the Region's freight stakeholders, businesses, communities, residents, and funding decision-makers.

The Rail Freight Capacity and Needs Assessment to Year 2040 assesses the capacity of the rail network in the NJTPA Region to handle projected increases in freight rail traffic. A key purpose is to establish a baseline of physical characteristics for the rail network and assess operations over the network. Current and future demand is also provided to shed light on how the Region's dedicated freight and shared freight/passenger rail network can accommodate the projected growth. Finally, issues affecting capacity and potential mitigating strategies are also provided. The HDR Team, consisting of HDR Engineering, Egan Consulting Group, Cheng Solutions, and Northeast Logistics Systems (NELS) completed the following tasks as part of the rail freight capacity and needs assessment conducted for the NJTPA:

- Inventory of current rail system conditions
- Rail demand forecasts
- Identification of corridor constraints
- Public outreach
- New rail corridor possibility and needs analysis

The Study focuses primarily on the key corridor lines, as defined in the initial Study Request for Proposal. The primary corridor lines in the NJTPA Region are as follows:

- Norfolk Southern Lehigh Line
- CSX Trenton Line
- Conrail Lehigh Line
- Conrail Passaic & Harsimus Branch
- Conrail National Docks Branch
- Conrail Northern Branch





#### • CSX River Line

The freight mainlines along with connecting trackage owned or operated by the major Class I railroads or regional shortline railroads was examined as an integrated network under both current conditions and future operating scenarios at ten year intervals. This effort determined the current train traffic (and class of commodity) for each major line in the Region and determined when each major line segment will reach capacity, or exceed it, based on current infrastructure. This is essential in a congested freight area that currently averages 150 freight trains per day with a projected unconstrained growth of 90 percent by 2040.

Major contributions of the study includes an inventory of current rail system conditions, development of rail demand forecasts for both freight and passenger rail for the corridor lines in the NJTPA Region, identification of potential constraints in and an assessment of, the feasibility of new freight/passenger rail corridors.

Developed during the study was a major validation of an existing rail geodatabase containing rail line geometries and associated attribute tables. The database validation was performed using Microsoft Access as the main platform; for each line relevant to the study, multiple tables of attributes were cross-referenced against railroad sources such as time tables and track charts. In many instances, tables were found to contain incorrect or missing data, resulting in many hours dedicated to completing data for priority lines, including site visits and interviews.

The validated database was shared with NJDOT and New Jersey Transit. It will also be shared as a tool for future regional and inter-regional studies.

The NJTPA wishes to thank its subregional members, New Jersey Transit, Amtrak, the New Jersey Short Line Association and the Class One Railroads in the NJTPA Region for their support in completing this undertaking.





#### SECTION 2. CURRENT RAIL SYSTEM CONDITIONS

As per the scope of this Study, the current rail system conditions assessment is a focused analysis of capacity constraints on key line segments. The HDR Team researched available data and relied on information from databases and libraries, which included railroad track charts, employee timetables, and maps of the Region. The HDR Team also interviewed key railroad officials to determine the railroad perspective on the existing rail system, and sought input from other key stakeholders to identify system elements. The HDR Team conducted field visits as needed to confirm current conditions.

## 2.1 Methodology for Assessing Current Rail System Conditions

The following details the approach used by the HDR Team to assess the current rail system conditions within the NJTPA Region.

#### 2.1.1 Data Validation

The NJTPA provided the HDR GIS team with a rail geodatabase containing information regarding rail line attributes. The database validation was performed using Microsoft Access as the main platform; for each line relevant to the study, multiple tables of attributes were cross-referenced against railroad sources such as timetables and track charts. In many instances, tables were found to contain incorrect or missing data, resulting in a significant effort dedicated to completing data for the corridor lines. The tables with the most missing data were over/underpasses. After the main validation was complete, metadata were created for the database to follow the NJTPA's data quality standards. The following indicates which tables have been validated and updated:

- Bridges (overpasses)
- Grade Crossings
- Height Limits
- Number of Tracks
- Speed Limits
- Underpasses
- Weight Limits
- Vertical Clearances
- Features relating to train control (Interlockings, Control Points, etc.)
- Rail Yards (location only)

Appendix D to this report contains tables that include the attributes for each of these parameters and summarizes the updated/validated information in tabular format. The HDR Team has provided the updated GIS database to the NJTPA, and this has been distributed to NJDOT and other stakeholders.





#### 2.1.2 Site Visits and Interviews

In addition to data collection and validation, the HDR Team conducted interviews with numerous railroads and stakeholders in the Region, including representatives from the following entities:

- CSX Transportation (CSXT)
- Norfolk Southern (NS) Corporation
- Conrail (CR)
- New Jersey Transit
- Amtrak
- Port Authority of New York and New Jersey
- New Jersey Department of Transportation
- New York Susquehanna and Western Railroad
- Several short line railroads in the NJTPA Region

For each of these interviews, the HDR Team provided an overview of the Study to provide a context for what the information requested and how the information would be used. The questions Study Overview are provided in Appendix A.

## 2.2 Study Area Definition

This Study focuses primarily on the corridor lines, as defined in the initial Study Request for Proposal. The primary corridor lines in the NJTPA Region are as follows:

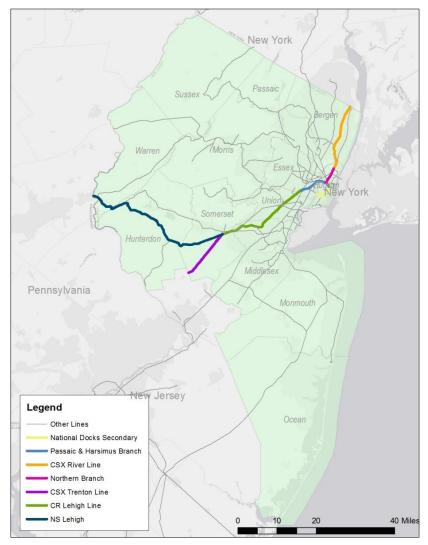
- Norfolk Southern Lehigh Line
- CSX Trenton Line
- Conrail Lehigh Line
- Conrail Passaic & Harsimus Line
- Conrail National Docks Branch
- Conrail Northern Branch
- CSX River Line

The segments of these corridor lines as they exist within the NJTPA Region are shown on Figure 1. Three of the key corridor lines, the NS Lehigh Line, the CSX Trenton Line and the CSX River Line extend significantly beyond the NJTPA Region. This study did not focus on capacity constraints on lines beyond the NJTPA Region. Rather, the focus was on identifying capacity constraints within the Region at current traffic levels and at projected traffic levels between now and 2040.





Figure 1: Study Corridor Lines within NJTPA Region



Based on the information contained in the HDR Team's existing databases/libraries, as well as the information gathered during the interviews, an assessment of the infrastructure for each of the corridor lines has been developed and is summarized in the following sections. It is worth noting that in order to accommodate a mix of railroad and lay audience, the information is provided using compass directions and not using railroad directions.

#### 2.3 Norfolk Southern (NS) Lehigh Line

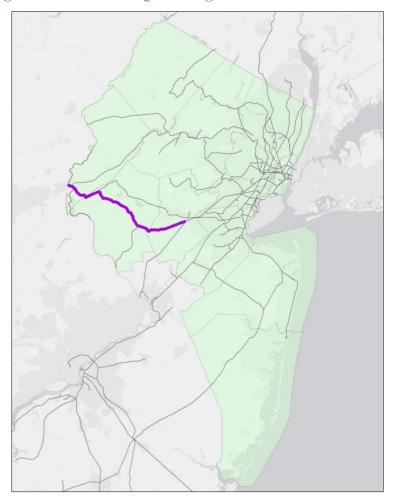
The NS Lehigh Line is owned and operated by Norfolk Southern. While the line extends from Allentown, PA, east, in the NJTPA Region, the line runs from Phillipsburg, New Jersey, on the Delaware River to Manville, New Jersey, and connects with the CSX Trenton Line and the Conrail Lehigh Line at CP Port Reading Junction. The portion of the NS Lehigh Line located in the NJTPA Region is approximately 40.2 miles long and runs from MP 35.8 to MP 76. The NS Lehigh Line provides the principal point of access for NS' 20,000 mile rail system to the northern





New Jersey/New York City market and provides access from points south and west. The figure below shows the NS Lehigh Line highlighted within the NJTPA Region. All descriptions of this line below are geographic direction west to east.

Figure 2: NS Lehigh Line within the NJTPA Region



## 2.3.1 Physical Characteristics – NS Lehigh Line

The NS Lehigh Line is primarily single-tracked<sup>1</sup>; there are three segments of double track or passing sidings on this line within the NJTPA Region. These are located at mileposts (all mileposts on the NS Lehigh Line are designated with the alpha primitive LE) LE 67.1 to LE 64.5 (west of Musconetcong Tunnel), LE 64.0 (east of Musconetcong Tunnel) to LE 62.3, and between LE 53.6 to LE 51.0 at Flemington. Double-track operation is also accomplished by utilizing the Royce Running Track between LE 38.2 and CP Port Reading Junction near Manville Yard.

<sup>&</sup>lt;sup>1</sup> Detailed information regarding the location of the number of tracks on all corridor Lines is provided in Appendix C.





The NS Lehigh Line has 18 grade crossings within the NJTPA Region. These grade crossings are shown in the appendix and are as follows:

Table 1: Grade Crossings on NS Lehigh Line

	Grade Crossing	Town	
1	Still Valley Road	Pohatcong Township	
2	1 Private Road	Bloomsbury Borough	
3	Perryville Road	Union Township	
4	Landsdown Road	Franklin Township	
5	Hampden Road	Clinton Township	
6	2 Private Road	Clinton Township	
7	Kiceniuk Road	Clinton Township	
8	Stanton Station Road	Readington Township	
9	3 Private Road	Readington Township	
10	Rockafellows Mill Road	Readington Township	
11	Main Street	Readington Township	
12	Lehigh Road	Branchburg Township	
13	Stala Farm Road <sup>2</sup>	Branchburg Township	
14	Beekman Lane	Hillsborough Township	
15	Auten Road	Hillsborough Township	
16	Valley Road	Hillsborough Township	
17	Roycefield Road	Hillsborough Township	
18	13 <sup>th</sup> Street	Manville Borough	

The entire NS Lehigh Line has a vertical clearance limit of 20'3" and is cleared for 286,000 lbs weight on rail.

There is only one yard, the Manville Yard located in Manville, NJ.

Manville Yard is owned and operated by CSX and is located at the junction of the CSX
Trenton Line, NS Lehigh Line and Conrail Lehigh Line. Manville Yard is a local serving
yard. General merchandise and a significant amount of waste traffic is shipped and
received at this yard. While this is a CSX facility, both Conrail and NS have a presence
in this yard.

<sup>&</sup>lt;sup>2</sup> Stala Farm Road is a private crossing that allows a farmer to cross the tracks to access other fields. The farm was preserved by Somerset County through its Farmland Preservation Program.





#### 2.3.2 Operational Characteristics – NS Lehigh Line

The NS Lehigh Line operates up to 24 trains on this line on a daily (Monday through Friday) basis.<sup>34</sup> These trains include the following<sup>5</sup>:

- 2 auto trains
- 15 intermodal trains
- 2 municipal solid waste trains
- 3 merchandise trains
- 2 ethanol trains

The NS Lehigh Line speed limits vary between 40 and 50 miles per hour, as shown on the map in Appendix C, but most of the line can accommodate speeds of 50 mph.

#### 2.4 CSX Trenton Line

The CSX Trenton Line is owned and operated by CSX Transportation. The line connects to the NS Lehigh Line and the Conrail Lehigh Line at Control Point (CP) Port Reading Junction near Manville Yard and with the SEPTA West Trenton Line at Ewing, New Jersey. The portion of the CSX Trenton Line located in the NJTPA Region is approximately 26.6 miles long and runs from MP 31.2 to MP 57.3 (at CP Port Reading Junction). The Trenton Line provides CSX access to the NJTPA Region via Philadelphia for movements to and from the south and west. SEPTA controls between CP Wing and CP Wood on the Trenton Line. The figure below shows the CSX Trenton Line highlighted within the NJTPA Region. Note that while the CSX Trenton Line extends outside of the NJTPA Region, the information provided in this Study pertains only to the portion of the Trenton Line that is within the boundaries of the NJTPA Region. All descriptions of this line below are covered in geographic direction south to north.

<sup>&</sup>lt;sup>3</sup> All train counts in this Study are counted in one direction, e.g., one round trip is counted as two trips.

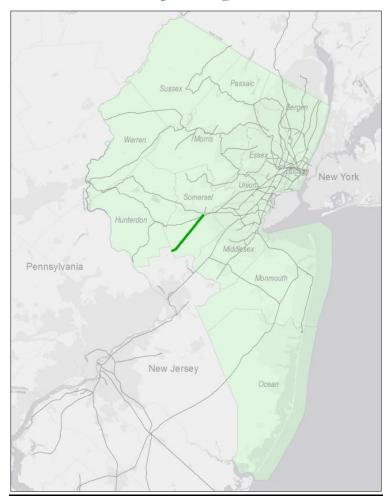
<sup>&</sup>lt;sup>4</sup> On an approximately 5-day per week schedule.

<sup>&</sup>lt;sup>5</sup> The estimated train numbers per day include road trains only, and do not include local or yard trains.





Figure 3: CSX Trenton Line within the NJTPA Region



## 2.4.1 Physical Characteristics – CSX Trenton Line

The CSX Trenton Line is primarily a single-tracked<sup>6</sup> route leading into the core of the NJTPA freight rail network, as shown in Appendix C. There is one passing siding located on this line under SEPTA control, from MP 31.2 to MP 35.7. There is a storage track under CSX control between mileposts QA 45.8 (Skillman) and QA 48.4 (Harlengen). The CSX Trenton Line has seven grade crossings within the NJTPA Region. These grade crossings are shown in the appendix and are as follows:

<sup>&</sup>lt;sup>6</sup> Detailed information regarding the location of the number of tracks on all corridor Lines is provided in Appendix C.





Table 2: Grade Crossings on CSX Trenton Line

	Grade Crossing	Town
1	1 Private Road	Hopewell Borough
2	Louellen Ave	Hopewell Township
3	Province Line Road	Montgomery Township
4	Spring Hill Road	Montgomery Township
5	Hollow Road	Montgomery Township
6	Route 601	Montgomery Township
7	Sunnymeade Road	Hillsborough Township

Appendix *C* shows the height clearance limits on the *CSX* Trenton Line; the entire line has a vertical clearance limit of 20'2". A map is also included in Appendix *C* that shows the weight limits. Note that the entire Trenton Line is cleared for 286,000 lbs weight on rail.

The only yard along the CSX Trenton Line is the Manville Yard.

• Manville Yard is owned and operated by CSX. General merchandise, including a significant amount of waste traffic, is shipped and received at this yard. This yard also lies along the Lehigh Line. CSX, Conrail and NS all utilize this CSX controlled yard.

#### 2.4.2 Operational Characteristics – CSX Trenton Line

The CSX Trenton Line is a freight-only line, with no passenger or commuter traffic currently on the line or within any shared right-of-way., except for SEPTA traffic around Trenton. CSX operates up to approximately 20 trains on the Trenton Line on a daily, Monday through Friday, basis. These trains include the following:

- 4 intermodal trains
- 8 merchandise trains
- 4 municipal solid waste trains
- 2 ethanol trains
- 2 orange juice trains

The CSX Trenton Line speed limits vary between 50 and 60 miles per hour, as shown in Appendix C.

## 2.5 Conrail (CR) Lehigh Line

The CR Lehigh Line is owned and operated by Conrail Shared Assets Operations. The Conrail Lehigh Line is entirely located within the NJTPA Region, and is approximately 26.5 miles long and runs from MP 36.32 at Manville, New Jersey, to MP 9 at CP Pike, in Newark, New Jersey. Figure 4 shows the Conrail Lehigh Line highlighted within the NJTPA Region. The Lehigh Line provides connection to the Chemical Coast Secondary, the National Docks Branch, the P&H





Line, the Raritan Valley Line and the Northeast Corridor. All descriptions of this line below are geographic direction west to east.

Figure 4: CR Lehigh Line within the NJTPA Region



## 2.5.1 Physical Characteristics – Conrail (CR) Lehigh Line

The CR Lehigh Line is double-tracked for the entire route<sup>7</sup>. The CR Lehigh Line has 14 grade crossings within the NJTPA Region. These grade crossings are shown on Appendix C and are as follows:

<sup>&</sup>lt;sup>7</sup> Detailed information regarding the location of the number of tracks on all corridor Lines is provided in Appendix C.





Table 3: Grade Crossings on the CR Lehigh Line

	Grade Crossing	Town
1	1 Private road	Bridgewater Township
2	2 Private road	Bridgewater Township
3	Cedar Ave	Middlesex Borough
4	South Ave	Middlesex Borough
5	Prospect Ave	Piscataway Township
6	New Market Road	Piscataway Township
7	New Brunswick Ave	Piscataway Township
8	Clinton Street	South Plainfield Borough
9	Front Street	South Plainfield Borough
10	Tingley Road	Edison Township
11	Inman Ave	Edison Township
12	2 Private Road	Clark Township
13	3 Private Road	Westfield
14	Rahway Ave	Westfield

Appendix C shows the height clearance limits on the CR Lehigh Line; the entire line has a vertical clearance limit of 20'2". Appendix C also shows the weight limits; note that the entire CR Lehigh Line is authorized for 286,000 lbs weight on rail.

There are two major yard facilities along the CR Lehigh Line, Manville Yard located on the western end of the line and Oak Island at the eastern end of the line.

- Manville Yard is owned and operated by CSX. General merchandise, including a significant amount of waste traffic, is shipped and received at this yard. This yard is along the Lehigh Line and also lies along the Trenton Line.
- Oak Island Yard is the major freight yard serving the North Jersey Region. It is operated by Conrail as part of the Conrail Shared Assets Operations. It is located north of Port Newark-Elizabeth Marine Terminal and north and east of Newark International Airport. This yard includes a classification yard, engine house, auto unloading terminal, and maintenance facilities. It has ten receiving tracks, 30 classification tracks and nine departure tracks.

## 2.5.2 Operational Characteristics – CR Lehigh Line

The CR Lehigh Line shares its tracks with New Jersey Transit from the junction with NJ Transit's Raritan Valley Line at CP Aldene in Cranford, New Jersey, to the junction with the Northeast Corridor in Newark, New Jersey, at CP Newark (approximately 6 miles). NJ Transit operates approximately 60 trains per day over this stretch of railroad.





Up to 44 combined NS and CSX freight trains are operated on the CR Lehigh Line on a daily, Monday through Friday, basis<sup>8</sup>. These trains include the following:

- 2 automobile trains
- 19 intermodal trains
- 11 merchandise trains
- 4 ethanol trains
- 6 MSW trains
- 2 orange juice trains

Speed limits on the CR Lehigh Line are variable, as shown in Appendix C. Most of the line is suitable for 50 mph operation. East of CP Aldene, however, the speed limit is 60 mph until you approach CP NK. At that point, speeds drop to 30 mph.

#### 2.6 Conrail P&H Branch

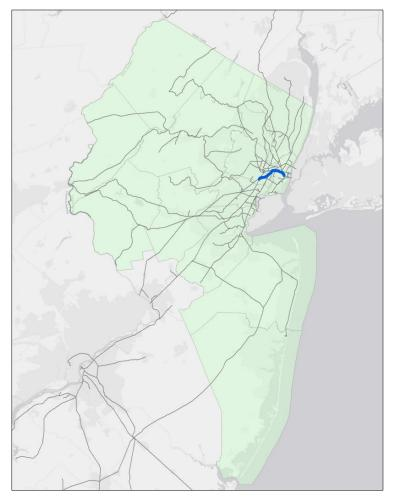
The Conrail Passaic & Harsimus (P&H) Line is owned and operated by Conrail Shared Assets Operations. The Conrail P&H Line is located entirely within the NJTPA Region and runs west to east from MP 7.7 at Waverly Yard on the Northeast Corridor Line in Newark, New Jersey, to CP Waldo at MP 0.0 in Jersey City, New Jersey. The P&H Line connects with the Lehigh Line at CP Stock and the Conrail Northern Branch at CP Hack. The figure below shows the Conrail P&H Line highlighted within the NJTPA Region.

<sup>&</sup>lt;sup>8</sup> Note that this refers to trains that are operating between Bound Brook and Port Reading Junction. Some of these trains may divert from the CR Lehigh Line via the Port Reading Secondary.





Figure 5: Conrail P&H Line within the NJTPA Region



#### 2.6.1 Physical Characteristics – Conrail P&H Line

Appendix C shows the height clearance limits on the Conrail P&H Line; the line has a vertical clearance limit of 20'2" from WA-5 (MP 7.7) to CP Hack (MP 1.6). The P&H Line intersects with the Conrail Northern Branch at MP 1.6, and from that point to MP 0.0 (the Waldo Running Track), the P&H has a height clearance limit of 17'8". Appendix C shows the weight limits; note that the entire Conrail P&H Line is authorized for 286,000 lbs weight on rail.

The Conrail P&H Line is primarily double-tracked except for a single-track stretch between CP Kearny and CP Hack<sup>9</sup>, as shown in Appendix C. The Conrail P&H Line has no grade crossings. Kearny Yard is located along the Conrail P&H Line and is described below.

• Kearny Yard is owned and operated by CSX. It is an intermodal facility primarily focused on domestic intermodal, but there is a mixture of domestic and international business handled there.

<sup>&</sup>lt;sup>9</sup> Detailed information regarding the location of the number of tracks on all corridor Lines is provided in Appendix C.





#### 2.6.2 Operational Characteristics – Conrail P&H Line

The Conrail P&H Line is a freight-only line, with no passenger or commuter traffic on or within any shared right-of-way. Up to approximately 29 trains are operated on the Conrail P&H Line on a daily basis. These trains include the following:

- 17 intermodal trains
- 8 merchandise trains
- 4 MSW trains

The Conrail P&H Line speed limitations vary between 15 and 30 miles per hour, as shown in Appendix C.

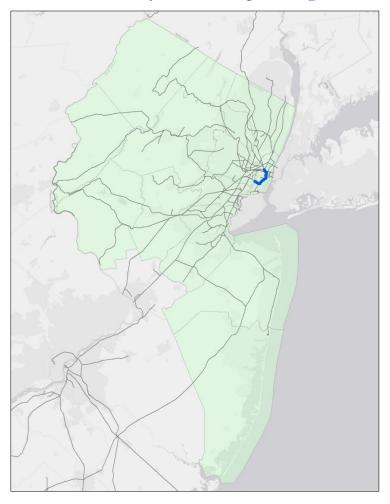
## 2.7 Conrail National Docks Secondary

The Conrail National Docks Secondary is owned and operated by Conrail Shared Assets Operations. The National Docks Secondary is located entirely within the NJTPA Region and runs from MP 7.2 at Upper Bay, the interlocking at the east end of Oak Island, crosses the Upper Bay draw-bridge and continues to MP 0.0 at CP Croxton in Jersey City, New Jersey. Figure 6 shows the Conrail National Docks Secondary highlighted within the NJTPA Region.





Figure 6: CR National Docks Secondary within the NJTPA Region



## 2.7.1 Physical Characteristics – Conrail (CR) National Docks Secondary

Conrail National Docks Secondary is entirely single-tracked<sup>10</sup>, as shown in Appendix C. There is only one grade crossing on the line, Chapel Avenue, located on the southern end of the line in Jersey City, NJ.

There has been a recent clearance project on the National Docks Secondary and, as shown in Appendix C, the height clearance limits on the line were raised to 20'2". The entire CR National Docks Secondary is authorized to handle 286,000 lbs weight on rail.

There are no yards located directly on the National Docks Secondary; however, CP Green provides the connection from the National Docks Secondary to Greenville Yard. One end of the National Docks is at the geographic east end of Oak Island Yard.

 $<sup>^{10}</sup>$  Detailed information regarding the location of the number of tracks on all corridor Lines is provided in Appendix E





## 2.7.2 Operational Characteristics – Conrail National Docks Secondary

The Conrail National Docks Secondary is located within Conrail's North Jersey Shared Assets Area and is available to both CSX and Norfolk Southern. Up to 18 trains are operated on the Conrail National Docks Secondary on a daily, Monday through Friday, basis. These trains include the following:

- 2 automobile trains
- 6 intermodal trains
- 4 merchandise trains
- 2 ethanol trains
- 2 MSW trains
- 2 orange juice trains

The Conrail National Docks Secondary is primarily limited to 25 mph operation, though speeds are restricted to 10 mph toward the northern end of the line. Speeds increase to 15 mph as the line passes under the NJ Transit Morristown Line (Appendix C).

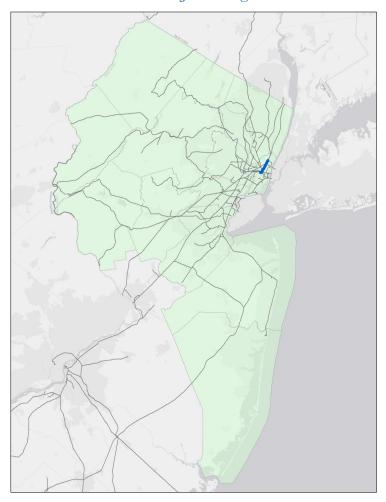
#### 2.8 Conrail Northern Branch

The Conrail Northern Branch is owned and operated by Conrail Shared Assets Operations. The portion of the Conrail Northern Branch considered as part of this Study extends from MP 6 where it joins the P&H Branch at Marion Junction (CP Hack) to MP 1.6 where it connects with the CSX River Line (adjacent to North Bergen Yard). The total mileage is 4.4 miles. The figure below shows the Conrail Northern Branch Line highlighted within the NJTPA Region.





Figure 7: CR Northern Branch within the NJTPA Region



#### 2.8.1 Physical Characteristics – Conrail (CR) Northern Branch

The Conrail Northern Branch Line is double-tracked for most of the route, but consists of a single track between CP Hack and CP Marion (0.6 miles)<sup>11</sup>. The CR Northern Branch has a single grade crossing at St. Paul's Avenue, and the northern end of the line is adjacent to CSX North Bergen Yard. The entire Northern Branch has a vertical clearance of 20'2" and is authorized for 286,000 lbs weight on rail.

North Bergen Yard on the northern end of the Northern Branch under consideration is the only yard actually on the line, though the NS Croxton Yard sits immediately west of the CR Northern Branch at CP Croxton. Both yards are described below.

• North Bergen Yard is owned and operated by CSX. It is primarily a domestic intermodal yard and is the interchange between NYS&W and CSX for merchandise freight.

<sup>&</sup>lt;sup>11</sup> Detailed information regarding the location of the number of tracks on all corridor Lines is provided in Appendix C.





• Croxton Yard is owned and operated by Norfolk Southern. It is a domestic intermodal facility, a transload facility and a freight yard servicing the Region. NYSW interchanges with NS at Croxton Yard.

#### 2.8.2 Operational Characteristics – CR Northern Branch

The CR Northern Branch is a freight-only line, with no passenger or commuter traffic on or within any shared right-of-way. Up to approximately 36 trains are operated on the CR Northern Branch on a daily basis<sup>12</sup>. These trains include the following:

- 2 automobile trains
- 20 intermodal trains
- 10 merchandise trains
- 2 MSW trains
- 2 ethanol trains

Speed on the CR Northern Branch Line is restricted to 15 mph.

#### 2.9 CSX River Line

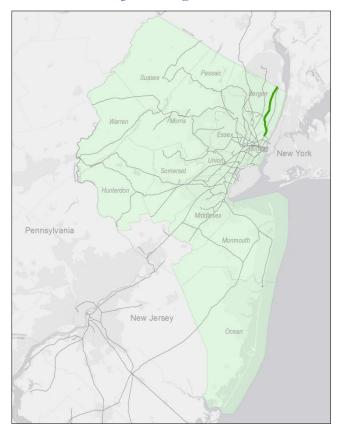
The portion of the CSX River Line located in the NJTPA Region is approximately 18.9 miles long and runs from MP 1.47, near North Bergen Yard, to MP 20.4, the New York/New Jersey border. The CSX River Line extends northward from that point to Selkirk Yard, located outside of Albany, New York, which is a major classification yard in the CSX system. Figure 8 shows the CSX River Line highlighted within the NJTPA Region.

<sup>&</sup>lt;sup>12</sup> These numbers include the NS traffic, which uses only about 1 mile of the Northern Branch, between CP Hack and CP Croxton.





Figure 8: CSX River Line within the NJTPA Region



## 2.9.1 Physical Characteristics – CSX River Line

The southern half of the CSX River Line is double-tracked but drops down to a single-tracked railroad at Teaneck, New Jersey, as shown in Appendix  $C^{13}$ . The CSX River Line also has a significant number of grade crossings, a total of 21 within the NJTPA Region. These grade crossings are shown in Appendix C and are as follows:

Table 4: Grade Crossings on CSX River Line

	Grade Crossing	Town
1	69 <sup>th</sup> Street	North Bergen Township
2	Bergen Tpke	Ridgefield Park Village
3	Mt. Vernon Street	Ridgefield Park Village
4	Fort Lee Road	Bogota Borough
5	New Bridge Road	Bergenfield Borough
6	Clinton Ave	Bergenfield Borough

 $<sup>^{\</sup>rm 13}$  Detailed information regarding the location of the number of tracks on all corridor Lines is provided in Appendix E





	Grade Crossing	Town
7	Main St	Bergenfield Borough
8	Church St	Bergenfield Borough
9	Central Ave	Bergenfield Borough
10	Columbia Ave	Bergenfield Borough
11	Madison Ave	Bergenfield Borough
12	New Milford Ave	Bergenfield Borough
13	Haworth Ave	Haworth Borough
14	Durie Ave	Haworth Borough
15	Old Hook Rd	Closter Borough
16	La Roche Ave	Harrington Park Borough
17	Harriot Ave	Harrington Park Borough
18	Lafayette Ave	Harrington Park Borough
19	Blanche Ave	Norwood Borough
20	Broadway	Norwood Borough
21	Clinton Ave	Northvale Borough

The CSX River Line has a vertical clearance limit of 20'2" and is authorized for 286,000 lbs weight on rail.

There are three yards along the CSX River Line. They are:

- Little Ferry Yard, which is owned by CSX and operated by NYS&W crews. It is an intermodal facility.
- Bellman's Yard, which is owned by CSX and operated by CSX crews. It is an automotive facility.
- North Bergen Yard is owned and operated by CSX. It is primarily a domestic intermodal yard and is the interchange between NYS&W and CSX for merchandise freight.

## 2.9.2 Operational Characteristics – CSX River Line

The CSX River Line is a freight-only line, with no passenger or commuter traffic on the line or within any shared right-of-way. The traffic on the CSX River Line has grown significantly in recent years, and currently CSX operates up to 30 trains on the CSX River Line on a daily basis.







These trains include the following:

- 2 automobile trains
- 14 intermodal trains
- 10 merchandise trains
- 2 MSW trains
- 2 ethanol trains

The CSX River Line speed limits vary between 15 mph and 50 mph, as shown in Appendix C.





#### SECTION 3. FREIGHT DEMAND

Freight issues are extremely important in the NJTPA planning Region, which includes thirteen counties in Northern New Jersey. The Region hosts: the Port of New York and New Jersey, one of the nation's top three ports on the basis of tonnage and containers; heavily-used local, regional, and interstate truck corridors and bridge/tunnel crossings; heavy concentrations of freight rail activity; significant national and international air cargo facilities; and hundreds of millions of square feet of warehouse/distribution space. These networks and facilities are essential to the economic and transportation well-being of 6 million residents in the NJTPA Region and 20 million in the NY/NJ metropolitan statistical area, along with thousands of regional businesses. Understanding the effects and importance of freight is therefore critical – not only to ensure the accuracy of the regional transportation planning process, but also to effectively communicate the importance of freight to the Region's freight stakeholders, businesses, communities, residents, and funding decision-makers.

The HDR Team developed rail demand forecasts for the Region at 10 year intervals to a horizon year of 2040. Developing the forecasts of future rail freight demand on the corridors is an essential component of identifying future capacity constraints. It is also vital to determining the potential need of a dedicated rail corridor, and identifying where corridor improvements may be required.

The HDR Team's fundamental approach to estimating rail freight demand has been to build on existing forecasting work carried out by the NJTPA for freight and on New Jersey Transit and Amtrak forecasts for commuter and inter-city passenger rail. In particular, the recently completed 2040 Freight Industry Level Forecasts study was relied upon to provide overall control totals for freight movement within and through the NJTPA region. The focus of HDR's work was to assess and validate underlying assumptions of these forecasts, and to apply a separate modeling step to break out the control totals into rail and truck modes. A mode choice model was developed which will be a tool that will allow generating mode forecasts for scenarios regarding future freight movements as well as assumptions regarding the future capacity of both road and rail networks. As a final check, the HDR Team used its years of institutional railroad knowledge to validate the output of the models. The following discusses freight demand forecasts for the NJTPA Region and passenger demand for the NJTPA Region. Appendix E provides detail on the modeling approach and assumptions.

3.1 Methodology for Developing Freight Demand Forecasts and the Mode Share Model

To provide quantitative estimates of the size of the rail freight market for freight moving in, out and through the NJTPA Region, HDR has developed a freight mode choice model that is designed to estimate the distribution of total tonnage forecasts between truck and rail. Costs include the generalized cost differential between rail and truck for specific origin/destination (OD) pairs. Generalized costs of transport include the aggregation of both transportation and logistics costs. Transportation costs are those incurred once the cargo is loaded aboard the vehicle and may be similarly described as vehicle operating costs. Logistics costs are those incurred in loading and unloading the cargo.

Specifically, HDR has developed regression based estimates of the share of rail and truck freight using a model where the share of each commodity is defined as a function of several key





variables. As a first step mode shares for truck and rail were developed for key rail markets (domestic and international carloads, as well as intermodal) by origin and destinations for 2007. These were then matched with generalized transportation cost estimates. A regression based model was developed that specified mode share as function of cost variables and accounted for the different commodity types. Finally, increases in costs were forecast which determined changes in rail mode share in the future.

In addition to shipper-specific and demand considerations, the supply side or capacity of the road and rail network is a critical indirect component in the mode choice dynamic because of its direct impacts on freight rates and travel time, which translates directly to generalized costs of transport. Network capacity is especially critical in regions where rail and passenger traffic share the same rail infrastructure because each must adhere to its own schedule.

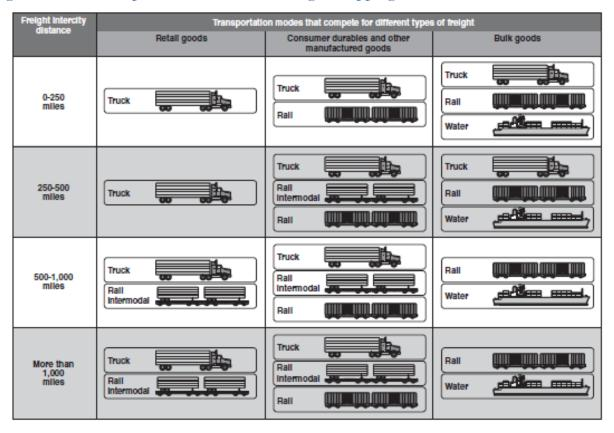
#### 3.1.1 Feasibility of Mode Shift

Prior to finalizing the dataset for estimating regression based relationships each commodity code was reviewed to determine its feasibility for carriage by either mode. Those commodities that given their physical characteristics are extremely unlikely to move by rail were removed from the data set. The reasoning is that in freight markets, one mode may have a distinct comparative advantage over another for certain types of shipments, and will thus limit the potential for traffic to shift to rail from truck. For example, carriage of bulk commodities (e.g., coal) relies almost entirely on rail and waterways, while carriage of high-value and very timesensitive commodities is dominated by truck and aviation. Conversely, modes often work as complements to complete a shipment. Intermodal freight is designed to move on multiple modes, using a container that can be moved relatively seamlessly from a truck to a train to a ship without handling any of the freight itself when changing modes. In other cases, the modes may be comparable for certain types of trips and will compete directly for shipments or segments of shipments based on price and performance. For example, some long-haul trucking and rail shipments may be substituted for one another. The General Accounting Office of the US government (GAO) has constructed a guide for the feasibility of commodity-type and distance competition by mode using United States Department of Transportation (USDOT) information. The information is reproduced below.





Figure 9: Mode Competition for Different Freight Shipping Distances



Source: INTERCITY PASSENGER AND FREIGHT RAIL Better Data and Communication of Uncertainties Can Help Decision Makers Understand Benefits and Trade-offs of Programs and Policies, February 2011, GAO-11-290.

Trucking dominates the transport of retail goods in the 0-500 mile range, beyond which intermodal rail offers competition. Rail and rail intermodal are more competitive in the consumer durables and other manufactured goods classifications across all distance intervals. In the bulk goods class of commodities, including agricultural and extractive industry products, trucking, water and rail compete in the short- to medium-distance market but trucking drops out of the 500 miles and above range. Using the above as a guide, the data was classified as to the likely carriage by either mode. This enabled us to determine whether certain types of freight are likely to be dominated by either truck or rail and will serve as a check on the results of the mode share assignment.

## 3.1.2 Freight Data

The primary data used to estimate the model and conduct analysis has been Transearch data for the NJTPA Region. The Transearch data contains all freight modes including air, water, rail, truck and pipeline; however, our analysis considers only two transportation modes rail and truck. Data is provided at the 4-digit Standard Transportation Commodity Code (STCC) level by value of cargo, tonnage, origin-destination pairs at the county-level for trucks and at the Bureau of Economic Analysis (BEA) region for rail, for cargo moving into, out of and through the





NJTPA market. Due to the size of the dataset and the added complexity of developing a model at the 4-digit STCC code level the data was summarized at the 2-digit STCC level to develop the freight rail forecasting model. An example is shown below in Table 5 where different kinds of chemicals both organic and inorganic are all classified as Chemicals and Allied Products.

Table 5: Aggregation of Commodities

STCC 4 digit commodity		STCC 2 digit commodity	
code	Commodity Name	code	Commodity Name
2812	Potassium or Sodium Compound	28	Chemicals or Allied Products
2813	Industrial Gases	28	Chemicals or Allied Products
2814	Crude Product of Coal, Gas, Petroleum	28	Chemicals or Allied Products
2815	Cyclic Intermediates or Dyes	28	Chemicals or Allied Products
2816	Inorganic Pigments	28	Chemicals or Allied Products
2818	Misc Industrial Organic Chemicals	28	Chemicals or Allied Products
2819	Misc Industrial Inorganic Chemicals	28	Chemicals or Allied Products
2821	Plastic Materials or Synthetic Fibers	28	Chemicals or Allied Products
2831	Drugs	28	Chemicals or Allied Products
2842	Cleaning Preparations	28	Chemicals or Allied Products
2844	Cosmetics, Perfumes, etc.	28	Chemicals or Allied Products
2851	Paints, Lacquers, Etc.	28	Chemicals or Allied Products
2861	Gum or Wood Chemicals	28	Chemicals or Allied Products
2871	Fertilizers	28	Chemicals or Allied Products
2879	Misc Chemicals	28	Chemicals or Allied Products
2891	Adhesives	28	Chemicals or Allied Products
2893	Printing Ink	28	Chemicals or Allied Products
2899	Chemical Preparations, Not Easily Classified	28	Chemicals or Allied Products

Source: Transearch and the NJTPA 2040 Freight Industry Level Forecasts Study

## 3.1.3 Generalized Transportation Costs

The proposed mode share model requires generalized cost differentials as an input since costs are critical to the shipper choice of transport mode. These costs served as the primary independent variables in the model to estimate the freight share, and can also be varied to determine the likely impact of rail network improvements (that change rail shipping costs) on rail cargo shares. Cost differentials are difficult to obtain, and therefore need to be estimated or a





suitable "proxy" found. One means of estimating costs was to employ an already established cost model. The Intermodal Transportation and Inventory Cost Model (ITIC)<sup>14</sup> is a spreadsheet based model for calculating the costs associated with shipping freight via alternative modes, namely truck and rail. The model can be used to perform policy analysis of issues concerning long-haul freight movement, such as diversion of freight shipments from truck to rail. The US DOT uses this model for ongoing policy studies, and shares the model, along with some internally developed data, for this purpose.

The HDR team obtained this model and used it to generate cost estimates to transport commodities at the 2 digit STCC code level by origin-destination pair. The model also provided distances over the network for each mode from center of an origin region (State) to center of a destination region (State).

#### 3.1.4 Rail Freight Demand Modeling

Using Transearch data which was matched with cost data estimated from the ITIC model the HDR team developed a data-driven approach where the share of rail is determined by cost variables. This method enabled the HDR team to model the choice of mode (rail versus truck) present in the Transearch data as a function of transport cost differentials (by commodity and origin – destination) using linear regression techniques. This approach is often applied in studies of modal shares and in other models of market shares (see Appendix E for technical details).

The HDR team used a cross-sectional approach to model the share of rail in freight movements in and out of the NJTPA area. That is, variation in transport costs were linked to the observed share of rail in the Transearch data for a single base year (2007). To emphasize, the forecasting model uses the latest data on the rail share of freight by commodity and thus future freight growth by mode starts with the existing modal shares. The objective of the model is to determine the quantitative impact of rail costs and cargo value on the share of rail relative to truck in carrying freight in and through the area. The estimated coefficients of the model are then used to predict the share of rail in total forecasted tonnage for the years 2020, 2030 and 2040, as provided by the NJTPA 2040 Freight Industry Level Forecasts Study.

The model is estimated at the two-digit STCC level by origin and destination pairs at the county-level using Transearch data for 2007 and transportation operating cost data for rail estimated using the ITIC model. The dependent variable is the share of a ton of freight rail moving by rail versus truck. As part of the model estimation process data outliers were excluded. This includes STCC codes that: a) were either not observed in the Transearch data moving in and out of the NJTPA area; b) the share of rail is generally 100 per cent such as chemical, petroleum and coal (STCC 28 and STCC 29); or c) where the share of rail is close to zero.

The cost and value coefficients are used to estimate the share of rail in total tonnage for 2020, 2030 and 2040. These forecasts are provided in a base case, where rail operating costs and cargo values rise in line with US fuel costs which are an approximation of transportation operating costs.

<sup>&</sup>lt;sup>14</sup> Details can be accessed at (http://www.fhwa.dot.gov/policy/otps/061012/iticst\_info.htm)





## 3.2 Summary of Total Freight Traffic for the NJTPA Region

Total freight originating in the NJTPA Region is shown in Table 6. In 2007 nearly 240 million tons of freight was outbound from the NJTPA Region with a value of \$776.7 billion. Freight traffic moving within the NJTPA Region accounted for almost 40 percent of that total in terms of value, while almost \$298.6 billion were transported to regions outside the Northeast US.

Table 6: Total Freight Outbound from the NJTPA<sup>15</sup> Region (All Modes)<sup>16</sup>

Origin Region	Destination Region	NJTPA Area- Level Flow	County-Level Flow	2007 Tons (thousands)	2007 Value (\$ Millions)
NJTPA	External	Outbound	To/From Zone	89,043.8	\$298,634
NJTPA	Nearby DE	Outbound	To/From Zone	2,849.2	\$7,706
NJTPA	Nearby MD	Outbound	To/From Zone	27.5	\$84
NJTPA	Nearby NY	Outbound	To/From Zone	29,356.0	\$76,855
NJTPA	Nearby PA	Outbound	To/From Zone	14,751.4	\$34,127
NJTPA	NJTPA	Internal	To/From Zone	76,088.6	\$271,164
NJTPA	NJTPA	Internal	Within Zone	16,533.8	\$41,069
NJTPA	South Jersey	Outbound	To/From Zone	11,860.9	\$47,093
Total				240,511.2	\$ 776,731.2

Source: The NJTPA 2040 Freight Industry Level Forecasts Study

Freight traffic destined for the NJTPA Region totaled 156.6 million tons as show in the table below with a value of \$301.9 billion. Almost 60 percent of that freight originated outside the NJTPA Region and states immediately surrounding it.

Table 7: Total Freight Destined for the NJTPA Region (All Modes)<sup>17</sup>

Origin Region	Destination Region	NJTPA Area-Level Flow	County-Level Flow	2007 Tons (thousands)	2007 Value (\$ Millions)
External	NJTPA	Inbound	To/From Zone	94,675.0	\$195,516
Nearby DE	NJTPA	Inbound	To/From Zone	2,707.0	\$2,594
Nearby MD	NJTPA	Inbound	To/From Zone	102.3	\$38
Nearby NY	NJTPA	Inbound	To/From Zone	17,475.5	\$20,754
Nearby PA	NJTPA	Inbound	To/From Zone	16,770.7	\$19,794
South Jersey	NJTPA	Inbound	To/From Zone	24,876.6	\$63,187
Total				156,607.3	\$ 301,883.0

Source: The NJTPA 2040 Freight Industry Level Forecasts Study

<sup>&</sup>lt;sup>15</sup> NJTPA is the 13 county Region. Nearby New York includes counties such as New York, Richmond, and Suffolk Counties among others. Nearby Pennsylvania includes the counties of Carbon, Chester, Berks and Montgomery amongst others. South Jersey includes counties such as Camden, Gloucester, and Mercer amongst others.

<sup>&</sup>lt;sup>16</sup> Modes included are Rail (Carload, Intermodal, Not Easily Classified), Truck, Air, Water, Pipeline / Other

<sup>&</sup>lt;sup>17</sup> Modes included are Rail (Carload, Intermodal, Not Easily Classified), Truck , Air, Water, Pipeline / Other





Through freight traffic as shown in Table 8 accounts for almost similar tonnage and value as traffic originating in the NJTPA Region. During 2007 nearly 265.6 million tons of freight passed through the NJTPA Region with a value of \$754.1 billion. A majority of the through traffic was heading to or from states surrounding the NJTPA Region (such as New York, Pennsylvania, Delaware and Maryland).

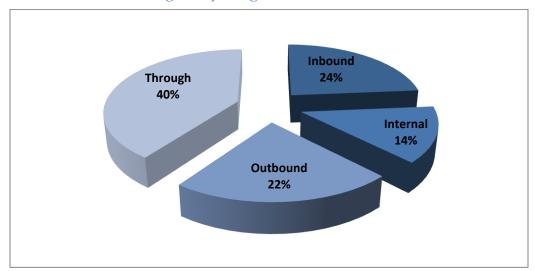
Table 8: Total Through Freight for the NJTPA Region (All Modes)<sup>18</sup>

Origin Region	Destination Region	NJTPA Area- Level Flow	County-Level Flow	2007 Tons (thousands)	2007 Value (\$ Millions)
External	External	Through	To/From Zone	32,120.2	\$110,395
External	Nearby NJTPA	Through	To/From Zone	93,934.5	\$265,252
Nearby NJTPA	External	Through	To/From Zone	59,357.6	\$245,338
Nearby NJTPA	Nearby NJTPA	Through	To/From Zone	70,802.1	\$126,591
Nearby NJTPA	Nearby NJTPA	Through	Within Zone	9,402.8	\$6,559
Total	WITH A GO LO F. A LAND LAND LAND LAND LAND LAND LAND LA			265,617.2	\$ 754,134.2

Source: The NJTPA 2040 Freight Industry Level Forecasts Study

Through freight flows accounted for 40 percent of total tonnage for the NJTPA Region as shown in Figure 10 followed by 24 percent share for Inbound freight. Outbound freight accounted for a similar share with 22 percent and internal flow within the NJTPA Region accounted for only 14 percent of total freight tonnage.

Figure 10: 2007 Share of Tonnage of by Freight Flow



Source: The NJTPA 2040 Freight Industry Level Forecasts Study

<sup>&</sup>lt;sup>18</sup> Nearby NJTPA includes nearby counties in the States of New York, Pennsylvania, Delaware and Maryland as well as counties in South Jersey (such as Camden)





## 3.3 Summary of Total Freight Forecasts to 2040 for the NJTPA Region

Total Freight forecasts for all modes are presented in Table 9 for the NJTPA Region. Total freight tonnage, which includes outbound inbound and through freight for the NJTPA Region is expected to increase from 662.7 million tons in 2007 to 745.8 million tons in 2020. Total tonnage is expected to reach 936.4 million tons by 2040 at an implied Compound Annual Growth Rate (CAGR) of 1.1 percent for the forecast horizon. Overall freight tonnage flowing through the Region is expected to increase 41 percent during the period from 2007 to 2040.

Table 9: The NJTPA Region Freight Forecasts (thousands of tons)19

Origin Region	Destination Region	NJTPA Area-Level Flow	County-Level Flow	2007 Tons	2020 Tons	2030 Tons	2040 Tons
Nearby NJTPA	NJTPA	Inbound	To/From Zone	61,932	70,443	80,401	91,030
External	NJTPA	Inbound	To/From Zone	94,675	107,055	121,367	135,752
NJTPA	NJTPA	Internal	Within Zone	16,534	19,158	21,836	24,626
NJTPA	NJTPA	Internal	To/From Zone	76,089	86,535	98,368	110,746
NJTPA	Nearby NJTPA	Outbound	To/From Zone	58,845	66,248	73,818	80,269
NJTPA	External	Outbound	To/From Zone	89,044	98,217	110,001	121,557
Nearby NJTPA	Nearby NJTPA	Through	Within Zone	9,403	10,674	12,130	13,551
Nearby NJTPA	Nearby NJTPA	Through	To/From Zone	70,802	78,605	88,301	97,001
Nearby NJTPA	External	Through	To/From Zone	59,358	67,757	77,209	86,608
External	Nearby NJTPA	Through	To/From Zone	93,934	104,864	117,911	129,729
External	External	Through	To/From Zone	32,120	36,296	41,061	45,585
Source: The	Total				745,852	842,403	936,451

Source: The NJTPA 2040 Freight Industry Level Forecasts Study

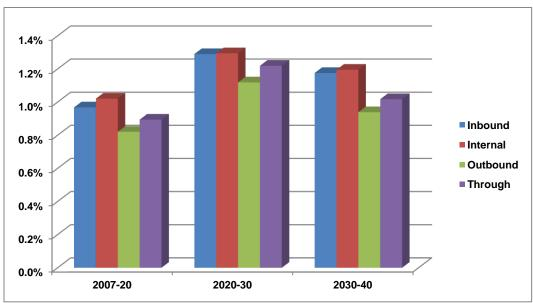
Figure 11 shows CAGR's for the forecast horizon by freight flow type. During the 2007-2020 period internal freight moving within the NJTPA Region is expected to be the fastest growing type with a CAGR of one percent per year. Internal and Inbound freight traffic are the fastest growing segments of freight throughout the forecast horizon. Outbound traffic is the slowest growing throughout the forecast horizon increasing at approximately 0.8 percent per annum during 2007 – 20 and then slightly faster in the later years.

 $<sup>^{19}</sup>$  Modes included are Rail (Carload, Intermodal, Not Easily Classified), Truck , Air, Water, Pipeline / Other





Figure II: Compound Annual Growth Rate of Tonnage by Freight Flow for the NJTPA Region



Source: The NJTPA 2040 Freight Industry Level Forecasts Study

## 3.4 Rail Freight Demand Forecasts to 2040

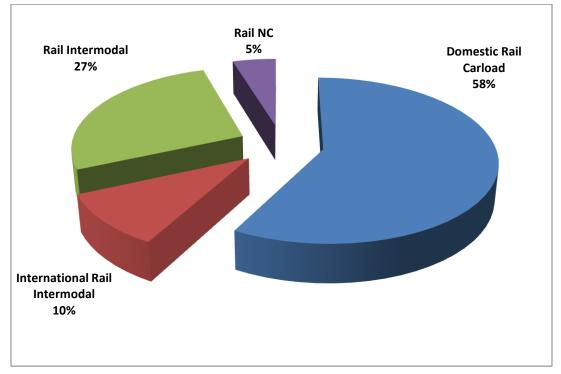
A regression based model using 2007 Transearch data was developed for three main rail markets. The models were developed to better forecast the choice that shippers face between truck and rail. Rail freight forecasting models were developed for were rail carload (separate models for international and domestic carloads) and rail intermodal<sup>20</sup>.

<sup>&</sup>lt;sup>20</sup> Separate models for international intermodal rail and domestic intermodal rail were investigated. However this approach was abandoned because of the much smaller number of observations for international intermodal (see appendix for details).





Figure 12: Rail Tonnage by Type of Rail Freight 2007-10 for the NJTPA Region



Source: The NJTPA 2040 Freight Industry Level Forecasts Study

Freight tonnage shares by type of rail freight are shown in Figure 12 and Figure 13 for current and projected conditions. International rail intermodal and rail not easily classified (Rail NC) are expected to remain at 10 percent and five percent of overall tonnage moving through rail in the NJTPA Region. Rail NC was forecasted assuming that its 2007 share of total rail tonnage would remain constant in the future and growth in Rail NC was expected to follow overall growth in rail and truck tonnage by commodity.





Rail NC
5%

Domestic Rail
Carload
46%

International Rail
Intermodal
11%

Figure 13: Rail Tonnage Shares by Type of Rail Freight in 2040 for the NJTPA Region

Source: HDR Analysis and the NJTPA 2040 Freight Industry Level Forecasts Study

Rail intermodal is expected to grow significantly from 27 percent in 2007 – 10 to 41 percent of overall rail freight tonnage in 2040. The share of domestic rail carload freight is expected to decline from the current 58 percent in 2007 to 44 percent of total rail freight in the NJTPA Region in 2040.

Overall forecasts for rail freight in the NJTPA Region are shown in Table 10. Overall rail tonnage is expected to increase at a CAGR of 0.8 percent per annum during 2007-2040 increasing from 45.6 million tons in 2007 – 10 to 59.7 million tons in 2040. Rail intermodal tonnage is expected to grow the fastest at 2.1 percent CAGR while international rail carloads and rail NC are expected to grow more modestly at 0.8 percent and 1.0 percent per annum, respectively, during 2007 – 2040.





Table 10: Rail Tonnage Forecasts for the NJTPA Region (in thousands)

Year	Domestic Rail Carload	International Rail Carload	Rail Intermodal	Rail NC	Total Rail Tonnage
2007/10	26,452	4,721	12,295	2,154	45,623
2020	24,435	5,103	15,584	2,414	47,536
2030	25,329	5,658	18,293	2,727	52,007
2040	26,099	6,208	21,566	3,041	56,913
CAGR (07-40)	0.0%	0.8%	1.7%	1.0%	0.7%

Source: HDR Analysis and the NJTPA 2040 Freight Industry Level Forecasts Study

## 3.4.1 Domestic Carload<sup>21</sup>

Total domestic carload freight tonnage flowing through the NJTPA Region is shown in Table 11. Domestic carload volume is expected to decrease slightly from 26.4 million tons in 2007 to 26.0 million tons in 2040. Overall domestic rail carload freight and truck tonnage is expected to increase from 513.9 million tons in 2007 to 734.6 million tons in 2040. Total Domestic freight across all modes is expected to increase from 589.6 million tons to 845.1 million tons. Domestic rail carload share is declining as percentage of total freight share since modeled results suggest increases in cost impact rail share more than they do truck share. The impacts vary by commodity code and origin region of freight.

Table II: Total Domestic Rail Carload Tonnage for the NJTPA Region (in Thousands, all modes)<sup>22</sup>

Year	Domestic Rail Carload	Total Domestic Rail Carload and Truck Tonnage <sup>23</sup>	Total Domestic Freight
2007-10	26,452	513,946	589,649
2020	24,435	582,152	667,530
2030	25,329	659,214	756,593
2040	26,099	734,582	845,072
CAGR (07-40)	0.0%	1.1%	1.1%

Source: HDR Analysis and the NJTPA 2040 Freight Industry Level Forecasts Study

Overall the share of domestic rail carload as a percent of total rail carload and truck freight tonnage flowing through the NJTPA Region is expected to decline slightly over the forecast horizon. The share of domestic rail carload as a percentage of total domestic rail carload and truck tonnage is expected to decline from about 5.1 percent in 2007 to 3.6 percent in 2040.

<sup>&</sup>lt;sup>21</sup> Domestic rail carloads include carload tonnage that are strictly domestic flows between US states and does not include traffic intended for exports, imports or trade between NAFTA countries as classified in Transearch

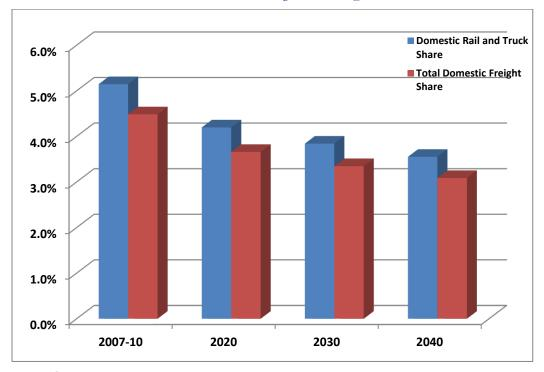
 $<sup>^{22}</sup>$  Total domestic freight includes all modes such as Rail (Carload, Intermodal, Not Easily Classified), Truck , Air, Water, Pipeline / Other

<sup>&</sup>lt;sup>23</sup> This domestic rail carloads as defined above and total truck freight for NJTPA Region





Figure 14: Domestic Rail Carload Share of the NJTPA Freight<sup>24</sup>



Source: HDR Analysis

 $<sup>^{24}\,</sup>Total\,domestic\,freight\,includes\,all\,modes\,such\,as\,Rail\,(Carload,Intermodal,\,Not\,Easily\,Classified),\,Truck\,,\,Air,\,Water,\,Pipeline\,/\,Other$ 





## 3.4.2 International Intermodal<sup>25</sup>

Total volume of international freight flowing through the NJTPA Region is shown in Table 12 International rail carload tonnage is expected to increase from 4.7 million tons in 2007 to 6.2 million tons in 2040. Similarly total international freight across all modes is expected to increase from 73 million tons in 2007 to 91.3 million tons in 2040. Model results suggest similar increases in cost impact rail carload share more than they impact the share of truck. Impacts vary for different commodities and by origin region of freight.

Table 12: International Rail Carload Tonnage for the NJTPA Region (in thousands)<sup>26</sup>

Year	International Rail Carload	International Rail Carload and Truck Total	Total International Freight
2007-10	4,721	54,838	73,087
2020	5,103	58,939	78,321
2030	5,658	64,824	85,810
2040	6,208	69,595	91,379
CAGR (07-40)	0.8%	0.7%	0.7%

Source: HDR Analysis and the NJTPA 2040 Freight Industry Level Forecasts Study

 $<sup>^{25}</sup>$  International rail carloads include imports, exports to other countries and NAFTA trade flows. They include carload tonnage that flows for example from New Jersey to California but were imports or exports.

 $<sup>^{26}</sup>$  Total international freight includes all modes such as Rail (Carload, Intermodal, Not Easily Classified), Truck , Air, Water, Pipeline / Other





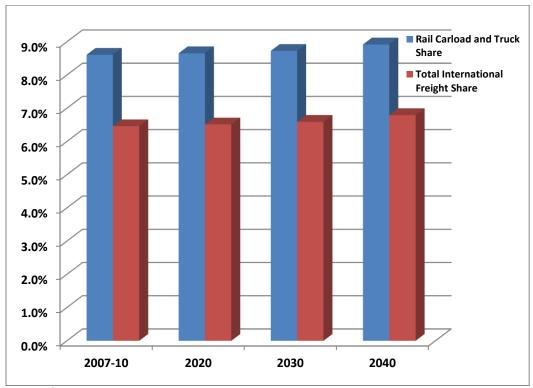


Figure 15: International Rail Carload Share

Source: HDR Analysis

The share of international rail carload is expected to stay fairly constant throughout the forecasting horizon. The share of international rail carload freight of total international rail carload and truck freight is expected to increase slightly from 8.6 percent in 2007 – 2010 to 8.9 percent in 2040, while the share of international rail carload freight as a percent of total international freight across all modes is expected to also increase slightly from 6.5 percent in 2007 – 2010 to 6.8 percent in 2040.

## 3.4.3 Rail Intermodal<sup>27</sup>

Rail intermodal freight tonnage is shown in Table 13. Rail intermodal freight is expected to increase from 12.3 million tons in 2007 - 10 to 21.6 million tons in 2040. Total rail intermodal and truck is expected to increase from 549.9 million tons in 2007 - 10 to 777.7 million tons in 2040.

<sup>&</sup>lt;sup>27</sup> Base year 2007- 2010 data are from Transearch. Intermodal data includes imports, exports to other countries and NAFTA trade flows. They include intermodal tonnage that flows for example from New Jersey to California.





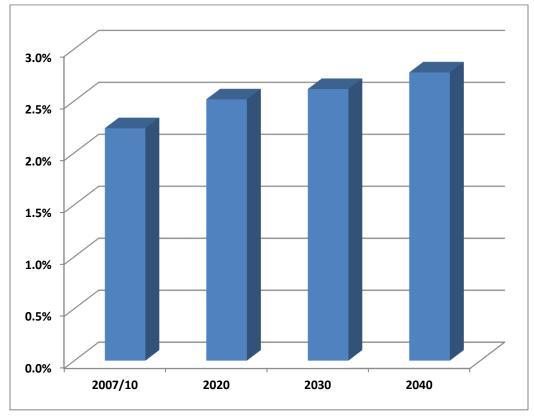
Table 13: Rail Intermodal Freight Tonnage for the NJTPA Region (thousands)

Year	Total Rail Intermodal	Total Rail Intermodal and Truck
2007/10	12,295	549,907
2020	15,584	619,882
2030	18,293	700,058
2040	21,566	777,687
CAGR (07-40)	1.7%	1.1%

Source: HDR Analysis and the NJTPA 2040 Freight Industry Level Forecasts Study

Overall share of the rail intermodal freight as a percentage of the total truck and rail intermodal tonnage is expected to increase from 2.1 percent in 2007-10 to 2.8 percent in 2040 as shown in Figure 16. The increase in rail intermodal tonnage that is almost expected to double during the forecast horizon is due to the increasing share as well as the overall expected in increase in rail intermodal and truck tonnage.

Figure 16: Rail Intermodal Share of Total Rail Intermodal and Truck Share



Source: HDR Analysis





## 3.5 Anticipated Impacts of Major Economic Trends

The forecasts presented above considered the impacts of rail mode share using the regression based model developed to predict rail mode share as a result of changes in anticipated costs. Another important set of factors that are not directly accounted for through the regression based approach but will nevertheless have a significant impact on freight traffic in the Region are major freight infrastructure investments as well as continuing trends related to globalization and economic growth. The HDR Team evaluated the impacts of several key factors on rail freight moving through the NJTPA Region. Many of these factors have been incorporated qualitatively or through interviews with key personnel at governmental and private agencies.

A commonly discussed historical trend is the transformation of the U.S. economy from a manufacturing-driven economy to today's combined manufacturing, consumer, and service-oriented economy. Industrial employment data trends correspond with those shifts in the number and concentration of workers in those broad industry categories. Given that North Jersey is a primary warehouse and distribution area for the entire mid-Atlantic/Northeast U.S., this historical trend has a significant impact on the NJTPA Region.

Local or regional initiatives to facilitate the increased use of rail can have significant impacts on goods movement patterns. For example, Norfolk Southern's development of their Crescent Corridor linking key markets in the Northeast U.S., Mid-Atlantic, and Central Southeastern U.S. with high quality rail intermodal services will introduce viable competition for truck traffic currently travelling on I-81, I-75 and I-40. Intermodal services in these corridors are largely underdeveloped and thus represent an opportunity for rail freight growth.

Another example of an important local initiative is the development of PANYNJ's Greenville Yard facility, which will add an Intermodal Container Terminal Facility (ICTF) that is expected to significantly increase intermodal traffic moving through the Region. In addition to the ICTF, the Port Authority has plans to develop a barge-to-rail facility as well as the further development of the existing rail-float operations.

Plans to expand the Panama Canal by 2014 are on schedule and would enable large "Post Panamax" vessels to transit to East Coast ports via the Panama Canal. The Port of NY / NJ along with Port of Houston and several other U.S. Gulf and East Coast ports have planned for or have already made significant infrastructure investments to leverage the transportation economies of these larger vessels.

The increased use of container shipping (globally and domestically) is well documented and Class I railroads have identified intermodal traffic as the fastest growing sector of their market. Globally, the emergence of containerized shipping has led to greater efficiencies across all transportation modes, leading to lower international shipping costs, increased global-level manufacturing and distribution, and concentration of shipping traffic to ports with deep berths, access to domestic markets, and double-stack terminals and routes. As this international container shipping traffic continues to grow, the potential for the use of "shuttle trains" to serve Port Newark/Elizabeth will potentially gain traction. The HDR team has included these impacts into its forecasts.

Positive Train Control was mandated by the U.S. Government under the Railroad Safety Act of 2008. PTC is intended to eliminate virtually all rail accidents caused by train-to-train collisions





or overspeeds. The cost of PTC implementation is currently estimated to exceed \$10 billion (some estimates exceed \$20 billion). This cost, which will be borne by railroads, will have a potential impact on capital spending for capacity and efficiency improvements. Inasmuch as currently legislated PTC initiatives are driven by safety rather than capacity, HDR has assessed the planned application of this technology by each of the entities required to deploy it in the Region.

The transport of waste including Municipal Solid Waste (MSW) is an important and significant contributor of freight traffic in the Region. The HDR team included New Jersey Department Environmental Protection (NJDEP) tonnage estimates by waste characterization (municipal, C&D, etc) as part of its assessments as well as information from New York City Department of Sanitation Solid Waste Management Plan. In addition the HDR team incorporated the impacts of Northeast landfill depletion, increased recycling and reuse and emerging conversion technologies on the amount of waste traffic being transported in the Region.

## 3.5.1 Review of Port Authority of New York / New Jersey Forecasts

As part of this study Port Authority of New York / New Jersey (the Port) forecasts were reviewed. Overall growth in container trade is expected to increase at 3.7 percent per annum during 2011 to 2030 and total throughput at the Port is expected to double by 2030. Rail throughput at the port is expected to increase even more as the share of rail intermodal is expected to increase in the Region and the Port expects to handle nearly three times the volume it is currently handing.

Table 14: Port Authority of New York / New Jersey TEU Forecast (in Millions)<sup>28</sup>

Year	Loaded TEUS	Empty TEUS	Total TEUS	Total Rail TEUS <sup>29</sup>	Rail Share
2011	4.30	1.20	5.50	0.718	13%
2020	6.3	1.9	8.20	1.476	18%
2030	8.5	2.5	11.00	2.75	25%
CAGR (2011 - 2030)	3.6%	3.9%	3.7%	7.3%	
% Increase in TEUS	97%	109%	100%	283%	

Source: Port Authority of New York / New Jersey

## 3.5.2 Rail Freight Forecasts Including Major Economic Trends

Overall tonnage forecasts that include expected impacts from the economic trends discussed above are presented in Table 15. Overall rail tonnage flowing to the NJTPA Region (inbound, outbound and through) would be expected to be 76.2 million tons in 2040 compared to 45.6

 $<sup>^{28}</sup>$  Based on Transearch data for 2007 an average weight of 12 tons can be assigned to Rail TEUS to convert to tonnage

<sup>&</sup>lt;sup>29</sup> Port Authority data on rail throughput were based on number of containers lifted. During 2011 a total of 0.422 million rail lifts were made. A conversion factor of 1.7 TEUS per rail lift was used to convert lifts to TEUS, i.e. for every 100 container lifts, 30 were assumed to be 20' containers (1 TEU) and 70 were assumed to be 40' containers (2 TEUS).





million tons in 2007 – 10. During 2007 – 10 overall carload tonnage was 68 percent of total rail tonnage and share is expected to decline slightly to 58.8 percent of overall rail tonnage in 2040. The decline in share is primarily due to the much faster growth in intermodal freight. The share of intermodal tonnage moving via rail is expected to increase from 27 percent to 37.2 percent over the forecast horizon. Compared to the cost based approach the forecasts represent an increase of 16. 5 million tons in 2040, most of the increase in tonnage due to increases in domestic carload tonnage. Domestic carload is increasing because of higher growth for products such as coal, chemicals, paper and pulp products and food related products. Intermodal freight is expected to increase faster due primarily to developments at Greenville ICTF30 and other developments related to the Panama Canal expansion as well as PANYNJ initiatives to continue to increase the transport of containers via rail.

Table 15: Rail Freight Forecasts Incorporating Major Economic Trends<sup>31</sup> (thousands of tons)

Year	Domestic Rail Carload	International Rail Carload	Rail Intermodal	Rail NC	Total Rail Tonnage
2007/10	26,452	4,721	12,295	2,154	45,623
2020	30,741	5,232	20,502	2,414	58,889
2030	34,595	5,855	24,067	2,727	67,244
2040	38,357	6,439	28,372	3,041	76,209
CAGR (07-40)	1.1%	1.0%	2.6%	1.1%	1.6%
% Increase in Freight (2007 - 40)	45.0%	36.4%	130.7%	41.1%	67.0%

Source: HDR Analysis and the NJTPA 2040 Freight Industry Level Forecasts Study

The information in the above table is based on Transearch data, as discussed previously. All forecasts were developed based on the baseline 2007-10 numbers. While these baseline numbers and the forecasts summarized above are informative for assessing the total tonnage and the projected changes in these tonnages over the study period, some of this data varies from actual tonnages that are currently moving by rail in the Region. There are several potential reasons for this, including the fact that the Study team was able to access current (April 2012) data, whereas the Transearch data was from the 2007-2010 period. Also, there is the potential for some variance in the data due to reporting methodologies versus actual freight moving through the Region. Given that the purpose of the Study is to assess the freight rail capacity and the numbers/lengths/frequencies of the trains in the Region, in addition to assessing the Transearch data as described above, the Study Team also gathered information on the total number of trains moving through the NJTPA Region in 2012 through interviews with the railroads in the Region. These numbers are shown in Table 16 below.

<sup>&</sup>lt;sup>30</sup> According to the Port Authority, 1 million new lifts are expected at Greenville, 25% of which are expected to be transported via rail. Lifts were converted to TEUs using an assumption of 21.8% empties (current Port Authority empty percentage) and 70% 40 'containers and 30% 20' containers. This translates to an additional 4.9 million tons in 2020.

<sup>&</sup>lt;sup>31</sup> Base year 2007- 2010 data are from Transearch. Intermodal data includes imports, exports to other countries and NAFTA trade flows.





Table 16: Estimated Number of Trains per Day

Train Commodities	Estimated number of Trains per Weekday (Current, April 2012)
Intermodal	33
Merchandise	21
Ethanol	6
MSW	6
Automotive	4
Orange Juice	2

Based on the forecasts described above in the section that includes major economic trends, we have estimated the growth in the average number of trains per day for 2020, 2030 and 2040. These estimates are shown in the table below.

Table 17: Forecast of Number of Trains per Day through 2040

Train Commodities	Estimated Num	Estimated Number of Trains per Weekday					
	2012	2020	2030	2040			
Intermodal	33	55	65	76			
Merchandise	21	23	26	28			
Ethanol (and Crude)	6	10	11	13			
MSW	6	8	10	11			
Automotive	4	4	5	5			
Orange Juice	2	2	3	3			

These estimates will be explored further in future aspects of this Study, including assessments of the forecasted number of trains per day for each of the lines as well as the average trailing tonnage for these trains. This data will inform the decision as to the capacity for each of the lines as well as the potential constraints and necessary improvements.





#### SECTION 4. SUMMARY OF PUBLIC OUTREACH

New Jersey is a densely populated state with more than 1,000 miles of freight rail lines. In this environment, it is important for transportation planning work to foresee and manage the potential impacts of increased rail transportation. That made public outreach to better understand the on-the-ground impacts that might accompany increased rail freight activity an important component of this study. A multi-pronged approach was taken to capture public feedback:

- A Technical Advisory Committee was convened to guide the HDR team and the NJTPA
- A rail issues survey was conducted among the NJTPA county and city subregions
- County-hosted listening sessions were held with those counties and municipalities facing potential impacts
- A public information session was held to compile overall feedback.

The process, findings and summary of these efforts are described in this report.

#### 4.1 Technical Advisory Committee

A Technical Advisory Committee was convened to provide technical and policy feedback to the consultant team. Freight and transit railroads as well as transportation agencies were asked to participate, as were the NJTPA subregions with major rail freight corridors within their boundaries. The TAC member entities are listed below:

- NJ Transit
- Norfolk Southern Railway
- CSX Transportation
- Amtrak
- New Jersey Shortline Association
- NJDOT
- PANYNJ
- The NJTPA Sub-Regions:
- Morris County
- Somerset County
- Middlesex County
- Union County
- Warren County
- Bergen County





Three meetings were held and guidance was provided to the Team regarding rail capacity issues, passenger transit needs, community issues and strategies that would be most efficient in improving rail capacity.

## 4.2 Survey Outreach

To canvass the range of issues within the NJTPA area, a survey was sent to all the NJTPA county and city members to gauge support for, rail freight in the subregions and identify general issues and problems. The general questions asked were:

- Where are the problem areas in the city/county with respect to rail freight (community issues, constraints, etc.) and the nature of the community issues? Nature of constraints?
- Are there potential opportunities to improve the rail freight system in the city/county, or alleviate the areas of constraints or community issues?
- In your city/county, are there commercially-zoned properties that are being marketed as freight rail-served industrial properties? Are there rail-served sites that are being locally rezoned?
- To help increase employment, are there potential projects or policies that could help foster rail freight-related development?

Eleven counties/cities responded. A summary of the matters raised are described in the table below.





Table 18: Summary of Survey Responses

Subregions	Community Issues	Potential Opportunities To Improve Rail Freight	Rail-Served Properties Being Marketed And Or Rezoned	Suggested Policies To Foster Rail- Served Development
Bergen	Grade Crossings; Noise	Evaluate Grade Separation	Yes, 28 Properties	Explore Tax Incentives/Tax Credits
Hudson	Train Idling; Blocked Grade Crossings; Concern With MSW		Yes, Koppers Site	
Hunterdon	None	None, Would Require Target Industry	Possibly	Possibly If Encouraged In Lebanon Borough
Jersey City	Environmental Justice	Construction Of A Direct Line From Greenville Yard To Northern Branch Line	None	None Likely, Given High Cost Of Land In City
Middlesex	Grade Crossings	Raise Rail Weight Loading To Accommodate Modern Freight	Yes, Former Ford Plant In Edison	Support Development Of Raritan Center.
Morris	Trespassing And Safety Along Rail Lines; Some General Negative Perception Of Rail Freight	Address Height Restriction In Phillipsburg; Eliminate Some Grade Crossings In Dover	Yes, Former 900- Acres Hercules Site	Develop Hercules Site For Warehouse/Distribution With Rail Access
City of Newark	Transit Need Is A Higher Concern	The NJTPA Should Work With NJ Transit	Yes, In Ironbound Neighborhood	None At This Time.
Somerset	Grade Crossings; Need For Quiet Zones; Need To Further Improve Route 601 Grade Crossing	Develop Former VA Depot Site And Adessa Site; Evaluate Raritan Valley Line For Freight Related Development; West Trenton Line Improvement Not To Preclude Future Passenger Service	Yes, 35 Properties	Redevelop Former VA Depot And Adessa Site
Sussex	Potential Community Opposition To Greater Freight Use Of NYS&W Line In Sparta Twp.	Many Opportunities For Improvement.	NYS&W Is Marketing Properties In Sparta	None At This Time.
Union	Lack Of Support And Funding For County- Managed Rail Freight Development	State Funding And Commitment For Improvements To County- Managed Rail Line	Yes, Rail-Served Properties Are Being Rezoned And Pressure Exists For Rail To Trails On Freight ROW	Additional Local Governmental Coordination To Support Rail Freight
Warren	Community Supportive Of Rail	Working With Partners To Raise Clearance Constraints		Support For Height Clearance Project





## 4.3 Listening Session Outreach

To inform municipalities that may be impacted by the growth in rail freight, the NJTPA county and city subregions were asked to host listening sessions that included municipalities within the counties. These county or city planners were asked to invite the municipal planners and/or officials best able to speak to their issues for the study. These sessions focused on documenting current issues, as well as those that might result from the potential growth of rail freight in the area.

The goal of this task was to gather comprehensive feedback on community issues (among others, per the NJTPA guidance to guide the subsequent tasks of this study and inform any future work on new rail capacity.

Eight counties/cities hosted these sessions and invited planners and other officials from the towns currently most affected by freight movement and/or forecasted to be affected by potential capacity improvements. They were identified as targets for these sessions based on the recommended locations for capacity projects and/or areas where freight diversions might be anticipated as a result of capacity issues.

The listening sessions had two aims:

- Present the study overview and information to date:
- Rail freight bottleneck areas identified with growth to 2040
- Improvements identified by rail agencies and freight railroads as being able to provide capacity.
- Solicit and document responses from municipal planners on the above, in terms of:
  - o Current rail livability issues
  - o Current public tenor concerning rail freight
  - o Current land use and economic development policy, and public sentiment
  - Any needed local zoning or other project approvals that might be needed for implementing agencies to undergo construction of the improvements
  - Areas where physical projects or diverted rail traffic might impact sensitive receptors.
  - o Potential community concerns, conflicts and/or issues.







The following subregions were briefed on the Study findings to date and their issues are summarized in the table below. The detailed meeting summaries are contained in the appendix.

- Bergen County
- Essex County/Newark and Union County
- Hudson County/Jersey City
- Hunterdon County
- Morris County
- Middlesex County
- Passaic County (via WebEx)
- Somerset County

In addition to the above listening sessions, county-specific briefing packages were prepared for Warren County and for Sussex County, as these counties have ancillary rail freight lines that may see added rail freight activity as freight volumes increase over time.

The following is a summary table of issues discussed at the various listening sessions. The top concerns/issues articulated include grade crossings, noise, safety regarding trespassers, and the desire to see more business use freight rail.



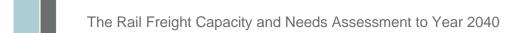


Table 19: Listening Session Summary

Concerns/Issues Articulated	Municipal/County Feedback							
	Bergen	Essex/Union/Newark	Jersey City	Hunterdon County	Morris County	Middlesex County	Passaic County	Somerset County
Grade crossing - improve maintenance and safety or eliminate	X	X	X		X	X	X	X
Noise	X		X		X	X	X	X
Rezoning of land adjoining rail		X	X			X		
Safety of freight handling/commodity concerns						X	X	X
Safety regarding trespassers	X	X		X		X		X
Improved rail height/weights needed for businesses					X	X	X	
Need for more coordination in planning	X	X					X	
Joint uses in rail right-of-ways to be explored		X				X		
Encroachments		X			X			
Litter in Rail ROWs		X						
Need for adequate roadway infrastructure to handle trucks		X		X				
Need for passenger service	X			X			X	X
Desire to see more businesses use freight rail		X		X	X	X	X	

#### 4.4 Public Information Session

To provide members of the general public an opportunity to be briefed on the study and an opportunity to ask questions and offer comments for consideration, a public Open House was convened on Monday, December 17<sup>th</sup> 2012 from 4pm to 7pm at the NJTPA's offices at One Newark Center, Newark, NJ 01702. Information on meeting was provided via email to the NJTPA county partners with the request that the information be distributed to municipalities





and members of the public. Notice of the meeting, as well as a reminder, was also provided by the NJTPA via email to their base of (insert number) subscribers, An announcement of the meeting was also provided via the NJTPA's Twitter feed and Facebook page.

At the Open House, the Team had information boards outlining all phases of the study and study findings and capacity recommendations for review, questions and discussion.

Notification of the meeting, the sign-in sheet and a public comment is attached in Appendix A.





#### SECTION 5. KEY CORRIDOR EVALUATION

The HDR Team evaluated existing corridor lines in the NJTPA Region to identify physical and operational constraints, as well as possible improvements that could be made to the corridors that would promote freight rail operational efficiency and allow for the freight rail system to accommodate the projected growth in freight volumes into, out of and through the Region.

Based on the information gathered from interviews, site visits, input from technical experts and the public, the team also evaluated a review of potential new corridors or enhancements to existing corridors to further promote freight handling efficiency.

## 5.1 Primary Corridors

The team's evaluation focuses on the primary corridor lines in the NJTPA Region:

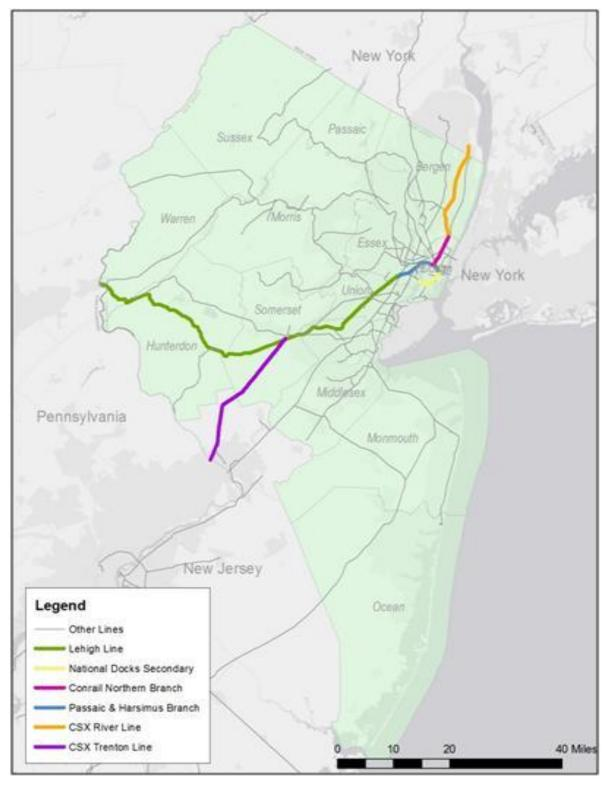
- Conrail National Docks Secondary
- Conrail Northern Branch
- Conrail P&H Branch Line
- CSX River Line
- CSX Trenton Line
- Lehigh Line Norfolk Southern and Conrail

These corridor lines are shown on Figure 17 below.





Figure 17: Primary Corridor Lines in the NJTPA Region







## 5.2 Freight Railroads Operating on Primary Corridors in the NJTPA Region

Northern New Jersey is served by three major "Class I" railroads: CSX Transportation (CSX), Norfolk Southern (NS) and Canadian Pacific (CP). Two Class I railroads, NS and CSX handle virtually all long-distance intermodal, merchandise, automobile and single-commodity unit trains in the northern New Jersey Region.

NS and CSX jointly own a subsidiary company named Consolidated Rail Corporation (Conrail), which maintains track and operates certain freight yards and rail service within a defined area of Northern New Jersey called the Conrail Shared Assets Operations (CSAO). Specifically, within the CSAO, NS and CSX each operate their own proprietary intermodal terminals, but automobile and merchandise freight facilities are run by Conrail on behalf of both of its parent companies. Similarly, local freight trains within the CSAO are operated by Conrail and provide customers in this area with competitive access to both NS and CSX. Major privately-operated facilities, notably the Port Authority of New York and New Jersey's (PANYNJ's) marine terminals, are also served by both NS and CSX. The freight railroads also maintain their historic rights to operate over and serve freight customers located on lines that were conveyed to passenger agencies, primarily Amtrak and New Jersey Transit. There are 38 active New Jersey Transit miles served by Conrail in the NJTPA Region, and there are 168 active New Jersey Transit route miles served by Norfolk Southern. Additionally, there are a number of independent short lines handling local freight within the Region through connections to the larger carriers.

## 5.3 Analytical Methodology, Rail Corridor Capacity Analysis

To estimate capacity on the relevant rail lines in the NJTPA Region, the HDR Team employed two approaches. The first is based on line-specific data related to track configuration and signaling, the findings of a national study related to freight rail line capacity, and information collected throughout the study. The second is a throughput analysis that considers maximum average speed of the trains, distance between trains, and other factors. Both approaches are described below. The results of each methodology were evaluated by professionals on the study team and conclusions related to freight rail capacity were made.

For both analyses, the following line segments were evaluated to estimate capacity and identify specific constraints:

- Conrail National Docks Secondary
- Conrail Northern Branch
- Conrail P&H Branch Line
- CSX River Line
- CSX Trenton Line
- Lehigh Line Norfolk Southern and Conrail





# 5.3.1 Capacity Estimation Based on Association of American Railroads (AAR) Study

Using the data collected for each of the rail lines as described previously, as well as the results of an AAR report<sup>32</sup> addressing capacity on the national rail network, the HDR team estimated the current capacity of each of the key corridor lines in the NJTPA Region. In general, the key drivers of the capacity analysis were levels of existing train traffic on the lines, type of trains (e.g., merchandise, intermodal) using the line, type of control systems, and number of tracks.

Capacity for each of the rail lines was estimated using information related to tracks (e.g., single-or double-tracked), controls, and mix of train types (e.g., intermodal, merchandise). For trains evaluated in this study, multiple train types use the line and all lines are utilizing Centralized Traffic Control signaling. The lines vary, however, in terms of how many miles are single-versus double-tracked, and this impacts the ability of a particular rail line to support current and future freight volumes. The combination of this information was used to estimate the capacity of the line.

Based on the AAR study, the practical maximum trains per day is 30, if multiple train types use the corridor, signaling is a Centralized Traffic Control/Traffic Control System, and the line is single-tracked. For a double tracked line with the same signaling system and train composition, the maximum number of trains is 75 per day. In the NJTPA Region, all of the key corridors have a combination of single- and double-track. As a result, the HDR Team adjusted the AAR figures to reflect this variation in track configuration. To do this, the team calculated the share of each line that is double-tracked. This share was applied to the difference between AAR's estimate of capacity on a single-track line and a double-track line. This provides an estimate of the additional trains that the line could support given that sections are double-tracked. These additional trains were added to the practical maximum trains per day for a single-tracked rail line to determine each line's capacity.

Volume to Capacity Ratios (VCR)

Using current train traffic and projected train traffic for each of the lines, volume to capacity ratios were calculated. The following table presents the VCRs. A VCR that exceeds a value of 1.0 means that the line's volume exceeds the capacity of that line; that is, the line likely experiences unstable flows and service breakdown conditions, based on the AAR study definitions:

<sup>&</sup>lt;sup>32</sup> "National Rail Freight Infrastructure Capacity and Investment Study," prepared for the Association of American Railroads by Cambridge Systematics, September 2007.





Table 20: Freight Volume to Capacity Ratios

	Volume to Capacity Ratio						
Corridor	2012	2020	2030	2040			
CSX Trenton Line	0.5	0.7	0.8	0.9			
NS Lehigh Line	0.7	1.0	1.1	1.3			
Conrail Lehigh Line	0.7	1.1	1.2	1.4			
CR P&H Branch Line	0.8	1.2	1.4	1.5			
CR National Docks	0.5	0.7	0.8	0.9			
CR Northern Branch	0.8	1.1	1.3	1.5			
CSX River Line	0.7	0.9	1.0	1.2			

## 5.3.2 Throughput Analysis

A second approach to evaluating capacity considered "throughput," which is the average practical maximum rate of end-to-end movement over a network. This approach considered average maximum allowable speeds and line/segment lengths, as well as other assumptions related to train operations.

A weighted average maximum speed was calculated using speed limits posted every 1/10 of a mile on each of the lines. This weighted average maximum speed was combined with line length to calculate the approximate maximum time it would take a train to traverse the line or segment. The team then added factors to account for estimates of time for headway, <sup>33</sup> as well as divergent train moves. Adjustments based on divergent train moves were specific to the corridors that have multiple railyards and other attributes that result in trains having to slow or stop in order to allow for other trains to pass or to enter into a yard. Using this information, calculations were made to estimate the maximum capacity of the line, given these various factors.

The preliminary estimates from both approaches were reviewed by the study team and adjustments were made to the analysis as appropriate to reflect:

- Information obtained from the technical advisory group meetings
- Findings from interviews with stakeholders
- General knowledge of the Region's rail network

The results of this analysis are presented in the table below and further discussed in the constraints sections of this report. Capacity estimates using both approaches are provided below.

<sup>&</sup>lt;sup>33</sup> Headway is the time interval between two following trains.





Table 21: Capacity Estimation Results, Both Approaches

	Capacity		Projected Trains				Year Demand Exceeds Capacity		
Corridor	Maximum Freight Trains on Line – Throughput Analysis	Maximum Freight Trains on Line – AAR Analysis	2012	2020	2030	2040	Throughput Analysis Result	Capacity Estimate Based on AAR Study Result	
CSX Trenton Line	45	38	20	27	31	34	Not at capacity	Not at capacity	
NS Lehigh Line	47	37	24	36	42	49	2040	2030	
Conrail Lehigh Line	43	60	44	64	72	83	2020	2020	
CR P&H	36	34	29	41	47	53	2020	2020	
CR National Docks	45	36	18	24	29	33	Not at capacity	Not at capacity	
CR Northern Branch	47	48	36	52	60	70	2020	2020	
CSX River Line	40	46	30	42	48	56	2020	2030	

## 5.4 Summary of Approach to Identifying Rail Corridor Constraints

In the following section, the HDR team identifies the physical, policy, and institutional constraints to goods movement and passenger capacity in the NJTPA Region's primary rail corridors based on current and projected demand for freight rail transportation, the existing freight rail infrastructure, and information collected from technical experts and during site visits. Potential problems of at-grade crossings are also highlighted. The identification of the current and future rail corridor constraints involved a four step process, as described below.

## 5.4.1 Step One – Meetings and Interviews

The HDR Team held interviews and meetings with numerous stakeholders in the Region, including representatives from the following entities:

- CSX Transportation (CSXT)
- Norfolk Southern (NS) Corporation
- Conrail (CR)
- New Jersey Transit
- Amtrak
- Port Authority of New York and New Jersey (PANYNJ)
- New Jersey Department of Transportation
- Several short line railroads in the NJTPA Region





For each of these interviews, the HDR Team provided an overview of the study to provide a context for the information requested and to indicate how the information would be used. Perceived corridor constraints and other issues of relevance to the study were discussed during these meetings. Based on these interviews and meetings with technical experts, the team identified a number of potentially constrained areas along freight rail lines in the NJTPA Region.

## 5.4.2 Step Two – Working Session with Technical Advisory Committee

The Technical Advisory Committee (TAC) for this study consists of the primary stakeholders in the Region, including county representatives, freight railroads, passenger railroads, PANYNJ. There have been three TAC meetings to date, and a three hour working session with the TAC was held on April 25, 2012, and was facilitated by the HDR Team. The purpose of the Working Session was to discuss constraints on the primary corridors, as well as potential improvements. Freight rail related issues, such as weight on rail and vertical clearance, were also discussed. The meeting ended with a discussion of some of the potential new or enhanced existing rail corridors that may be appropriate to consider in an effort to expand existing freight rail capacity in the NJTPA Region. The meeting's agenda and notes are provided in the appendix.

## 5.4.3 Step Three – Data Analysis

Each of the rail lines were evaluated using the rail geo-database constructed in previous tasks. This data, combined with the team's freight rail expertise, study findings, and national studies was used to pinpoint the constraint areas and likely reasons for the constraint.

## 5.4.4 Step Four – Assessment of New Rail Corridors and Enhancements to Existing Rail Corridors

Based on interview and meeting findings, as well as data analysis, the HDR Team conducted a review of where potential new corridors may be possible. In addition, the team identified areas where investments could be made to existing corridors that would potentially reduce constraints on the existing rail network in the NJTPA Region.

A complete description of the data analysis utilized to evaluate the key corridors is described below.

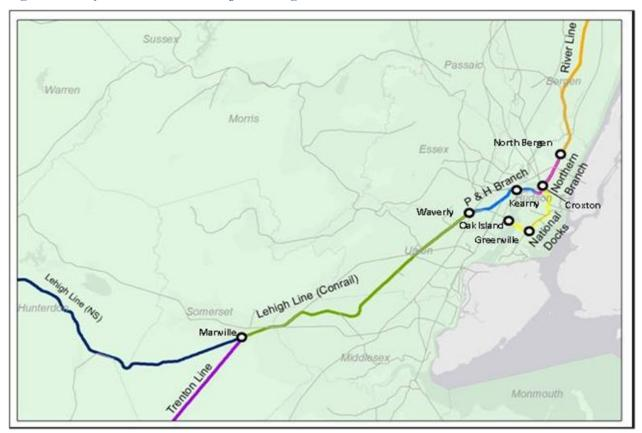
#### 5.5 Data Analysis by Rail Line

The figure below shows the key corridor lines in the NJTPA Region. The Trenton Line and Lehigh Line enter the Region from the west, meeting up at Manville. At Waverly, these rail lines join the P&H Branch. From the north, the River Line and Northern Branch enter the Region, meeting up with National Docks at Croxton.





Figure 18: Key Corridors in the NJTPA Region's Rail Network



Data were assembled for each of these rail line segments and used to estimate capacity using both approaches described previously. The following section describes the rail lines and offers findings related to each, in terms of capacity. In addition, the analysis isolates key constraint areas that were further evaluated after the initial line segment review.

#### 5.5.1 CSX Trenton Line

The Trenton Line is owned by CSX and runs from Park Junction in Philadelphia northeast to Manville, New Jersey. It is CSX's main freight line connecting points to the south (via Philadelphia) to the Northern New Jersey area.

As shown in the figure below, the Trenton Line connects to the Lehigh Line at Port Reading Junction (located in Manville, NJ), which is also the location of a CSX serving yard<sup>34</sup>. The yard is to the south of the Lehigh Line and east of the Trenton Line. To the north of the Lehigh Line, within Port Reading Junction Interlocking limits, there is a connection to the Royce Running Track.

As illustrated in the figure, there is a convergence of three railroad entities – NS, CSX and Conrail – and their respective dispatching districts at Port Reading Junction. The Trenton Line to the south is controlled by CSX. The Lehigh Line east, including Port Reading Junction

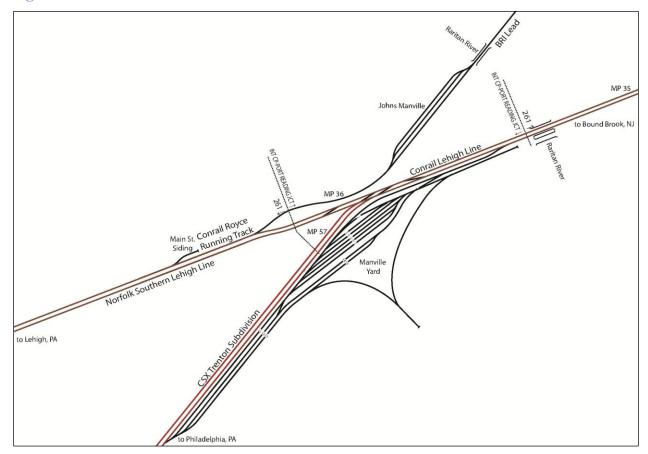
 $<sup>^{34}</sup>$  A serving yard is a yard where local crews report to pick up freight and serve industries within a geographic area.





proper, is controlled by Conrail Shared Assets. West of Port Reading Junction, the Lehigh Line is controlled by Norfolk Southern. Each dispatcher is located at separate physical locations, requiring significant coordination and communication to maintain fluidity through the area.

Figure 19: Trenton Line and Manville Yard

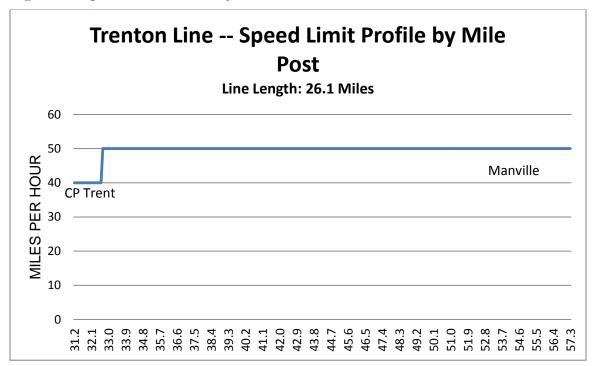






Speed limits on the Trenton Line range from 40 to 50 mph, with all but a very small stretch at 50 mph, as shown in the figure below.

Figure 20: Speed Limit Profile by Mile Post, Trenton Line

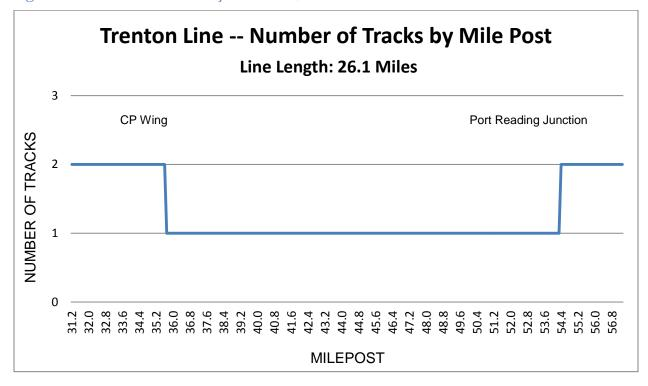


As shown in Figure 21, there is a section between milepost 31.2 and 35.2 that is double-tracked, though only one track is dedicated to freight traffic. Completion of the Liberty Corridor project provides an additional double-tracked section between milepost 54.4 and 56.8. In general, however, the Trenton Line is primarily single track. Currently, there is nowhere to "park" a train in Manville; the Sunnymeade second track will alleviate this issue, allowing more fluidity to northbound trains, as well as resolving issues associated with conflicting NS/CR Lehigh Line traffic.





Figure 21: Number of Tracks by Mile Post, Trenton Line



In addition to the single-track constraint on this line at Port Reading Junction, there is limited headroom for local switching from the end of Manville Yard without occupying the single main track. This limitation is a potential concern, given that freight volumes on CSX are likely to increase over time. Another factor that may impact capacity is local trains. Additionally, there are typically yards or side tracks where local trains can pull off to clear the main track, and some freight customers may have their own yards. Though not explicitly incorporated in the capacity analysis, it is an issue that may be relevant as lines approach capacity.

Another consideration with respect to the CSX Trenton Line is the possibility that commuter rail service by New Jersey Transit will be resumed in the longer term. This line is a corridor-of-interest to NJ Transit. An Environmental Assessment was completed in 2007; however, no funds are currently available for advancement of the project. NJ Transit expects to review the project again in the future and will work closely with the freight railroad partners to configure the infrastructure to support a future passenger rail service, while being mindful of the then-current and future forecasted freight capacity requirements. The Environmental Assessment document for this project indicates a base passenger service of 14 daily trips (7 round trips) on this line.

Port Reading Junction is currently configured for a second main track to the south of MP 57.3. Completion of the second track on the Trenton Line will enable more fluid operations over the Lehigh Line and between the CR Lehigh Line and the Trenton Line.





## 5.5.2 Lehigh Line

The Lehigh Line (which for this discussion includes both the NS Lehigh Line and the CR Lehigh Line) is a major corridor running east to west from Allentown, PA, to Newark, NJ. Between the New Jersey State Line and Newark, the ownership of the line is in two segments. It is operated by NS from MP 76.6 at the state line until MP 36.3 at the connection with the CSX Trenton Line at Port Reading Junction in Manville. (Note: a 1.5 mile segment east of the state line (MP 76.6) is owned by NJ TRANSIT, the reminder of the line to MP 36.3 is owned by NS). Conrail owns and dispatches the portion of the Lehigh Line between Manville and Newark. Traffic entering or departing the CSAO via NS utilize the CR Lehigh Line and the NS Lehigh Line. A small amount of traffic utilizes the Port Reading Secondary route from CP Bound Brook to the east; this traffic only operates on the three miles of the Lehigh Line between CP Bound Brook and CP Port Reading Junction.

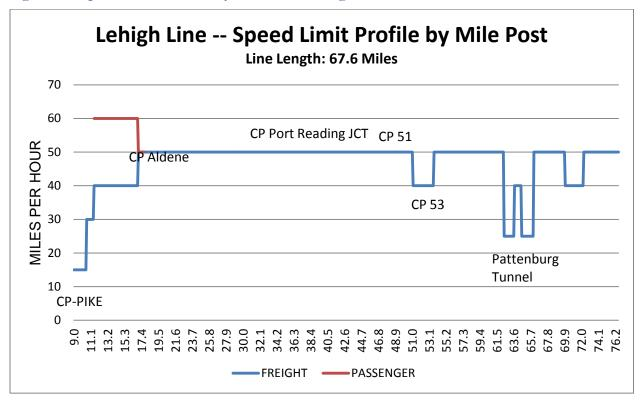
A six-mile segment of the CR Lehigh Line is utilized by NJ Transit's Raritan Valley Line (RVL) between Aldene and NK. The future long-term Raritan Valley Line (RVL) service plan suggests that this line could carry approximately 100 daily RVL trains (50 each way). NJ Transit, Conrail, CSX and NS agree that increased capacity on this vital route is important to protect the long-run capacity requirements of both freight and passenger service.

The Lehigh Line is heavily traveled with numerous operational complexities. As shown in the figure below, speed limits are highly variable depending on location on the line segment. From CP-Pike to CP-Aldene, speeds range from 15 to 60 mph for passenger trains. Freight traffic is permitted to travel at speeds ranging from 40 to 50 mph, except in the area of the Pattenburg Tunnel. It is important to note, however, that freight trains typically slow to approximately 20 mph due to the grade in this area and therefore the trains lose more than 5 minutes to travel this segment. This is because slowing a freight train takes several miles in advance of the lower speed limit, and takes several miles at the other end to accelerate again to the desired speed.





Figure 22: Speed Limit Profile by Mile Post, Lehigh Line

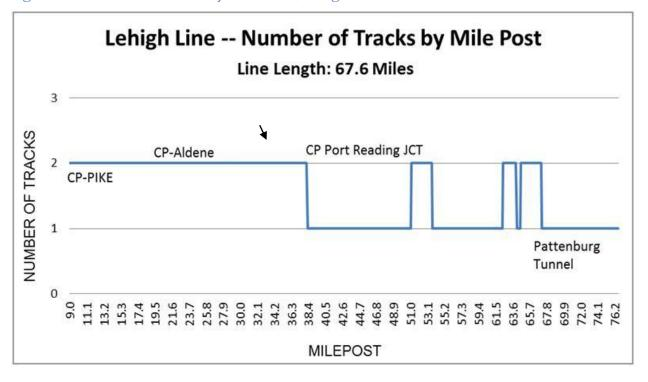


As shown in the figure below, the rail line segment is double-tracked in some areas and single-tracked in others, adding to the complexity of this area of the NJTPA Region's rail network. Between CP-Aldene and CP-Port Reading, the line is double-tracked. It then becomes single-tracked to MP 51.0. From that point on, most of the line is single-track, with a few areas of double-tracking as trains approach Pattenburg Tunnel. Norfolk-Southern does utilize the Royce Running Track to extend the "double-track" configuration. While it is not true double-track, it does provide utility.





Figure 23: Number of Tracks by Mile Post, Lehigh Line



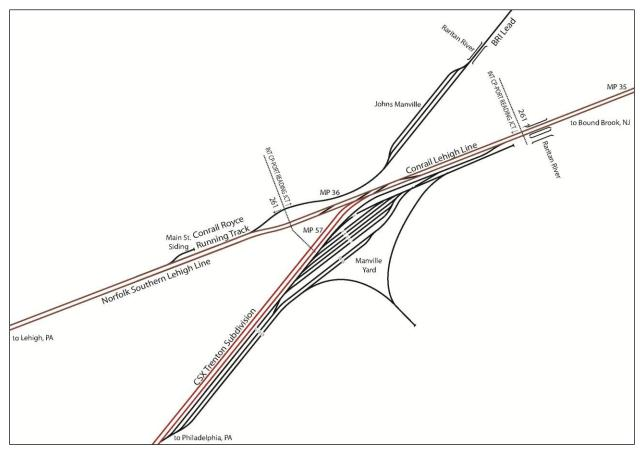
#### Manville Yard

As shown in Figure 24, the area around Manville Yard is the convergence of several rail lines, including the Trenton Line and Lehigh Line. Norfolk Southern has invested in upgrading the Royce Running Track and adding other infrastructure to provide passing sidings between the state line and Manville. Upgrades were also made to eliminate an operations bottleneck and curtail idle emissions by increasing capacity from one track to multiple tracks throughout the length of Port Reading Junction.





Figure 24: Lehigh Line and Manville Yard



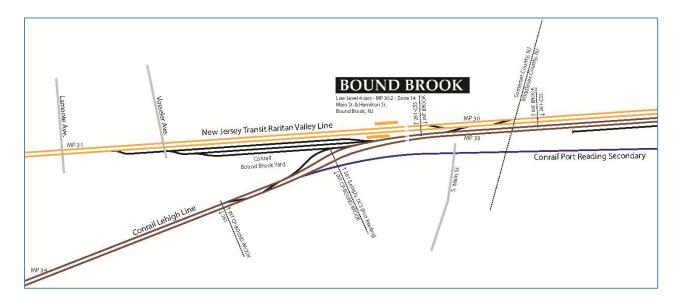
# **Bound Brook**

While there is no current capacity constraint at Bound Brook, there is the opportunity to divert freight traffic onto the Port Reading Secondary going east. A discussion of this option is provided later in the report.





Figure 25: Bound Brook and Port Reading Secondary



It is also important to note that in 2011, there were two major flood events near Bound Brook, as well as prior major flood events in 2004 and 2006. While the railroads have made adjustments since Hurricane Agnes, and their assets are well maintained and well drained, flooding continues to be a concern. Also, there is an abandoned right of way between Bound Brook and Manville that could be reestablished should use of the Port Reading Line increase to levels requiring additional capacity between Manville and Bound Brook.

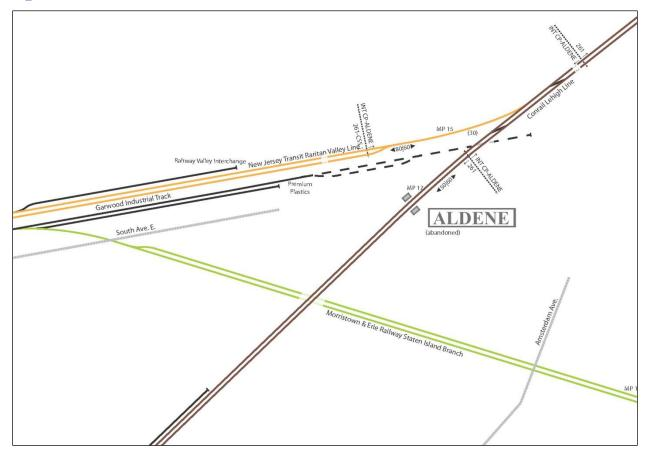
#### CP Aldene to CP Newark

Between CP Aldene and CP Newark, freight and passenger trains share the right of way. While this is a two track railroad, it is operated for much of the time as two single track rail lines since NJ Transit service enters and exits from the north side. The CR Lehigh Line accommodates up to approximately 44 freight trains and 60 passenger trains per day over this segment.





Figure 26: Aldene

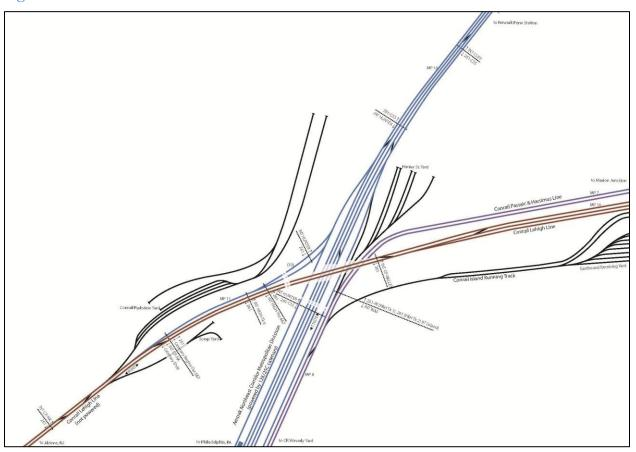


In addition to the shared use of passenger and freight rail traffic on the CR Lehigh Line, local freight traffic, including traffic to and from Parkview Yard, utilize the line. Track configurations on the Lehigh Line in this area also vary considerably, as shown in the figure below. Overall, the volume of trains operating over this segment, coupled with single-track constraints for passenger convergence onto the Lehigh Line at both ends – Aldene and NK – pose particular operating constraints and concern as to the absorption of additional traffic.





Figure 27: Newark



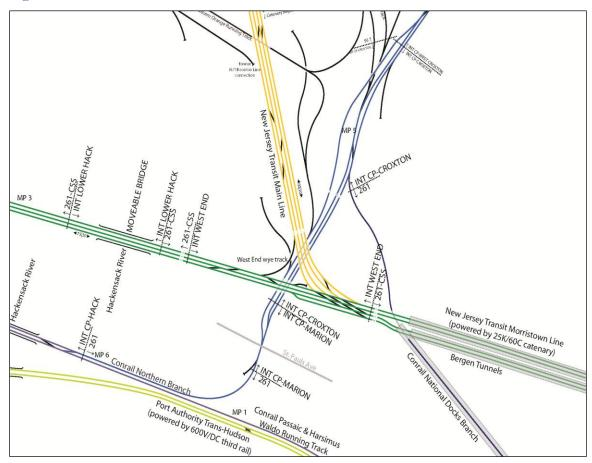
# 5.5.3 Passaic and Harsimus (P&H) Branch

Although a relatively short line segment, the P&H is a major link in the freight network in northern New Jersey. The figure below shows the line in this area, as well as one of the two moveable bridges located on the P&H Line.





Figure 28: P&H near Northern Branch



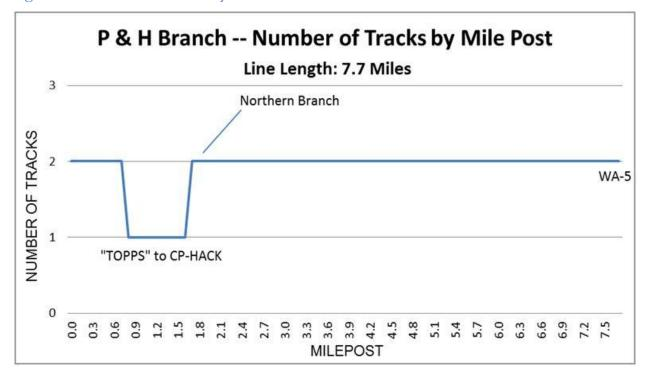
P&H is double-tracked between Waverly Yard and CP-Hack but, effectively, only a single track exists for through freight movements between CP Kearny and CP Hack. The movable bridge is a two-track structure but, for all intents and purposes, the south track is dedicated to the South Kearny intermodal terminal facility when they need to switch trains in and out of the facility.

The remainder is not on the key corridor at this point; it is a connection to CP-Waldo. The figure below shows where the 7.7 mile long P&H Line is single- and double-tracked by milepost marker.



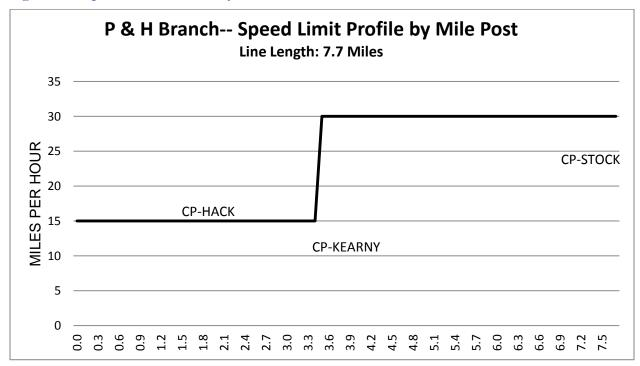


Figure 29: Number of Tracks by Mile Post – P&H Branch



Speeds on the P&H vary from 15 to 30 mph, as shown in Figure 30.

Figure 30: Speed Limit Profile by Mile Post, P&H Branch





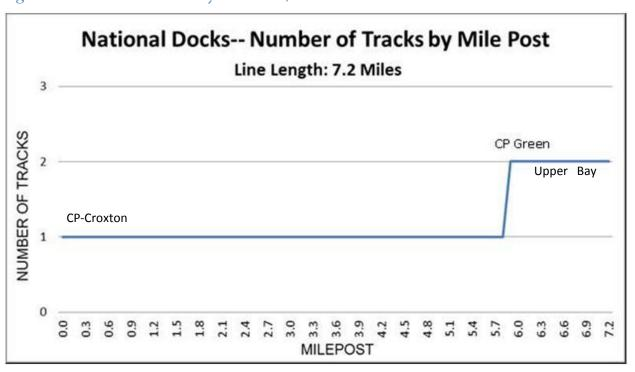


# 5.5.4 National Docks Secondary

The National Docks Secondary is a freight rail line owned by Conrail and primarily used by CSX. It provides access to maritime, industrial, and distribution facilities at Port Jersey and Constable Hook, as well as carfloat operations at Greenville Yard.

The 7.2 mile long rail line segment is mostly single-tracked, except for a roughly one-mile stretch between Upper Bay and CP-Green, as shown in Figure 31. The line travels through both the Bergen and Waldo Tunnels. The State of New Jersey Department of Transportation as part of the Liberty Corridor Project of National and Regional Significance recently completed work to improve vertical clearances on two tunnels on this railroad route between the Port of New York and New Jersey and the CSX mainline serving the United States rail network. The Bergen and Waldo tunnels limited the height of Intermodal container trains to 19 feet, 2 inches. The improvements will now pass industry standard intermodal container trains of 20 feet, 2 inches in height.<sup>35</sup>

Figure 31: Number of Tracks by Mile Post, National Docks



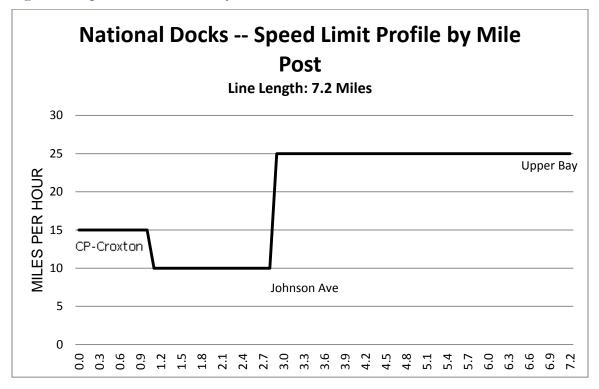
Speed on the line ranges from 10 to 25 mph, with speed on most of the line set at 25 mph as shown in Figure 32 below.

 $<sup>^{35}\,</sup>http://www.state.nj.us/transportation/works/libertycorridor/nationaldocks.shtm$ 





Figure 32: Speed Limit Profile by Mile Post, National Docks



National Docks provides direct access to Greenville Yard from the west, which is planned for redesign. The yard currently houses the Cross Harbor Freight operation, Tropicana, and other merchandise. It historically also hosted auto unloading in the area south of the float operation. Current plans anticipate including intermodal traffic for Global Marine (anticipated at up to a million lifts annually) and the New York City Department of Sanitation generated solid waste from Marine Transfer Stations at Greenville. Close coordination of the various elements will be required to effectively accomplish the proposed growth in traffic at this location.

Figure 33 shows the National Docks rail line, as well as its lack of direct access to Greenville Yard from the north.





Figure 33: Greenville Yard Access



Note: The orange circle in the figure above indicates a constraint point.

The Upper Bay Bridge is a vertical lift bridge spanning the Newark Bay. It is used by trains when they travel along the National Docks Line, as well as being used for yard operations at the east end of Oak Island Yard. All of the moveable bridges in the NJTPA Region are quite old, and their operations impact the ability of freight to travel freely. A discussion of the moveable bridge impact on rail operations in the Region is provided later in this document.

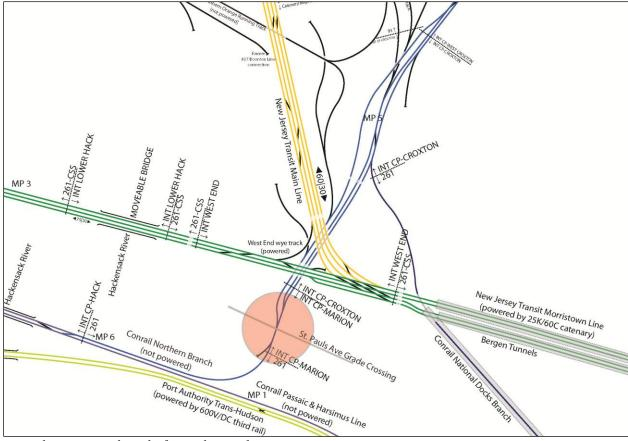




### 5.5.5 Conrail Northern Branch

The CR Northern Branch is owned and operated by the Conrail Shared Assets Organization, and the rail line connects the P&H Branch, the National Docks Line and the River Line. The figure below shows the CR Northern Branch and Marion Junction.

Figure 34: Conrail Northern Branch and Marion Junction



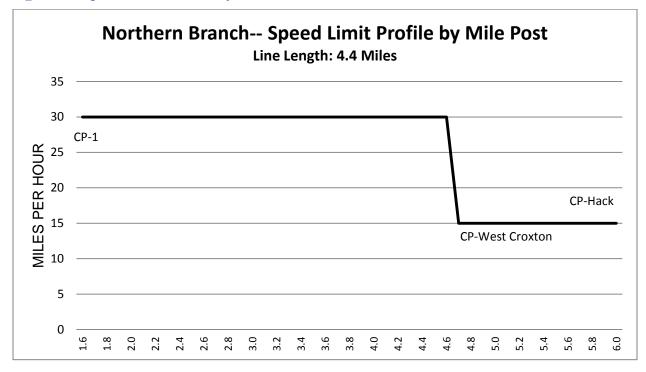
Note: The orange circle in the figure above indicates a constraint point.

As shown in the figure below, speeds range from 15 to 30 mph on the Northern Branch. The maximum allowable speed between CP-Croxton and the moveable bridges crossing the Hackensack River is slower than elsewhere on the line in part because of geometry and in part because of the movable bridges.



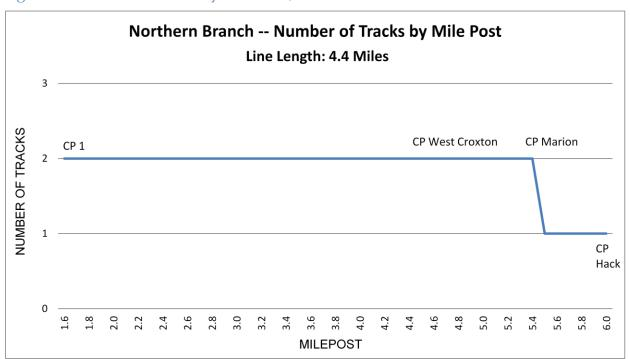


Figure 35: Speed Limit Profile by Mile Post, Northern Branch



Most of the Northern Branch is double-tracked except for the area from CP-Marion to CP-Hack, as shown in Figure 36.

Figure 36: Number of Tracks by Mile Post, Northern Branch





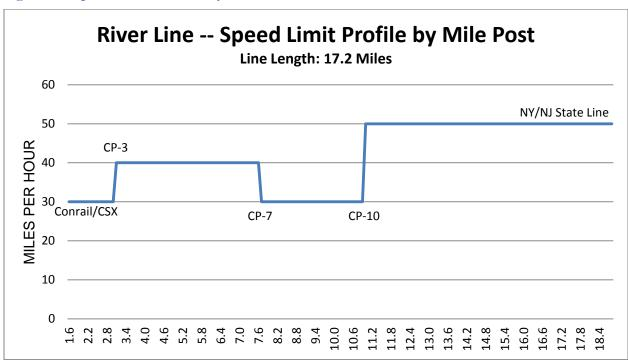


#### 5.5.6 CSX River Line

The portion of the CSX River Line located in the NJTPA Region runs from CP-l, near North Bergen Yard, to the New York/New Jersey border. The CSX River Line extends northward from that point to Selkirk Yard, located outside of Albany, NY, which is a major classification yard in the CSX system.

As shown in the figure below, speeds vary between 30 and 50 mph on the New Jersey segment of this line. Through Teaneck, speeds are limited to 30 mph. Because there are constraints below and at Marion Junction, trains headed southbound on the River Line from Selkirk to Northern New Jersey are often delayed. As a result of these delays, the Teaneck area has community concerns, described later in this report.

Figure 37: Speed Limit Profile by Mile Post, River Line

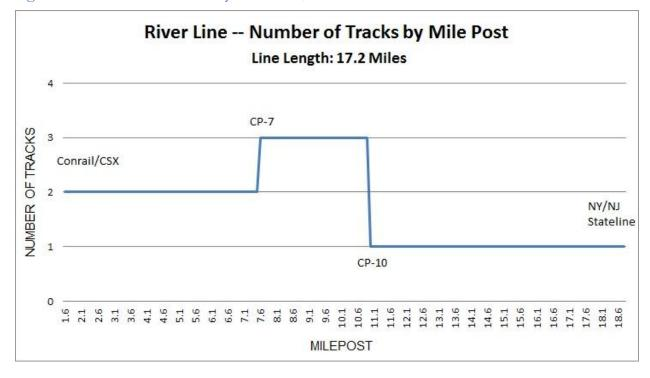


Slightly more than half of the River Line in New Jersey is double- or triple-tracked. From CP-7 to CP-10, the line is triple-tracked. Just north of Teaneck, the rail line is single-tracked, as shown in the figure below.





Figure 38: Number of Tracks by Mile Post, River Line



#### 5.6 Identified Current Constraints

Using the two methodologies described previously, as well as the information collected throughout the study from stakeholders and other experts, current constraint points on the rail lines were identified. They include:

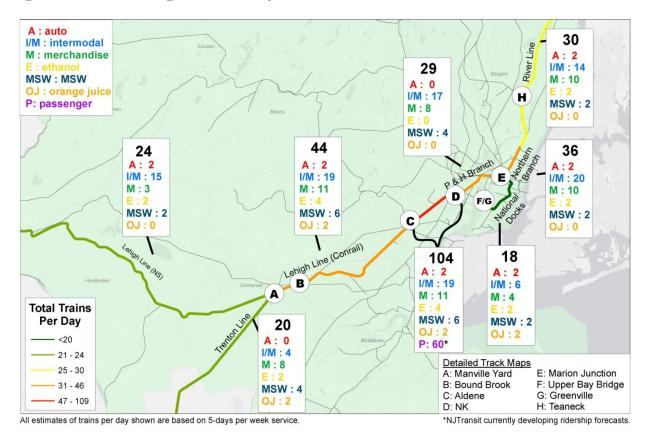
- The Conrail Lehigh Line, in particular, Aldene to Newark
- The Conrail Lehigh Line, Manville Area
- The Marion Junction Area
- The CSX River Line, Teaneck
- The moveable bridges in the Region

With respect to the moveable bridges in the Region, most of these issues discussed relate to the key corridor lines (P&H Line and the National Docks). Certain other moveable bridges should be included as areas of concern, however, as they impact fluidity of rail movements. The key constraint areas listed above are illustrated below in the figure.





Figure 39: Rail Line Segments and Key Constraint Areas, 2012



The following sections describe more completely the identified constraints, the likely reasons for the constraint's existence, and potential ways to mitigate the constraint over time.

Conrail (CR) Lehigh Line, Aldene to NK

The Conrail Lehigh Line includes a shared use segment between Aldene and NK. This segment is a heavily traveled corridor, accommodating up to approximately 44 freight trains and 60 passenger trains per day. There are several areas on the CR Lehigh Line where either physical constraints or significant rail/community interface exist.

Between Aldene and NK, there are two main tracks. While passenger and freight trains can operate on either track when traversing this section of the Lehigh Line, the entry and exit of passenger trains is limited to convergence via single-track connections to the Lehigh Line at both ends. The primary constraints on this line relate to the heavy traffic and shared use aspects of the corridor. Based on the capacity analysis completed by the team and based on the national study and key variables such as signaling type and track configuration, freight volume by 2020 will require 100 percent of the estimated capacity (VCR=1.0). This means that this segment of the Lehigh Line is reaching its capacity to accommodate maintenance and recover from incidents. It is important to note that between Aldene and NK, there is a "fleeting" of trains to account for the weekday morning and afternoon rush hours. Freight trains are limited during these hours, and this limitation has a ripple effect throughout the rail network in the Region.







The line has a wide right of way, however, which could potentially facilitate two separate parallel double-track corridors, (potentially one pair of tracks for passenger trains and one pair of tracks for freight). By separating the different train types, capacity on each segment would be increased.

One potential solution that would provide fluidity for NJ Transit, Conrail, NS and CSX on the Lehigh Line would be accomplished by independent freight and passenger rights-of-way between CP-NK and CP-Aldene. There is also an opportunity to initiate the construction of a third track within the existing corridor, parallel to the existing rail alignment. This potential project would fit within the existing right-of-way and would be completely grade-separated. Completion of this project would mitigate the current restrictions imposed on both rail freight and passenger services, which prevent either service from freely serving their existing and projected customer demands. Based on the AAR-study-based approach utilized by the team to assess capacity, a third track would result in this stretch of the Lehigh Line being able to accommodate the freight volume anticipated beyond 2040.

Conrail (CR) Lehigh Line, Manville Area

The CR Lehigh Line currently accommodates up to 44 through trains per day, primarily intermodal and merchandise trains. Based on both approaches utilized to estimate capacity, freight volume is coming close to exceeding the line's capacity. It is expected that by 2020, volume will exceed the capacity available on the CR Lehigh Line.

In addition to the capacity concerns, grade crossings on this line are not grade separated, which provides some concerns about safety. In fact, just east of Manville at Cedar Avenue, there is a major grade crossing issue as well as flooding issues. This is detailed later in the report.

Just west of Manville, NS has invested in upgrading the Royce Running Track and adding other infrastructure to provide passing sidings between the New Jersey state line and Manville. These improvements address some aspects of the capacity issue, but there are still improvements that could be made to the CR Segment of the Lehigh Line.

At Manville, the Port Reading Junction interlocking is controlled by Conrail. West on the NS Lehigh Line, it is controlled by NS. South of Port Reading Junction, the Trenton Line is controlled by CSX. The convergence of these three dispatching districts is challenging and may contribute to congestion in the area at different times.

#### Marion Junction Area

The general Marion Junction Area is shown in the figure below. Within a short distance there is a convergence of the National Docks and P&H Branch from the south, the Conrail Northern Branch, Croxton Yard, and the Southern Tier from the northeast. In addition, there are several elements in this area that are single-tracked, which further limits the railroads operationally, as documented previously. Other constraints include grade crossings and moveable bridge lifts.





Figure 40: Marion Junction Area

# Marion Junction

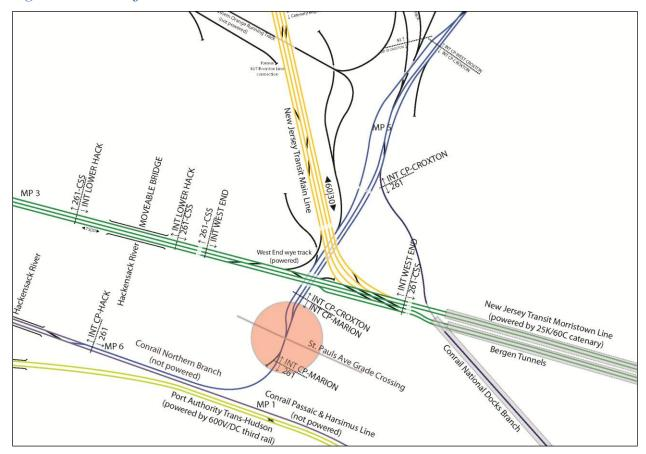






Based on the capacity analysis completed by the team, the P&H and Northern Branch will be approaching their capacity by 2020. As the volume on these lines continues to increase over time, conditions at Marion Junction are likely to worsen.

Figure 41: Marion Junction



## CSX River Line, Teaneck

CSX operates about 2.6 miles of its River Line in Teaneck Township. That portion of the River Line is grade separated and has two tracks with a passing siding track. Train congestion issues have historically manifested themselves in Teaneck, as trains may be held in this area for several reasons. First, they may be required to wait for space to enter into the rail yards to the south. Second, trains may be held in Teaneck waiting for a slot to enter onto the single-track River Line going to Selkirk, New York. Noise from the resultant train idling negatively impacts residential communities adjoining the trackage in Teaneck. There are also concerns over the security of trains and their cargos. These concerns have been raised to CSX and elected officials. There is room in the rail ROW to add a second track to the River Line to help alleviate this problem. However, CSX does not have a funded project to add capacity in Bergen County at this time.







Thirty trains per day use the River Line currently and slightly more than half of the rail line's length in New Jersey is double-tracked. The capacity analyses suggest that capacity will be reached in the 2020 or 2030 timeframe.

CSX has increased capacity on the River Line north of Teaneck and has put in passing sidings, as well as other improvements, to increase the fluidity. Despite these improvements, however, there are still community concerns related to rail operations in this area of the NJTPA Region.

## Moveable Bridges

As highlighted earlier, there are numerous moveable bridges located in the NJTPA Region. The Upper Bay Bridge is a vertical lift bridge spanning the Newark Bay in northeastern New Jersey. It was built between 1928 and 1930. "Point No Point" and "Hack" are two other moveable bridges that carry freight rail in the NJTPA Region, both of which are also aging. A complete listing of the moveable bridges located in North Jersey is provided later in this report. Bridge openings constrain capacity on the entire rail line. For example, when the moveable bridges on the P&H Line open, the entire P&H is shut down. In addition, Upper Bay Bridge is on the National Docks. Because of the bridge's location, its opening impacts switching in and out of the Oak Island Yard Complex and the facility becomes very inefficient further effecting train movements throughout the area.

Ideally, the bridges would be replaced. This solution would be logistically and financially challenging, however. It would mean the effective closure of the P&H, and have a major impact on Norfolk Southern's ability to get to Croxton Yard, which is their major rail yard in North Jersey.

# 5.7 Freight Rail Traffic Growth and Future Constraints

As described previously, there are a number of trends that have the potential to impact the Region's Rail Network significantly in both the near- and longer-term. The study estimates that total freight tonnage for the NJTPA Region will increase from 662.7 million tons in 2007 to 745.8 million tons in 2020. Total tonnage is expected to reach 936.4 million tons by 2040. Overall freight tonnage flowing through the Region is expected to increase 41 percent during the period from 2007 to 2040, with rail tonnage expected to increase from 45.6 million tons in 2007 to 59.7 million tons by 2040.

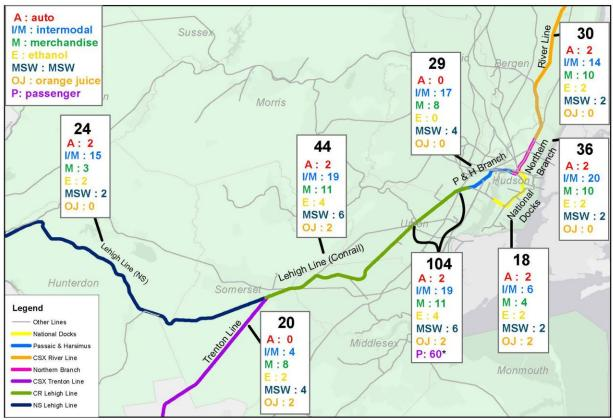
Available capacity on all the rail lines included in the NJTPA analysis is projected to decrease through 2040. Train volumes on the NS Lehigh Line are expected to more than double by 2040, and the Northern Branch is expected to increase the number of trains it accommodates by more than 90 percent during that same time period. The other lines and line segments included in the study are projected to increase train volume by 70 to 90 percent within the next 30 years. The following figures show the projected freight rail traffic on the key corridor lines in the NJTPA Region currently, in 2020, in 2030, and 2040.





Figure 42: Volume of Rail Traffic on the Key Corridor Lines in the NJTPA Region – 2012

# Traffic Densities: 2012



All estimates of trains per day shown are based on 5-days per week service. Train estimates include only road, not local or yard, train data.

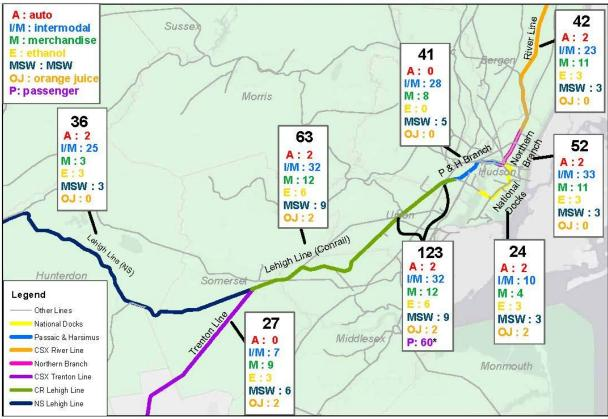
\*NJTransit currently developing ridership forecasts.





Figure 43: Estimated Volume of Rail Traffic on the Key Corridor Lines in the NJTPA Region – 2020

# Unconstrained Estimated Traffic Densities: 2020



All estimates of trains per day shown are based on 5-days per week service. Train estimates include only road, not local or yard, train data.

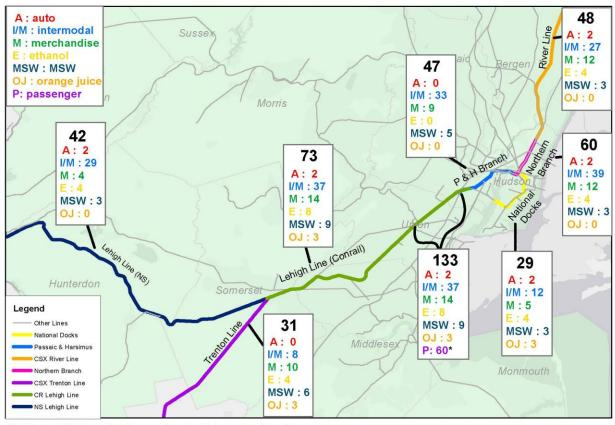
\*NJTransit currently developing ridership forecasts.





Figure 44: Estimated Freight Volume of Rail Traffic on the Key Corridor Lines in the NJTPA Region – 2030

# Unconstrained Estimated Traffic Densities: 2030



All estimates of trains per day shown are based on 5-days per week service. Train estimates include only road, not local or yard, train data.

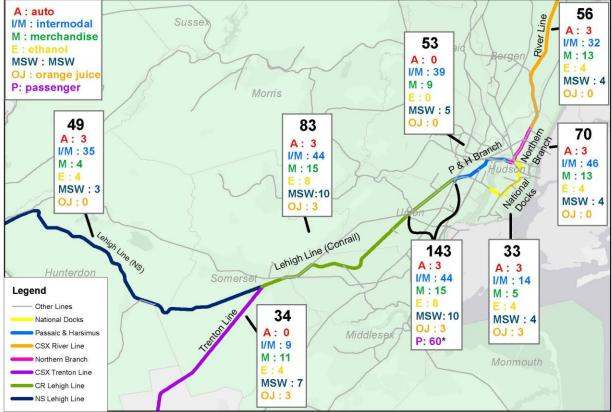
\*NJTransit currently developing ridership forecasts.





Figure 45: Estimated Freight Rail Traffic in the NJTPA Region – 2040

# Unconstrained Estimated Traffic Densities: 2040



All estimates of trains per day shown are based on 5-days per week service. Train estimates include only road, not local or yard, train data.

\*NJTransit currently developing ridership forecasts.

# 5.7.1 Land Bridge and Panama Canal

In addition to the freight growth trends described above, other developments related to freight are also likely to impact the NJTPA Region's Rail Network. Both the land bridge and Panama Canal dynamics are changing.

During the 1990's, significant levels of freight rail traffic traveled from the West coast to the East coast of the United States via the land bridge. For example, a significant amount of freight traffic to the northeast United States from Asia arrived via the Port of Long Beach and was shipped by rail to the east coast. More recently, land bridge usage has decreased. More than one-third of containers currently imported through the Port of NY & NJ arrive via all-water routes directly from China and Hong Kong. It is expected that this decline in land bridge use will continue.

With improvements to the Panama Canal, deeper draft and taller marine vessels will be accommodated and some east coast ports, such as Miami, Jacksonville, Savannah, Charleston and Norfolk are expecting increased port traffic once the Panama Canal improvements are





complete. As a backdrop to this, carriers are also looking to expand their services from Asia to the U.S. East Coast via the Suez Canal.

A future increase in all-water containers could further reduce the number of NS and CSX land bridge trains, but have other impacts on freight rail in the Region. For example, there could be more short-haul rail services required to move containers from PANYNJ to inland destinations, such as Harrisburg, Pittsburgh, Buffalo and even points in New Jersey such as the Raritan Center. While the magnitude of these changes on the Region may be uncertain, the manner in which freight flows internationally and domestically is very likely to be altered.

# 5.7.2 Projected Constraints by Line Segment

Based on the trends described above, as well as meetings with the railroads and various stakeholders, interviews, and the capacity analysis, the HDR Team has identified several areas where constraints or other issues are likely to occur in the future due to continued freight rail traffic growth.

#### **CSX Trenton Line**

The CSX Trenton Line is impacted by activities at Port Reading Junction, which is where the NS Lehigh Line, the CSX Trenton Line and the CR Lehigh Line converge. Additionally, three miles to the east at CP- Bound Brook, the Port Reading Line connects with the CR Lehigh Line. Activities at Port Reading Junction and Bound Brook will continue to impact Manville and the CSX Trenton Line. Most of the Trenton Line is single-tracked and is expected to be approaching capacity by 2040.

In addition to the single-track limitations of this line, train dispatching is a challenge. For example, there is no holding point for a train on CSX in the West Trenton area, and there is no CSX control on the portion of the line that is subject to SEPTA dispatching. This means that CSX trains traversing New Jersey on the Trenton Line have to do so very quickly.

The Trenton Line is also impacted by growth in other regions. For example, the Philadelphia region is expected to generate expanded intermodal traffic; this will impact the CR Trenton Line out of Philadelphia. Within the NJTPA Region, it is also expected that some of the larger industrial developments being proposed near the Trenton Line will demand more freight rail services, further impacting the ability of this line to handle increased freight capacity.

Fortunately, a key solution to the capacity constraints on this line is now funded and may help handle volume in the future. With combined CSX and federal funding, 13,000 feet of additional track is being built in Manville and Hillsborough Townships.

## Conrail (CR) Lehigh Line, CP Aldene to CP Newark

The issues described in the current constraints section are relevant to the future of this area of the Lehigh Line as well, and our capacity analysis for the Aldene to Newark segment suggests that this segment is nearing capacity at its current levels of traffic (freight and passenger). This finding is supported by longer term trends that are likely to impact this rail line. For example, it is expected that the demand for commuter traffic from Aldene to Newark will continue to grow, further constraining the CR Lehigh Line.

A second factor affecting growth on this stretch of the line is the NS Crescent Corridor. This corridor runs from Atlanta through several southern states until it turns north and parallels



# The Rail Freight Capacity and Needs Assessment to Year 2040



Interstate-81 and Interstate-84. The Crescent Corridor is a marketing initiative that specifically targets truck traffic moving north/south on the I-81 corridor. It is expected that freight rail traffic will continue to grow in this corridor. It is likely that NS will be able to draw a percentage of this traffic from truck to rail. A presentation by Norfolk Southern to the NJTPA FIC in 2010 indicated that the Crescent Corridor would likely add one pair of trains per day in New Jersey. This increased rail traffic would travel on the both the NS and CR Lehigh Line into Northern New Jersey, further affecting the line's capacity.

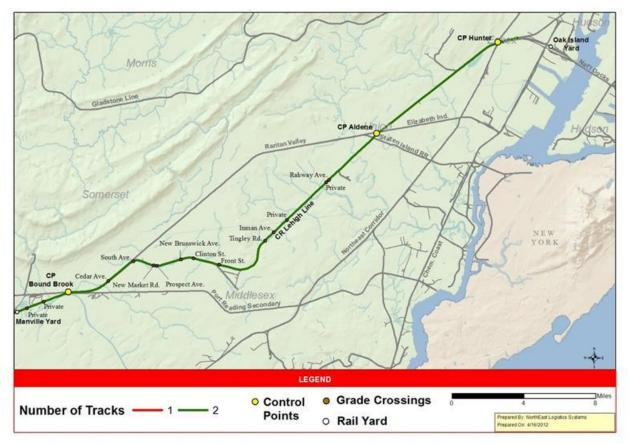
# Conrail (CR) Lehigh Line, Manville Area

The line is able to handle the freight rail traffic to date, due to creative and efficient train dispatching, fleeting of trains, and other operational measures. As detailed previously, the CR Lehigh Line is close to reaching capacity and is expected to become more capacity constrained. This will continue to impact Manville and all freight rail traffic from Manville north. In addition to the improvements that NS has made in the area, completing the double-tracking between Port Reading Junction and Sunnymeade grade crossing on the CSX Trenton Line would help with capacity. Finally, consideration should be given to using the Port Reading Secondary as an alternative to the Lehigh Line. In addition to helping mitigate capacity concerns in the Manville area, the use of the Port Reading Secondary to access points along the Chemical Coast Secondary may also help with the capacity constraints in the Oak Island/Port Newark segment of the Chemical Coast Secondary, which is a critical operating location that suffers from congestion.





Figure 46: CR Lehigh Line



#### Northern Branch, Marion Junction Area

This area will continue to become more constrained as freight rail traffic into and through the Region continues to increase. The Northern Branch is expected to be at capacity by 2020. This is particularly relevant for freight traveling to or from Croxton Yard. If Norfolk Southern line capacity on the Lehigh Line were to be consumed with traffic terminating at the port or at Oak Island Yard, the severity of the issue at and near Marion Junction would diminish, but the area will continue to be problematic for NS Croxton Traffic and CSX River Line traffic.

# National Docks Line, Green to Upper Bay

The Port Authority of New York and New Jersey is planning expansion and restructuring of the Greenville Yard complex to develop a major intermodal facility. The redesigned Greenville facility is anticipated to encompass four functions: the current car float operation of NYNJ Railroad (a subsidiary of PANYNJ), the Tropicana operation, the proposed Intermodal Container Transfer Facility and proposed Municipal Solid Waste operations.

While the specific details related to proposed rail growth and this project are still being developed, the proposed traffic growth at Greenville will directly impact the National Docks Line. The lack of a northward connection between National Docks and Greenville will be a significant issue in the future as well.



# The Rail Freight Capacity and Needs Assessment to Year 2040



Based on current train traffic, the line is below capacity and will remain so through 2040, based on freight rail volume projections completed as part of this study. The Intermodal Container Transfer Facility (ICTF) at Greenville Yard is expected to generate up to 250,000 lifts per year once upgrades are complete. Other facilities, such as the Cross Harbor Freight, and the MSW, can be expected to add to this as they are completed.

# CSX River Line, Teaneck

The constraints near Marion Junction are expected to continue to be a concern for operations on the CSX River Line in Teaneck, and the single tracks of P&H and National Docks mean that train movements are restricted to some extent. The environmental and community concerns articulated in the current constraints section of this report will continue to be an issue in the future.

# 5.8 Congestion and Capacity Issues at Rail Yards

Line segments on the key corridors are only one aspect of a corridor constraint analysis. Rail yards can also be constrained and unable to handle growing demand. Several yards in particular were identified by the HDR Team as potentially constrained, based on stakeholder interviews, TAC member input, and the AAR-study-based capacity analysis conducted for each of the relevant rail lines. These yards are located near the PANYNJ facilities as shown in Figure 47. Greenville, Kearny, Oak Island, and Croxton Yards are the four rail yards identified by the HDR Team as of the greatest concern with respect to capacity. This section discusses each of those rail yards.





Figure 47: Port of New York and New Jersey Area Rail Facilities



Source: Port Authority of New York and New Jersey

#### 5.8.1 Greenville Yard

Greenville Yard is a 27-acre terminal on the New Jersey waterfront. It is served by the New York New Jersey Rail and Conrail, and it connects directly with CR, NS, CSX and the National Rail System. At this facility, railroad cars are moved on specialized rail barges (carfloats) across the harbor.

The Federal Highway Administration (FHWA) and the Port Authority of New York and New Jersey (PANYNJ) are preparing a National Environmental Policy Act Tier I Environmental Impact Statement (EIS) to evaluate alternatives to improve the movement of goods in the Region by enhancing the transportation of freight across New York Harbor. There is concern that continuing to rely heavily on trucking for freight transportation is not in the Region's best interest, and both FHWA and the Port are looking toward rail and water transportation options to handle some of the Region's anticipated freight growth.





Expansion and reconfiguration of Greenville Yard is expected to improve the facility's ability to provide both rail and barge transportation, but the level of this growth is uncertain. If freight growth meets projections, however, there is a risk of congestion and capacity constraints at the Greenville Yard. At current train traffic levels, the capacity analysis suggests that the National Docks would approach capacity by 2040 (VCR=0.9). Capacity is not expected to be exceeded, however, based on the findings of both estimation approaches. If, however, freight flows increase significantly due to the Greenville Yard redesign, the ability of the National Docks Branch to assume additional capacity would be less certain.

## 5.8.2 Kearny Yard

Kearny Yard is predominantly a domestic intermodal yard, although 30 to 40 percent of traffic is international, trucked to the yard from various facilities in the area. The biggest constraint for Kearny is that there is a single-track running east out of the yard. Simply changing the configuration to double-track, however, will not fully resolve this constraint because rail traffic can also be held up by the Hack drawbridge over the Hackensack River on the southern side of Kearny Yard. The drawbridge is old and operationally unreliable at times, which means that simply double-tracking the rail does not ensure that the flow of traffic into and out of Kearny Yard will be optimized. It should also be noted that even if replaced, this bridge would still need to open for river traffic, further impacting line capacity.

## 5.8.3 Oak Island Yard Complex

Oak Island is the major carload freight yard serving the North Jersey Region. It is operated by Conrail as part of the CSAO. The facility includes a classification yard, engine house, auto unloading terminal, and maintenance facilities. It has ten receiving tracks, 30 classification tracks and nine departure tracks.

Located north of Port Newark-Elizabeth Marine Terminal, Oak Island Yard has a capacity of approximately 2,500 cars. On a typical day, there are approximately 800 to 900 cars in the yard, which represents approximately 30 to 35 percent of the "static" capacity of the Yard. At 30-35 percent of the static capacity, Conrail considers the Yard to be fluid. If they were to approach a 40 to 45 percent factor, they would be at capacity. The other yards in the area (e.g., Bayway, Port Newark and Port Reading) also impact Oak Island if they get backed up with customer traffic. When Oak Island exceeds the 40 percent factor, it is typically due to back-ups at those other three yards.

The Oak Island Complex is a major crossroads for rail lines, in addition to being the biggest carload yard in the Region. The CR Lehigh, National Docks, River and Northern Branch Lines, as well as the Chemical Coast Line are all impacted by the Oak Island Complex. As a result, capacity is constrained in the complex currently, and it is anticipated that it will become more so over time. There are options for addressing the increased capacity at Oak Island. One proposal for improving flexibility and fluidity is construction of the "Waverly Loop." This connection would fly under the Lehigh Line where the P&H Branch parallels the NEC and then swing eastward to enable a progressive connection from the River Line and Northern Branch to Greenville and the Chemical Coast Line.





#### 5.8.4 Croxton Yard

Croxton Yard, also known as North Jersey Intermodal Terminal, is a NS full-service terminal designed specifically for double-stack service. It is a domestic intermodal facility, a transload facility and a freight yard servicing the Region. The end of Croxton Yard is located right at Marion Junction, which is the connection of numerous rail lines in the Region and impacted by activity at the yard. As freight rail increases in the Region, it is expected that capacity at Croxton will also be impacted.

Croxton is operating at approximately 50 percent capacity; they could likely handle nearly double the train volume with their existing infrastructure. Additionally, NS has additional land that is available if expansion of the yard was required.

In addition to physically expanding the facility, NS could also respond to increased train traffic by making some operational adjustments. For example, the facility is not currently operating 24 hours per day, seven days per week. NS could consider adding a shift to handle the increased train traffic, if warranted. A second operational adjustment would be to change the timing of the train switches within the yard.

# 5.9 Grade Crossing Issues

Rail Highway grade crossings are a primary interface between the railroad and the public. Impacts on highway traffic, emergency responders, noise and safety, are considerations that must be factored into any assessment of rail traffic increases.

As rail, vehicle and pedestrian traffic increases near grade crossings, the potential for conflicts between these modes also increases. This can result in a desire by communities to restrict train operations in any way that may mitigate the conflict. Any solution that entails changes to rail operations would impact the ability of the rail line to maximize capacity. The preferred solution to minimizing or mitigating conflicts at grade crossings is to monitor the conditions as vehicle or freight rail traffic grows over time and address the situation with the appropriate warning system or infrastructure improvement.

On the key corridor lines in this study, there are a number of grade crossings that should be highlighted as areas of concern. Based on previously completed studies, team knowledge, vehicle and train traffic forecasts, and other data, the team identified certain grade crossings that warrant consideration as rail traffic increases.

# 5.9.1 Evaluation Approach

The NJTPA has previously studied grade crossings in the Region and identified those crossings where interface issues are most significant. This evaluation process led to the ranking of grade crossings in the Region and problem statements were developed for the top five ranked crossings.

Along with other factors, previous studies have included a hazard index in their assessment. NJDOT uses the formula HI = V \* T \* Pf, where V is the Average Daily Traffic (ADT) of the roadway, T is the number of trains per day, and Pf is a factor based on the protection devices used, such that 0.1 is for automatic gates, 0.6 is for flashing lights, and 1.0 for signs only. It is

 $<sup>^{36}</sup>$  A train switch refers to the switching movements of a locomotive for the purpose of placing cars on tracks, making up trains for departure, etc.





important to note, however, that the HI is not the only measure used by NJDOT to rank crossings. Hazard indices in the state fall into ranges: 0-14,999 (Score=1); 15,000-24,999 (Score=2); 25,000-39,999 (Score=3); 40,000-59,999 (Score=4); 60,000 or greater (Score=5). While a hazard index is useful, it does not necessarily predict crash frequency or take into consideration other issues; for example, sight distance, humped crossings, school buses.

Four of the top five grade crossings identified in the NJTPA study are located on the key corridor lines: Inman Avenue; Cedar Avenue; Old Hook Road; and Route 601. Among the top ten grade crossings ranked in the report, all but one is located on a key corridor line.

As a starting point for evaluating grade crossings from a capacity perspective, the HDR Team focused on the grade crossings identified in the study as among the ten most highly ranked. In addition, two other crossings were added based on site visits and HDR Team expertise related to other grade crossing projects. Ten grade crossings were identified as particularly important to consider as part of this capacity study:

# **CSX** Trenton Line

• Route 601

# Lehigh Line

- Inman Avenue
- Cedar Avenue
- Rahway Avenue

#### Conrail Northern Branch

• St. Paul's Avenue

## **CSX** River Line

- River Street 69th Street
- Old Hook Road
- New Bridge Road
- West Clinton Avenue
- West Fort Lee Road
- Durie Avenue

For each of the grade crossings listed above, vehicle and freight rail traffic growth projections were examined, along with other factors that may impact the ability of the key corridor lines to accommodate the anticipated freight volume increases. The results of the evaluation are provided below. Additionally, potential strategies for mitigating conflict at these grade crossings are proposed.





#### 5.9.2 CSX Trenton Line

This single-track line was originally built with two main tracks (four in many locations) and crosses five public roads at grade within Somerset County. The maximum authorized speed is 50 miles per hour (mph), but there is a 30 mph temporary speed restriction underneath Camp Meeting Road at Skillman where the railroad was undercut several years ago to accommodate doublestack shipments of intermodal traffic.<sup>37</sup> Route 601 is impacted by this speed restriction and is the only crossing highlighted by the study team on the Trenton Line.

#### Route 601

Route 601 is a north-south arterial that connects several small towns in southern Somerset County near the border of Somerset County and Mercer County. These towns include Belle Meade, Plainville, Dutchtown, Skillman, and Blawenburg. The Route 601/West Trenton Rail Line crossing is situated about 1.5 miles west of Route 206. The crossing site is located within a low density development area surrounded by open space. Total closure time for this crossing is 54 minutes 53 seconds daily.

Rail traffic through this crossing is expected to grow by 14 trains between 2012 and 2040; from 20 trains in 2012 to 34 trains by 2040. Vehicular traffic using this grade crossing is also expected to increase. The NJTPA traffic data suggests that morning traffic may decrease, but midday to night-time traffic will increase between 19 and 71 percent by 2035, depending on time of day.

A key concern associated with this crossing is that the roadway crosses the tracks at a severe angle. The angle of the road in relationship to the rail results in significant line of sight issues for drivers approaching the crossing. In addition, there are also community concerns regarding train horns. It should be noted that in response to these issues, NJDOT has ordered the installation of four-quadrant gates to account for the severe angle of the crossing. This improvement could be used as a first step in establishing a quiet zone at this crossing, if the community decides to pursue this action. Somerset County has prepared plans to install a median barrier that will allow for the implementation of a Quiet Zone at this location. Once CSX has installed the four quadrant gates at this location, the County will proceed with construction of the median barrier.

Based on the Federal Railroad Administration Guidelines included in the Railroad-Highway Grade Crossing Handbook, this crossing has an FRA Hazard Index of 11,478. Hazard Indices for all crossings in the Grade Crossing Study ranged from a value of 1,500 to 80,000.

# 5.9.3 Lehigh Line

The Lehigh Line is operated by NS west of Port Reading Junction, where the CSX Trenton Subdivision connects. From Port Reading Junction east, the line is operated by Conrail. The NS portion of the line is effectively single-tracked with passing sidings, including the Royce Running Track immediately west of Port Reading Junction.

Train volume on the CR Lehigh Line is expected to increase by 20 daily trains by 2020, resulting in the line being "over capacity." The NS Lehigh Line is anticipated to increase by 12 daily trains

 $<sup>^{\</sup>rm 37}$  "Freight Rail Grade Crossing Assessment Study," prepared by Jacobs Engineering for NJTPA.





by 2020. The team has identified three rail highway grade crossings on the Lehigh Line that warrant specific focus as a result of rail traffic increases.

#### Inman Avenue

Inman Avenue is an east-west arterial in Edison that runs parallel to and near the border between Middlesex County and Union County. The Avenue runs through the town's residential areas, and it intersects two major north-south routes, Old Raritan Road in North Edison to the west and State Route 27 in Perth Amboy and Rahway to the east.

This grade crossing received the highest score in the "Freight Rail Grade Crossing Assessment Study" conducted for the NJTPA, which ranked grade crossings in terms of the need to further investigate the crossing and potentially upgrade it. Its FRA Hazard Index is 22,000. This crossing was examined several years ago by NJDOT with regard to the feasibility of grade separation, and a quiet zone was recently established.

Inman Avenue crosses the railroad at a 60 degree angle, again impacting line of sight issues for drivers. In addition, there are several schools located in the vicinity of this at-grade crossing, which raises concerns for both foot traffic and roadway traffic. During the period 1997 to 2007, there were three crashes at this crossing.

Daily closure time at the crossing was measured at 1 hour, 33 minutes during the NJTPA Grade Crossing Study. Based on the traffic density analysis conducted for this study, it is estimated that the unconstrained level of rail traffic on this line will increase from 44 trains per day in 2012 to as many as 80 by 2040, further increasing the level of vehicular delay.

#### Cedar Avenue

Both the Lehigh Line and NJ TRANSIT's Raritan Valley Line cross Cedar Avenue in close proximity to each other. When one or the other line blocks the roadway (or one, then the other) the impacts can result in trapping traffic between the crossings. Further, there is a railroad equipment detector on the Lehigh Line. Trains that utilize the Lehigh Line and activate the detector in the Borough of Middlesex are required to stop, and the train crew must inspect their train before continuing. In those instances, when the stopped train blocks Cedar Avenue, the crossing can be impacted for extended periods of time while the inspection is occurring.

Cedar Avenue is an extension of Possumtown Road. It provides residents living north and west of Victor Crowell Park and the Lehigh Line tracks with direct access to Interstate 287, as well as to the surrounding street network. It also connects with Lincoln Boulevard, which is a major arterial running close to and parallel with the Lehigh Line corridor through several towns. Commercial and industrial uses are concentrated in the area.

There are intersections near the crossing on both sides of the Lehigh Line, and a major arterial road runs in close proximity to the crossing. From 1997 through 2007, there was one crash at this site. Vehicular traffic is estimated to increase on Cedar Avenue by eight to 15 percent by 2035, depending on time of day. Total duration of delay each day, as measured during the NJTPA Grade Crossing Study, was 2 hours 21 minutes. Based on the traffic density analysis conducted as part of this study, total trains utilizing the two lines at this crossing could increase by as much as 50 percent, with attendant increases in vehicular delay approaching 3 hours 30 minutes.







The crossing's FRA Hazard Index of 80,000 was the highest calculated in the Grade Crossing Study. A hazard index ranks crossings in relative terms (the higher the calculated index, the more hazardous the crossing). Factors that are incorporated into the hazard index include annual average daily traffic, average daily train traffic, and a protection factor.<sup>38</sup>

The State of New Jersey has identified this crossing as one where grade separation is recommended to mitigate the issues associated with Cedar Avenue. The NJTPA's grade crossing study also suggested elevating both the CR and NJ Transit lines through Middlesex.<sup>39</sup>

# Rahway Avenue

Rahway Avenue crosses the Lehigh Line in a suburban area in Clark Township in Union County. In close proximity to the grade crossing is a mix of industrial, commercial and residential uses, as well as some open space. Rahway Avenue is part of an east-west arterial and also provides access to and across the Garden State Parkway.

Rahway Avenue has a posted speed limit of 25 mph in the vicinity of the railroad. Although there are no traffic signals located at the crossing, there are passive and active traffic control devices present to warn vehicle drivers of oncoming rail traffic. The crossing location is illuminated with a yard light, but sidewalks and gates for pedestrians are not available.

#### 5.9.4 Conrail Northern Branch

Only one grade crossing on the Northern Branch is discussed, St. Paul.

#### St. Pauls Ave

This at-grade crossing is beneath the Pulaski Skyway and is a heavily traversed industrial area. It is located on a rail line that connects CP Croxton to the P&H Branch via Marion Junction. This segment is expected to see growth in rail traffic under current operating plans and may see additional increases in rail traffic due to possible routing changes. Rail traffic on the single-tracked Northern Branch is expected to grow to 52 trains per day by 2020 and reach 70 trains by 2040. The possibility of construction of a Waverly Loop to support Greenville intermodal traffic would further increase rail traffic on this crossing. Due to the slow speeds and long train lengths, the crossing can be occupied for an extended period. An engineering evaluation may be prudent to determine if a grade separation should be considered.

While auto traffic was low when this crossing was studied, recent improvements as a result of the NJDOT Tonnelle Avenue and Witt Penn Bridge projects have modified the ramp configuration.

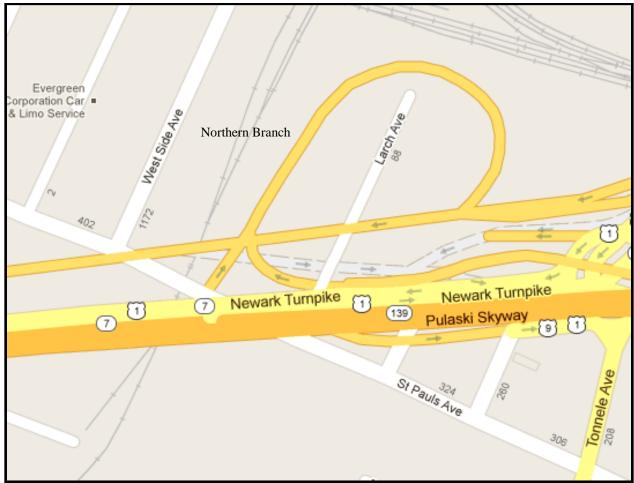
<sup>38</sup> http://safety.fhwa.dot.gov/xings/com\_roaduser/07010/appenf.htm

<sup>&</sup>lt;sup>39</sup> NJTPA, "Freight Rail Grade Crossing Assessment Study, Appendix B – Description of Grade Crossings," page B-15.





Figure 48: Roadway Network in Area of St. Paul's Ave



Currently, some CSX traffic from the north diverts at CP Croxton to the National Docks Branch. Due to a trackage constraint entering Greenville yard from the National Docks that negates a progressive move, CSX is evaluating a new route utilizing a to-be-constructed 'Waverly Loop" that would reroute Greenville-bound traffic to run via the P&H Branch.

As noted above, the possibility of construction of a Waverly Loop to support Greenville intermodal traffic would further increase rail traffic on this crossing due to the slow speeds and long train lengths, the crossing can be occupied for an extended period. Total delay at this crossing is currently 2 hours 41 minutes each day. The FRA Hazard Index for this crossing is 26,400.

Since this at-grade crossing is located immediately beneath the Pulaski Skyway, there are physical limitations as to the improvements that can be made. A new access ramp is currently under construction at this location. It is uncertain as to whether the construction of the new access ramp will result in increased vehicular traffic or whether there are options to bypass the crossing. Current conditions support further analysis.

An obvious consideration to address the conflicts would be to construct a grade separation. On site visits question the feasibility of a grade separation at this location due to the grades and the





overhead constraints imposed by the Pulaski Skyway. Similarly, specific forecasts of expected crossing volumes resulting from double tracking or rerouting should be considered.

#### 5.9.5 CSX River Line

Eight miles of the 17.2 mile long River Line is single-track and it is expected that volumes on this line will increase to 42 trains by 2020 and 56 by 2040. Train traffic along the line is constrained by a number of factors including, track maintenance, congestion caused by a lack of line capacity on CSAO and marine traffic at moveable bridges. The grade crossings of concern to the study team include: River Street – 69<sup>th</sup> Street, Old Hook Road, New Bridge Road, West Clinton Avenue, West Fort Lee Road and Durie Avenue.

# River Street - 69th Street

River Street-69<sup>th</sup> Street is a major crossing with a significant amount of vehicular traffic. By 2035, it is expected that vehicular traffic using this grade crossing may increase between 34 and 38 percent, according to the NJTPA traffic data. 69th Street is an east-west, two-way cross street that connects Westside Avenue to JFK Boulevard. In between, it intersects Tonnelle Avenue and crosses at-grade several railroad tracks within the River Line corridor.

69<sup>th</sup> Street runs through an industrial area and carries high volumes of truck traffic. There are six track alignments, including two main line tracks, running across 69th Street. There is also a busy signalized intersection located 400 feet west of the crossing, and truck volumes are high on 69th Street in the vicinity of the crossing.

There are multiple crossings at the north end of North Bergen Yard, and the adjacent CSX main line and adjacent NYS&W mean this crossing is located in an operationally complex area. There are many rail movements at varying speeds and configurations, also impacting this grade crossing. Due to the factors summarized above, the HDR Team supports plans to separate this grade crossing and construction is currently underway to do so.

### Old Hook Road

Old Hook Road is an east-west route running between Knickerbocker Road and Kinderkamack Road. It is part of the County Route 502 corridor that serves as a major east-west arterial route in northeastern Bergen County providing connections with US 9W near the Hudson River, the Garden State Parkway (Exit 168), SR 17, and Schraalenburgh Road. The road generally traverses suburban residential areas and is heavily traveled by both automobiles and trucks. During the period 1997 to 2007, there was one crash. However, the FRA Hazard index for Old Hook Road crossing was 60,000.

At this crossing, sight lines are obstructed. Traffic is heavy in the vicinity of Old Hook Road and the Schraalenburgh Road intersection. Traffic on this road is not expected to change significantly by 2035; morning traffic is estimated to increase by eight percent, but midday traffic is expected to decrease slightly. Current delay related to this crossing is 1 hour 3 minutes daily.

With respect to freight volumes on the CSX River Line, it is expected that the current 30 trains daily has the potential to increase to 56 by 2040, with attendant increases in vehicular delay.





## New Bridge Road

New Bridge Road is an important east-west arterial running through the southern portion of Bergenfield. It is located in the single track segment of the River Line, just north of CP 10 where the three-track segment ends. The road is an active corridor, particularly for trucks because it travels through an intensively developed commercial zone. New Bridge Road is the first grade crossing where the track goes from single track in the north to three tracks to the south. As mentioned above, the CSX River Line is forecast to experience an increase in freight train volume of 26 trains daily by 2040.

A random on-site survey was conducted at this crossing, and the HDR team observed 800 cars per hour on a weekday morning in clear weather. From gate drop to lift, approximately four minutes passed. After the gate lifted, 50 cars passed over the crossing in the first minute and traffic returned to normal shortly thereafter. Based on this observed rate of closure, total daily delay is currently approaching two hours.

At this crossing, sight lines are obstructed. New Bridge Road is a highly traveled corridor, and pedestrian gates are provided at the crossing. In addition, the road is curved over the tracks. Between 1997 and 2007, there was one fatal accident. The FRA Hazard Index for the New Bridge Road grade crossing is 30,000.

#### West Clinton Avenue

West Clinton Avenue is an east-west collector that dead ends three blocks west of Prospect Avenue to the west and terminates at County Road in Tenafly to the east. The avenue generally traverses a suburban residential area; although commercial uses surround the track corridor at the crossing.

Vehicular traffic is expected to increase modestly from six to 16 percent by 2035, depending on time of day. Most of the traffic increase is expected to occur in the morning hours. At this crossing, however, sight lines are obstructed in all directions and an intersection is located adjacent to the crossing. Based on observations taken at New Bridge Road, total daily delay is approaching 2 hours. The FRA Hazard Index for the New Bridge Road grade crossing is 30,000, but there were no accidents at this grade crossing between 1997 and 2007.

#### West Fort Lee Road


West Fort Lee Road is a pedestrian-only grade crossing that crosses three tracks on the CSX River Line within the Borough of Bogota, NJ, between Milepost 8 (to the north) and Milepost 7 (to the south). The crossing is located approximately 1,500 feet north of the absolute home signal at "CP-7" Interlocking. The third track was originally constructed by Conrail as a holding track for traffic heading south towards North Bergen, and trains are frequently held at this location. Special instructions dictate that trains are to stop short of the crossing.

At this crossing, there is a significant public safety concern because of the number of pedestrians utilizing this crossing where speeds can be up to 50 miles per hour. Currently, the line carries 30 trains per day, and it is expected that daily train volume will increase to 56 by 2040. One potential solution would be the construction of a pedestrian overpass, which would address the public safety concern.





Note that in the aerial photograph below, there is a residential area to the left and the village to the right. It appears that vehicular traffic once moved over this crossing.



This crossing was not listed as a previously studied crossing but was encountered during the mapping of the triple tracked portion of the River Line through Bogota. While not listed as a problem crossing location in the previous grade crossing study, due to the increased volume of rail traffic and the unusual crossing configuration located close to a key Interlocking, the HDR Team believes it was prudent to bring our observations to the NJTPA's attention.

### **Durie Avenue**

Durie Avenue is an east-west arterial running between High Street at its eastern terminus and the River Line, where it becomes Lakeshore Drive. It intersects two important north-south routes, including Schraalenburgh Road and Knickerbocker Road. Current closure time at this crossing is 1 hour 3 minutes daily.

At this crossing, sight lines are obstructed because the road crosses the tracks on a curve and on a crest. The FRA Hazard Index for this crossing is 60,000. As mentioned previously, traffic on the CSX River Line is expected to increase from 30 trains in 2012 to 56 in 2040.

### 5.10 Constraints off the Key Corridor Lines

In addition to the constraints on the lines that have been identified as being on key corridors in the NJTPA Region, there are other rail lines in New Jersey and the Region that are constrained





and have implications on the freight rail system in this part of New Jersey. Future freight growth will not be isolated to just the NJTPA Region corridor lines, and the implications on other elements of the regional and national rail network will impact northern New Jersey. The following describes constraints on corridor lines of relevance to the NJTPA, but not identified as key corridors.

### 5.10.1 Washington Secondary and Philipsburg

The Washington Secondary is off the key corridor lines, and its potential for freight service is severely limited due to vertical clearance issues with the over-grade bridge in Philipsburg. While the key corridor line, the Lehigh Line, off which the Washington Secondary diverges at the Philipsburg Interlocking, has had clearance enhancements at the Phillipsburg location, the Washington Secondary is left most likely in its original design when passing under South Main Street bridge in Phillipsburg. The vertical clearance of 15'06" allows Plate C cars, which are more the exception than the rule as to standard freight car height. Standard clearance for freight rail service is Plate F, which is 17 feet high.

The Washington Secondary branches off the Lehigh Line at the Philipsburg Interlocking diverging through a left hand switch, which is situated in a curve just a few feet east of a railroad trestle. This arrangement alone does not present the most reliable and maintenance free situation. The curvature off the Number 8 switch on the Washington Secondary is low speed and tracks immediately east of the switch suffer from poor drainage which is likely due to the drainage characteristics of the South Main Street Bridge which the tracks pass under (see photograph below).

The "Phillipsburg Bridge" is actually two separate bridges. One crosses over the NJ Transitowned, and Norfolk Southern operated line typically referred to as the Lehigh Line. The second crosses over the NS Washington Secondary rail line. The bridge consists of two spans, one consisting of a steel truss (Lehigh Line) and the other being a single span, concrete encased multi steel beam simple span (Washington Secondary) with concrete deck as its surface. Each span has its own abutments at the ends and share a larger single abutment (one can consider this middle abutment as a land mass) where the two spans meet.

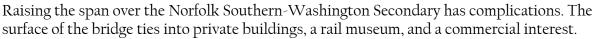
Known as the "Phillipsburg Bridge" in this report, the street that it carries is County Road 678, South Main Street. The steel truss portion of the bridge has been given the name Kenneth "Red" Vandergrift Bridge as called out on its memorial plaque. The concrete span portion of this bridge is the section which interferes with clearance on the Washington Secondary. The steel truss portion of the bridge meets clearance requirements for the Lehigh Line.





Raising the South Main Street Bridge, which will be a difficult task as it ties into existing building elevations and the old Station House, will solve the clearance issue. The current geometry, however, is low speed and the track geometry lends itself to high maintenance as the many gage rods now in the track indicate.







The figure below shows and describes some concepts as to how to improve this area, thereby eliminating the clearance and low speed issues that limit the modern day and future growth potential of the Washington Secondary.

### Concept 1: Raise the South Main Street Bridge

For a variety of reasons, this option may not be feasible. The former railroad station (currently a rail museum) is an historic structure and the plaza leading to the station is an integral part of the structure supporting the bridge. There are also other historic structures in proximity to the bridge including the remains of a rail turntable. As pointed out, the South Main Street Bridge is, in fact, two structures in close proximity (one over the Washington Secondary and one over the NJ Transit-owned line currently operated by Norfolk Southern). One bridge cannot be raised without having an impact on the second. While the South Main Street Bridge over the Washington Secondary is in poor condition and ultimately requires considerable rehabilitation or replacement, this is a far greater undertaking than may initially meet the eye.





### Concept 2: Lower the Washington Secondary Track

This option would keep the Washington Secondary on its existing alignment. It would also retain the existing switch at its current undesirable location on a curve in the NJ Transit-owned line. In addition to undercutting the track, work would be required on the bridge foundation. Drainage in this area is already problematic, as indicated by the number of gage rods observed in this area of the right-of-way. In addition to undercutting, considerable drainage improvements would be needed.

### Concept 3: New Low Speed Connection to the Washington Secondary Track

This option would construct a new connection to the Washington Secondary just east of the steel truss bridge over the NJ Transit line. This would be a low speed (15 mph) connection designed to contain as much as possible of the new connector track on municipally-owned land. This switch location is more desirable than the existing location as it relocates the switch from a curve to tangent track. Since the steel truss bridge already has adequate clearance above the NJ Transit-owned line, the height clearance issue on the Washington Secondary is resolved by this option. The remaining Washington Secondary trackage between the new connection and the old switch could be removed or retained for railcar storage/display by the railroad museum. This option does, depending on switch location, bring the proposed connector track in close proximity with the remains of the historic turntable and roundhouse.

### Concept 4: New High Speed Connection to the Washington Secondary

Similar to Option 3, this version would create a new connection to the Washington Secondary to the east of the steel truss bridge. This would be a high speed connection (30 – 40 mph) and provides the same benefits of adequate clearances while relocating the switch from a curve to tangent track. As indicated, this option would have a greater impact on NJ TRANSIT-owned property. Depending on the switch location, however, it may present a greater likelihood of avoiding the historic remains of the roundhouse, though it would still be in close proximity.





Figure 49: Phillipsburg Bridge Concepts



As shown in the figure below, there are numerous public owners in and around the area of the bridge, including NJ Transit and the Town of Phillipsburg.





PHILLIPSBURG TAX PARCEL

OWNER

NEW JERSEY TRANSIT CORP

PENSYLVANIA LINE LLC C/O NORFOLK

TOWN OF PHILLIPSBURG

Figure 50: Phillipsburg Bridge Area Property Owners

### 5.10.2 Chemical Coast

bing

The Chemical Coast Line is a heavily used, single-tracked line with some overhead clearance issues. The Chemical Coast Line is particularly constrained south of Elizabethport where a single-track segment is sandwiched between the NJ Turnpike and residential neighborhoods. Although portions of the line are constrained, there exists space within the existing ROW to add an additional track. This could help accommodate any additional freight growth on this line.

The Raritan Logistics Center is located near the Chemical Coast. Alternatives and improvements to provide additional rail access to the Raritan Logistics Center – a facility that includes warehousing, transloading and packaging services – are being evaluated. Port and highway access to the Center are also currently available. A TIGER IV application was submitted by NJDOT that would complete the Chemical Coast Line connection with the Raritan Industrial Track through construction of a direct southbound-to-westbound turnout and rehabilitation of the Perth Amboy Secondary Line providing an alternative service route to Raritan Center. This would improve rail access to the Center and provide access to 286,000 lb rail cars for industries located there.

As is the case with some of the key corridor lines, bridge operations impact this facility's ability to handle freight. Specifically, the proposed increased maritime usage to Raritan Center would





require more openings of the New Jersey Transit Raritan River Drawbridge on the North Jersey Coast Line. This bridge is used by approximately 90 passenger trains every weekday 40.

### 5.10.3 Northeast Corridor (NEC)

Issues on the NEC are primarily related to shared freight and passenger use. Amtrak Acela, Amtrak Regional, and NJ Transit service all compete with the freight rail serving customers along the line. In addition to the shared use concerns, there are also some vertical clearance issues on the NEC. Because everything is electrified, catenary is all along the line. Weight on rail is limited as well, because the NEC is restricted to 263,000 pound rail.

# 5.11 Other Issues of Importance in Evaluating Corridor Constraint

This section of the study focuses on other factors that are relevant to the ability of the NJTPA key corridor lines to accommodate existing and projected freight volumes. Several are related to physical infrastructure; for example, weight on rail and vertical clearance. Other issues of importance include Positive Train Control (PTC), joint use issues affecting Amtrak and New Jersey Transit, and constraints that are political or administrative. Each of these topics is discussed in this section.

# 5.11.1 Weight on Rail

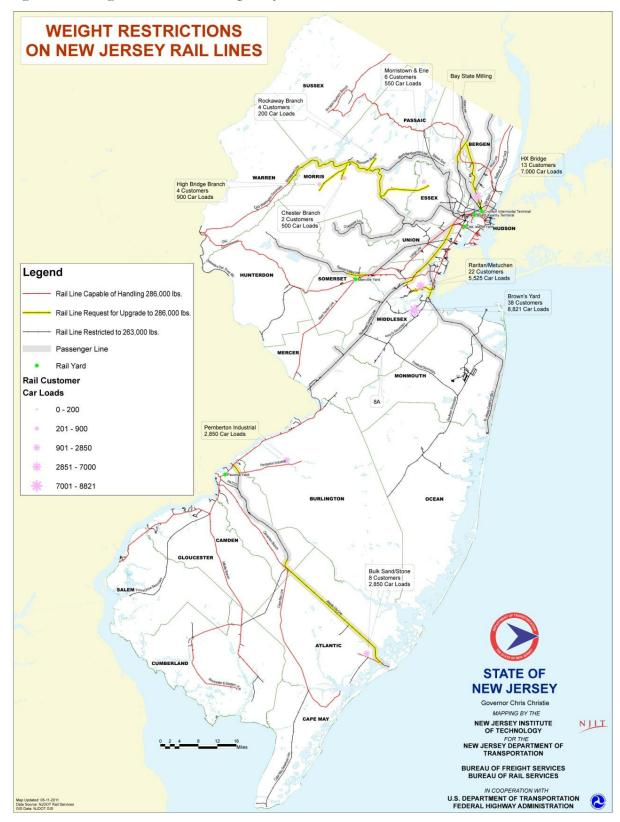
The issue of weight on rail is part of the New Jersey State Rail Plan, and freight railroads and NJDOT are working together to address the constraint. The issue developed as modern freight car design increased from 263,000 to 286,000 pounds gross weight on four axles (tare weight of car plus net weight of contents). The ability to handle more cargo weight in a single freight car effectively provides a "free" boost in capacity on rail lines that were able to handle the additional weight, and today is a distinct disadvantage where precluded by bridges, rail, or other factors. The figure below shows weight on rail restrictions in the State of New Jersey.

 $<sup>^{\</sup>rm 40}$  New Jersey Transit.





Figure 51: Weight on Rail in New Jersey







Although most of the primary freight main lines in the NJTPA Region are capable of handling the higher weight, the Amtrak Northeast Corridor and some New Jersey Transit passenger lines that also carry freight trains are still limited to 263,000 pounds. In addition, some short lines in the State do not have the resources to upgrade their lines and others are handicapped because they connect to the National rail network via a constrained line (e.g. the Raritan Central, whose cars are picked up and delivered by Conrail via the Northeast Corridor). Further, customers of railroads unable to handle heavier cars pay more per pound of freight than competitors who can receive 286,000 lb cars and the older 263,000 lb cars are gradually being retired. Since passenger railroads do not require 286,000 lb capability for their own purposes, a business and financial plan is fundamental to removing weight restrictions in the short term and preserving high weight capability in the long term. Public and private resources must be leveraged to:

- Determine and prioritize remedies;
- Allocate costs among the parties;
- Develop/finance a long-range remedy plan that provides sufficient return on private capital while yielding maximum public benefit.

### 5.11.2 Vertical Clearances

Vertical clearance issues are generally situations where overhead structures restrict use of high rail cars such as doublestack, automobile and other modern equipment. For example, the standard for unrestricted interchange (any railroad) is a height above the rail of 15 '1", whereas modern cars are typically 17' high and doublestack or auto cars are 20'3". That said, there are no vertical clearance issues on any key corridor lines included in the study. Off-key-corridor lines, such as the Washington Secondary, and others do have vertical clearance issues. Similarly, electrified passenger lines in the NJTPA Region, such as Amtrak's Northeast Corridor and much of NJ Transit's North Jersey Coast Line, have clearance restrictions due to overhead wires ("catenary") that prevent passage of high freight cars.

### 5.11.3 Physical Constraints

The primary physical constraints in the area (see above) relate to catenary, bridge superstructure, and some undergrade bridges that are not adequate for moving higher, heavier or longer equipment.

# 5.11.4 Positive Train Control (PTC)

Positive Train Control (PTC) is an active train control system that enforces train speed. It has been mandated by the Federal Railroad Administration (FRA) on lines shared between passenger and freight or where freight includes the transport of certain classifications of hazardous materials Commuter agencies and Amtrak, specifically along the NEC use different PTC system technology than most freight lines. Should there be shared territory that is governed by PTC, it is likely that freight and passenger trains will need to be equipped with the specific PTC technology in place on the shared territory. While this issue is not specific to the state or the NJTPA, it will likely have an impact on the lines within the Region.





### 5.11.5 Joint Use Issues – Amtrak and New Jersey Transit

In terms of joint use issues in the NJTPA among the key corridor lines studied, the area between Aldene and NK is of greatest concern due to capacity constraints. A complete discussion of this segment is provided in both the current constraints and future capacity constraints section of the report. There are also weight and height restrictions that impact freight movement (see above) on several lines shared by passenger and freight trains.

# 5.12 New Rail or Upgraded Corridor Possibility and Needs Analysis

The Team's analysis of existing freight line capacity and the forecast of rail freight traffic volumes by 2040 indicate that, without relief, many of the primary freight lines in the NJTPA Region will exceed their current capacity. Accordingly, the Team identified, and conducted a review of, potential new rail corridors or upgraded corridors where it may be possible to provide capacity sufficient to handle anticipated freight traffic. This evaluation was informed by projected traffic and congestion on existing corridors, as well as observation, data, and the capacity constraints analysis that was completed for the study. In addition, the HDR Team relied on the input of the Technical Advisory Committee (TAC) and the railroads operating in the NJTPA Region.

# 5.12.1 Methodology and Approach

For the purpose of this analysis, the HDR Team assumed that all of the institutional arrangements and federal protections of railroad franchises in place today will remain the same in 2040. That is, both NS and CSX will continue to operate their current rights of way and will not enter into new arrangements to share with each other proprietary routes to inland markets. Within the CSAO, it was assumed that Conrail will continue to operate as it does today, and ownership of operation of NS and CSX intermodal terminals in the Region will also remain the same.

Given these assumptions, any upgraded or new rail corridors through northern New Jersey would necessarily need to connect with existing NS or CSX main freight lines outside of the state (e.g., with the NS Lehigh Line in the vicinity of Easton, PA, or with the CSX West Trenton Line in the vicinity of Yardley, PA). Analysis of alternative rail freight corridors across adjacent states is beyond the scope of this undertaking.

With this in mind, the team considered several approaches to potential additional new rail corridors required to efficiently move goods in and out of northern New Jersey in 2040. Future capacity enhancements could include a combination of two or more of the following; for example, one route to connect with the Norfolk Southern Lehigh Line and another route to connect with the CSX River Line:

- Upgrade existing secondary corridors (e.g. Southern Tier, Port Reading Secondary).
- Upgrade underutilized local routes to handle through train service (e.g. Washington Secondary).
- Reactivate portions of abandoned rights of way (e.g. Lehigh & Hudson River).
- Construct entirely new freight rail corridors.







• Upgrade shorter corridors that would remove existing "last mile" impediments in the Region, and/or provide alternate "last mile" access between the northern and southern areas of the State.

A discussion of potential improvements to existing or underutilized rail corridors is provided first in this section. The corridors discussed include the primary corridors evaluated in this study, as well as non-primary corridors including:

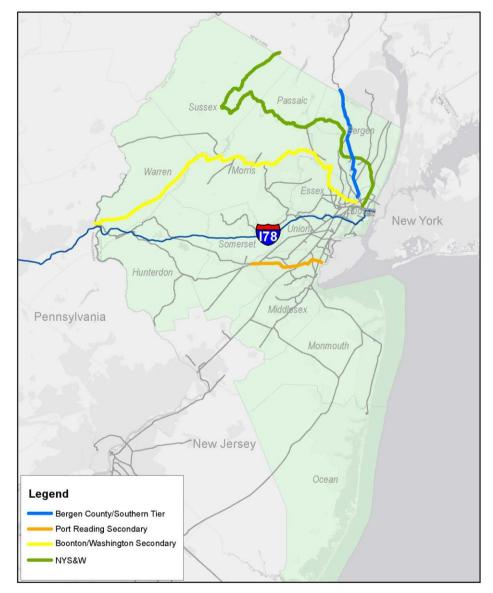
- Bergen County/Southern Tier
- Port Reading Secondary
- Boonton/Washington Secondary
- New York, Susquehanna and Western (NYS&W)

A map showing the location of these non-primary corridors is provided in the figure below.





Figure 52: Alternate Routes in the NJTPA Region



In addition to the existing corridors, the HDR Team also considered the potential for developing new freight rail corridors. Detail related to this evaluation follows the existing rail corridor discussion.

# 5.12.2 Primary Freight Rail Corridors in the NJTPA Region

# Norfolk Southern Lehigh Line

This is Norfolk Southern's primary main line in the NJTPA Region, extending east-west between Newark, via Bound Brook, and the Pennsylvania border at Phillipsburg (connecting with the entire NS network). The Lehigh Line is shared with NJ Transit between Newark and Aldene, and with CSX between Newark and Manville (see West Trenton Line, below). There are two tracks between Newark and Manville, and a single-track line between Manville and





Phillipsburg, NJ. Canadian Pacific (CP), which does not own trackage in New Jersey, operates intermodal trains via trackage rights over the Lehigh Line between its Newark intermodal terminal and Phillipsburg (and beyond to inland markets).

The Newark-Aldene segment was the subject of a request for funds under the TIGER Discretionary Grant Program. The application sought some \$116 million to construct approximately 4.5 miles of a new third track that would have covered most of the segment shared by freight and passenger trains.

Ultimate improvements would include four tracks on the freight-passenger segment between Newark and Aldene; double track the Lehigh and West Trenton Lines to the borders with Pennsylvania. Highway grade crossings in populated areas (primarily east of Manville) would be eliminated.

#### **CSX River Line**

CSX's primary intermodal route between New Jersey and inland markets also handles merchandise, automotive and unit trains. The line runs between North Bergen, via Teaneck, and the NJ-NY border near Tappan, NY and beyond to Albany. It is single-track between North Jersey and Albany, NY then two tracks beyond. A series of long sidings between New Jersey and Albany allow trains to pass each other and CSX has been adding and/or extending these as needed. These types of improvements are expected to help handle the likely freight rail volume increases on this corridor.

#### **CSX Trenton Line**

This is a CSX freight line linking New Jersey primarily with markets in the southeast. This route connects with the Lehigh Line at Manville, NJ, and is shared with Norfolk Southern and others between Manville and Newark (see Lehigh Line above). Between Manville and the Pennsylvania border at West Trenton, it is a single-track CSX freight line (though a section beyond West Trenton is shared with Philadelphia commuter trains). Overhead clearance restrictions prevent operation of doublestack trains south of Philadelphia, so the line has limited utility for intermodal trains though it handles other types of long-haul freight.

The Trenton Line has been the subject of a discussion to re-establish commuter service between West Trenton and Manville, where passenger trains would cross to the existing NJ Transit Raritan Valley Line. A long range vision would also see a second track added to the West Trenton Line to accommodate increased train traffic. Similarly, reestablishment of the abandoned right of way between Manville and Bound Brook would ease volumes from the Trenton Line on the Lehigh Line and also extend access to the Port Reading Secondary directly to the Trenton Line.





# 5.12.3 Other Existing Freight Rail Corridors

### Bergen County/Southern Tier Line

This is Norfolk Southern's second main line extending between the Croxton (Secaucus) Yard and the NJ - NY border between Mahwah, NJ, and Suffern, NY. This line extends as a single track via Binghamton to Buffalo, NY, and beyond. It is suitable for doublestack and other freight trains between New Jersey and Midwest markets, but is shared with NJ Transit east of Port Jervis, NY, with the heaviest commuter traffic east of Suffern, NY. Few through freight trains currently operate east of the Maybrook, NY, area. Additional use of this line may be an option; this is an example of a partial alternative which might accommodate four to six trains per day.

New York, Susquehanna and Western (NYS&W)

NYS&W is a regional freight railroad that maintains its own proprietary line through North Jersey generally between Secaucus and Sparta. Beyond Sparta, through a combination of lines owned by itself and others, the NYS&W operates over the NS Southern Tier Line and can connect with CP at Binghamton, NY, or CSX at Syracuse, NY. Prior to NS and CSX acquisition of Conrail, NYS&W operated intermodal trains between the Little Ferry and Resources terminals in North Jersey and Buffalo, NY, for connections to the Midwest. More recently, most intermodal trains have been handled by CSX and NS with only occasional movements via NYS&W. This line has also been the subject of discussion for possible future commuter service east of Sparta, NJ. With train volume projected to increase significantly on the River Line, the NYS&W may be a viable alternative route for some traffic.

NYS&W competes with both NS and CSX, so freight rail traffic diversion from the primary corridors would likely require three-way negotiations. While the NYS&W would be potentially favorable for NS use, it may not be optimal for CSX and this could affect these discussions.

# Chemical Coast Line/Port Reading Secondary

These lines together form an alternative freight route to the section of the Lehigh Line between Newark and Manville, connecting at Manville with the NS Lehigh and the CSX West Trenton Lines. The line runs east-west between Port Reading Junction near Manville and Port Reading, NJ. At Port Reading, it connects with the north-south Chemical Coast Line where trains can operate to Port Newark or the Oak Island Yard. The Port Reading Secondary is largely single-track with one passing siding at Durham. The segment of the Lehigh Line between NK and Aldene is expected to be at capacity by 2020 and above capacity by 2040. As a result, increased use of the Port Reading Secondary may be a possibility as railroads attempt to avoid the most congested areas of the NJTPA Region.

The use of the Port Reading Secondary to access points along the Chemical Coast Secondary can also mitigate capacity constraints in the Oak Island/Port Newark segment of the Chemical Coast Secondary, which is a critical operating location that suffers from congestion.

The Chemical Coast Line is largely single-track between the Port Reading Line and Elizabethport, then double-track to Oak Island. The Chemical Coast Line is particularly constrained south of Elizabethport where a single-track segment is sandwiched between the NJ





Turnpike and residential neighborhoods. This portion of the line is elevated with a series of bridges passing over local streets which would have to be rebuilt for a second track.

### 5.12.4 Existing Local Routes that Might be Upgraded

Currently, access from the west is limited to the Lehigh Line and access from the North is limited to the River Line. The narrative below outlines potential enhancements to alternate routes or strategic redundant routes to enable more fluidity and capacity as freight volumes grow over time.

## Boonton Line/Washington Secondary

Part of the original Delaware, Lackawanna & Western Railroad main line prior to construction of the Lackawanna Cutoff in the early 1900s, the Boonton Line/Washington Secondary is still in use as a secondary freight route. The NS Lehigh Line, as well as the other east-west rail lines examined in this study, is expected to experience increased train volumes. Specifically, the NS Lehigh Line is estimated to reach capacity by 2040 and possibly by 2030. To expand use of this line, double-tracking of the Boonton Line for freight and passenger may be required, and it may be possible to raise overhead catenary between Denville and Dover, as well as upgrade the Washington Secondary west of Dover.

### Reactivating Portions of Abandoned Rights of Way (ROW)

The most feasible ROW reactivation in the NJTPA Region would be the reconstruction of the Lehigh & Hudson River right of way west of Sparta to connect with the NS Lehigh Line. The NYS&W could be used to Sparta in this scenario. A second project option, as described earlier in the report, might be a "fly-under" on the Garwood Industrial Track that could potentially tie into the Lehigh Line.

### 5.12.5 Constructing Entirely New Freight Rail Corridors

Entirely new freight corridor development is potentially the most difficult option for managing the capacity constraints in the NJTPA Region. Based on the experience of the HDR Team, we concluded that building an entirely new railroad is likely to encounter numerous obstacles that would make this option infeasible in the NJTPA Region. Due to the congestion and development in this Region, the environmental permitting process alone would most likely take more than 10 years to complete. In addition to the environmental/regulatory hurdles, there are numerous other issues that would need to be addressed that, in the NJTPA Region, would make an entirely new corridor challenging in the study timeframe.





### These issues include:

- Community objections
- Physical space/geographical limitations
- Public/private benefit
- Competitive issues
- Political issues
- Environmental
- Violation of Federal Law for commercial enterprises in Interstate Medians
- Cost

Despite the obstacles to constructing a new freight rail corridor, the HDR Team identified one potential option as worthy of additional evaluation. It is described below.

#### I-78 Median

The HDR Team has identified the only existing right-of-way with the general characteristics for use as a rail corridor, without the need for significant property acquisition, would be an interstate highway corridor due to the potential expense of constructing an entirely new rail corridor through populated sections of the region. Because of the difficulty and potential expense and impacts of constructing an entirely new rail corridor through populated sections of the Region, the HDR Team has identified that the only existing right of way with the general characteristics for use as a rail corridor, without the need for significant property acquisition, would be the interstate highway corridor. In this case, I-78 is the only route that could potentially connect major freight customers (e.g. Express Rail and PNCT Rail facilities located in Port Newark) with existing freight lines beyond the borders of New Jersey. It should be noted that construction of commercial enterprises in the median of an Interstate highway is against federal law. Hence, a change in law or some form of exemption would be required. The following discussion assumes that permission could somehow be obtained for this purpose.

Due to the nature of freight trains, a feasible corridor needs to include gradual slopes or grade changes, gentle curves and few grade crossings (or intersections). These are the general characteristics of an interstate highway corridor. The I-78 highway corridor provides a direct connection between Newark and the Bethlehem, PA, area.

The HDR Team evaluated the feasibility of this option. Due to numerous issues, including significant grades along the route, numerous bridges and overpasses and existing uses of the right-of-way in the Newark area, we have determined that this option is not feasible.

### **Corridor Grades**

In general, grades along freight rail corridors are limited to a maximum of two percent. In some cases, the grades can exceed two percent where alternatives are limited and the railroad mitigates the additional grades through the use of additional locomotives. This is generally practiced only in the Western United States, where avoidance of mountain ranges is not possible. Along the I-78 corridor there are many locations where the grades exceed two percent.





Some of these may be avoidable through creation of cut section or fill sections for the rail line. There are, however, a number of locations where the slope of the highway corridor and the current infrastructure would be a challenge to mitigate. A list of engineering challenges, shown by county, location and mile markers, are provided in the following table.

Table 22: Engineering Challenges along I-78

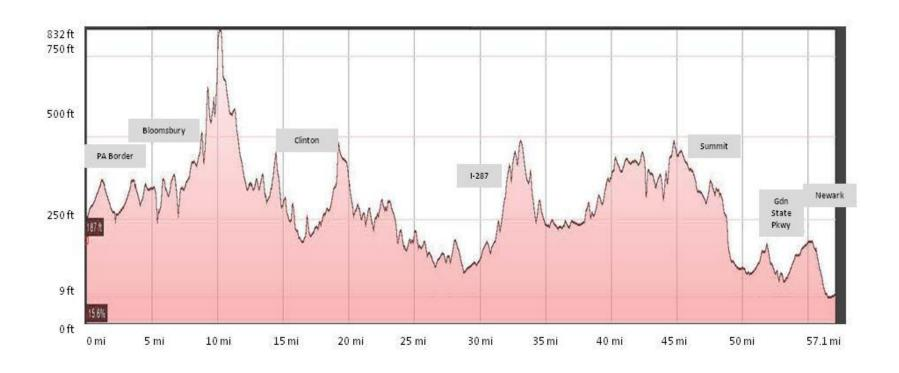
County	Location	Mile Marker	Engineering Challenges
Warren	Greenwich	0.00-7.03	Delaware River Crossing
	Franklin Townships		Limited median space
Hunterdon	Bloomsbury	7.46-25.03	Musconetcong River
	Union/Franklin		Musconetcong Mountains
	Clinton/Lebanon Tewksbury		Jugtown Mountain
			South Branch River
			I-78 Passover of NJ Transit Raritan Valley Line
Somerset	Bedminster	27.11-40.98	Crosses Watchung Mountain range twice
	Warren		
Union	Berkley Heights/Summit Springfield/Union Hillside	42.22-54.32	Crosses Second Watchung Mountain
			Touches Watchung Reservation
			Wildlife Overpass
			First Watchung Mountain
			Rt 24 interchange
			Limited Median Space east of Rt. 24

One of the more significant challenges is a climb between Newark and Summit where there is a one-mile long four percent grade. There are similar grades just east of the I-287 interchange, and then there are some significantly challenging grades east of Bloomsbury as the highway corridor climbs up and over some terrain with grades in the five percent range. The profile of the corridor is shown in the following figure.





Figure 53: I-78 Corridor Elevation Profile







During construction, the peaks and valleys noted in the figure above will need to be leveled over the length of the rail to allow for efficient and cost effective rail operations. Although not completely identified, it is estimated that the mass haul movement, or earthworks, for this project could exceed 50 percent of the overall cost of development, or about \$540 million dollars.

### Bridges/Overpasses

Freight rail lines require corridors that are approximately 20 feet wide with 20 feet of vertical clearance with limited at-grade crossings. These space requirements would require that the rail line be located within the median of the highway. The vertical clearances of freight rail lines typically exceed what is provided along Interstate highways. Along the 49-mile corridor between Route 24 and the Pennsylvania border, there are approximately 40 overpasses that would need to be modified and/or rebuilt to accommodate the horizontal and vertical freight clearances. In addition, there are approximately 40 rail bridges that would also need to be constructed to accommodate the rail line, one spanning the second Watchung Mountain to the northwest of the roadway and the Watchung Reservation to the southeast between mile markers 44.52 and 46.72. This area would require the rail line be constructed either on the south side of the eastbound roadway or on the north side of the west bound roadway cutting directly into the rock face adjacent to the roadway.

Figure 54: Wildlife Overpass through Watchung Reservation near Mile Marker 46



The photo above shows the wildlife overpass through the Watchung Reservation area near mile marker 46. This is a good example of the many engineering, environmental, and community challenges that a project of this nature would encounter. This stretch of roadway does not have enough right of way in the median to accommodate a rail corridor. In addition the overpass itself would need to be modified or replaced to allow the rail line to pass underneath.

The photograph below shows the challenges spanning the Delaware River from NJ to PA. Spanning the river will be required or a solution determined to connect to the current rail line running on the east side of the river running north. Should such a connection be possible, it could avoid building an entirely new overpass.





Figure 55: Overpasses Spanning the Delaware River in Western NJ



### Corridor Utilization

In addition to the significant grade and bridge issues, there is an eight-mile long segment between Route 24 and Newark that would require a complete reconstruction of the highway to accommodate a rail line. Furthermore, within this segment there is limited unutilized space available in the corridor and therefore some function, such as the express and or local lanes, would need to be built on structure or the rail line itself elevated over some length.

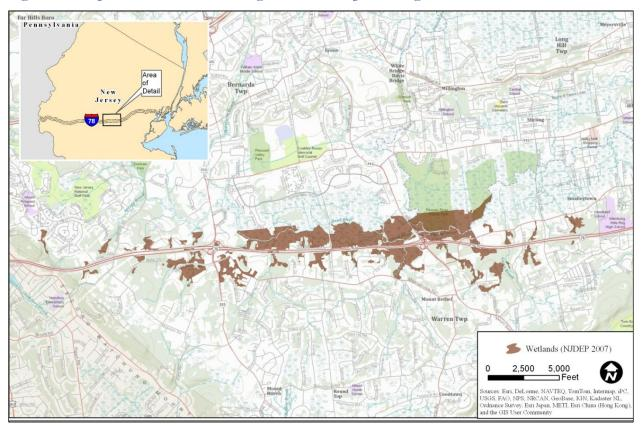
In addition to these physical limitations, the functionality of a freight rail line would be limited due to the following:

- Capacity of the line would be constrained since much of the corridor may be limited to single track;
- The need for additional "assist" locomotives to maintain acceptable speeds through high grade locations along the line;
- Limited or restricted access by emergency crews along elevated sections of the line in the event of a derailment;
- The new line would divert trains and associated revenues from the existing Lehigh Line and thus affect its viability; and
- Impacts to wetlands within the corridor or at the many bridge locations may be significant (see figure below).





Figure 56: Impacts to Wetlands along I-78 in the NJTPA Region



# Order of Magnitude Cost

Order of Magnitude (OOM) cost estimates are used in the preliminary evaluation of a project to determine whether the potential value is sufficient to justify committing to the next stage when expenditure becomes significant. Order of Magnitude estimates rely heavily on the experience and expertise of individuals involved. There is generally no engineering performed and the cost is prepared highly on judgment. In general, Order of Magnitude estimates are usually developed for a "typical" type project and are based on broad and general concepts. The following present the HDR Team's assumptions related to the cost estimates associated with the I-78 project.





### **Cost Estimate Assumptions**

- Total project length 70 miles
- Single track design with bypass tracks along the route
- Bridges and overpasses modified and/or replaced
- Significant mass haul movement of material required
- Significant drainage works need to be performed
- No rail maintenance yard planned along the length (due to limited right of way)
- No tie-in to current rail freight line infrastructure estimated
- No environmental mitigation costs included
- No permitting costs included

Because of the high level of uncertainty and lack of engineering definition at this stage, the range of accuracy is estimated to be +/-50 percent. The OOM cost estimate range is provided in the table below. It is estimated that this project would cost between \$728 million and \$1.3 billion to complete.

Table 23: +/- 50 Percent Order Of Magnitude Cost Estimate

Low -50%	OOM Estimate	High +50%
\$728,263,487	\$1,040,376,409	\$1,352,489,332

The table below provides further details of the major items that comprise the OOM estimate.

Table 24 Order of Magnitude Estimate Breakdown by Category

Order of Magnitude Cost Estimate	\$ Millions	
Track Earthworks and Civil	\$541.0	
Track Construction	\$130.0	
Modifications or Replacement of Bridges	\$166.5	
Culverts		\$52.0
Roads		\$36.4
Signaling		\$36.4
Utilities		\$52.0
Miscellaneous		\$26.0
	*TOTAL	\$1,040.0
*Note: Level of accuracy +/-50%		





# 5.12.6 Order of Magnitude Cost Estimates and Investment Impact on Capacity

The HDR Team evaluated existing corridor lines in the NJTPA Region and identified possible improvements that could be made that would promote freight rail operational efficiency and allow for the freight rail system to accommodate the projected growth in freight volumes into, out of and through the NJTPA Region. To understand the feasibility of the proposed improvements, the cost of infrastructure upgrades required to operate the service alternatives were estimated. A simple three-step process was used to estimate capital infrastructure costs. The steps used in the estimation process were:

- Step 1) Estimated Project Scope and Quantities: The Proposed Improvements identified through the study process included concepts for infrastructure improvements. Utilizing these concepts, estimated project scopes were developed to identify the type and amount of work that would be required to develop the Proposed Improvements. The project scopes and quantities were developed based on the concepts, a review of aerial photography of each project site, and an understanding of the work that is typically required for similar projects.
- Step 2) Unit Costs: The unit costs used to estimate the construction costs for each
  proposed improvement were gathered from a variety of sources and were calculated in
  2012 dollar values. The unit cost estimates were based through consultation rail
  engineers and from unit cost data developed from previous rail planning and design
  studies in the Northeast.
- Step 3) Contingency & Soft Costs: All infrastructure unit costs have a 10 percent materials contingency. Due to the level of uncertainty regarding the extent of infrastructure upgrades required for the Proposed Improvements a 25 percent unallocated contingency is assumed.

In addition to the infrastructure contingencies, an allowance has been included in the estimate for "soft costs" or professional services. These are project management and engineering costs, which are added to the total cost of each alternative. These soft costs include typical project management and engineering costs and are determined based on a percentage of the projected capital cost. The estimated soft costs are based on the guidebook in TCRP Report 138: Estimating Soft Costs for Major Public Transportation Fixed Guideway Projects..

Based on the descriptions of the Proposed Improvements, which are detailed below, and the cost estimation process identified above, the study team was able to calculate the expected capital costs for infrastructure construction.



### The Rail Freight Capacity and Needs Assessment to Year 2040



The team identified the following possible improvements. These improvements are not in priority order:

- Install second track on the single track sections of the CSX Trenton Line.
- Expand rail head room for local switching at Manville Yard.
- Install a third track on the Conrail Lehigh Line between Aldene and NK.
- Improve interlockings on Conrail Lehigh Line between Aldene and NK.
- Install second track on the single track sections at Marion Junction.
- Install second track on the single track sections of the CSX River Line.
- Make improvement to grade crossings on corridor lines.

The section below identifies the attributes and order of magnitude cost estimates for each of the proposed improvements. These improvements could help mitigate current capacity constraints on the freight rail lines in the NJTPA Region, as well as positively impact the Region's already overcrowded highway system.

### 5.12.7 Install Second Track on Single Track Sections of CSX Trenton Line

The existing segment of single track is approximately 21.5 miles long and stretches from near the Merrill Lynch campus in Pennington to the Manville Yard. The second main line is already planned for the 2.4 mile section from Sunnymeade Road in Hillsborough to Manville Yard as part of a federal grant. The HDR Team estimated the cost to install the second main line on the remaining 19 miles to be in the range of \$68 to \$80 million based on information available about the installation, and HDR's rail planning unit cost database. This would include the cost of design and construction for the track and signals, as well as the improvements necessary to the at-grade crossings and bridges along the corridor to accommodate the second track.

Based on the analysis conducted by the Team, the CSX Trenton Line is not expected to reach capacity by 2040. Double tracking may be desirable over time, but would not be required to handle the capacity anticipated for this line in the next few decades.

# 5.12.8 Expand Rail Head Room for Local Switching at Manville Yard

It appears that this improvement is being advanced in the near future through a project funded in part through a federal government grant. Limited headroom hampers the switching operation. With this improvement, throughput capacity of the yard will be increased.

# 5.12.9 Install a Third Track on the Conrail Lehigh Line between Aldene and NK

A six-mile segment of the Conrail Lehigh Line is utilized by NJ Transit's Raritan Valley Line (RVL) between Aldene and NK. Freight and passenger trains share the right of way. Specifically, the two track CR Lehigh Line accommodates up to approximately 44 freight trains and 60 passenger trains per day over this segment. Although the right of way of this heavily used segment is generally 100 feet wide or more, there is currently only two tracks along the corridor. The proposed improvement would install a third track along this segment of the line.





The HDR Team estimated the cost to install the third main line on this 6.25 miles segment of railroad to be approximately \$220 to \$260 million<sup>41</sup>. This estimate is based on the information from HDR's rail cost data base and a general understanding of what the project would entail. The improvement project would include widening the railroad embankment (including the construction of retaining walls in some locations), installation of track and signals and the modification of the Union and Roselle Park Station areas. In addition, the project would require the construction of eight bridges along the corridor to accommodate the third track over the many roadways and streams that pass under the railroad.

### 5.12.10 Improve Interlockings on Conrail Lehigh Line between Aldene and Newark

Currently, commuter trains on the Raritan Valley Line move from double-tracks to a single-track heading east onto the Lehigh Line at CP-Aldene. Short term, it would be beneficial to make interlocking improvements on the shared section of the Lehigh Line between Aldene and NK to enable increased flexibility of the existing two tracks.

Interlocking improvements at CP High and CP Newark could eliminate the single—track passenger line merge from the NEC to the Lehigh line. This would likely result in fewer delays and smoother operations, because some conflicts between passenger and freight rail trains would be eliminated. This would entail approximately \$7 to \$12 million worth of track and signal reconfiguration along the NEC in the area under the Route 21 viaduct.

### 5.12.11 Install Second Track on Single Track Sections at Marion Junction

There are capacity constraints on the Northern Branch in the area of Marion Junction due to three segments where there is only a single track. These include a half mile long segment, which is in a densely developed area and includes the track passing under the newly built Newark Turnpike bridge before quickly rising on a viaduct over Newark Ave. and Route 9 and under the Pulaski Skyway. Presuming that there are sufficient clearances under the new Newark Turnpike Bridge and the Pulaski Skyway, a second track constructed on a new viaduct would cost approximately \$34 million. Another 0.7 mile single track section is located just to the north and includes a route that crosses the other rail lines in the area. With the assumption that there is sufficient clearance under the existing overhead bridges, double tracking this segment would cost approximately \$8 to \$12 million. Finally, the section of the P&H Branch between CP Hack and CP Kearny will need to add a track in order for this segment to operate as double track railroad all the way through Marion Junction to the Northern Secondary. This work is estimated to cost \$15 million.

### 5.12.12 Install Second Track on Single Track Sections of CSX River Line

Eight miles of the 17.2 mile long River Line is single-track and it is expected that volumes on this line will increase to 42 trains by 2020 and 56 by 2040. The installation of a second track along this line would include the construction of track and a signal system and improvements to 17 atgrade crossings along the corridor and would cost approximately \$37 to \$42 million.

By double tracking the single track portion of the River Line in New Jersey, capacity would be significantly improved. Using the AAR methodology to estimate capacity, the HDR Team

<sup>&</sup>lt;sup>41</sup> All cost estimates in this Study were based only on high level "rule of thumb" cost estimates, HDR's rail cost data base and the team's general understanding of the project requirements. No engineering cost estimates were completed as part of this Study.



### The Rail Freight Capacity and Needs Assessment to Year 2040



would expect that this investment would mitigate all capacity concerns on this line beyond 2040. This improvement would also help mitigate some of the noise and grade crossing blockage issues in Teaneck.

# 5.12.13 Make Improvement to Grade Crossings on Corridor Lines

Improvements have been proposed to the following grade crossings.

#### Route 601

Auto delay at the crossing is reported to occur for two reasons. One is a result of a train slow order in the area resulting from conditions at the Camp Meeting Road Bridge. That bridge is identified for improvements in the near future that should result in a lifting of the slow order. The other reason for auto delay at the crossing is related to train inspections that occur at times due to the location of the train defect detector located at Belle Mead. Relocation of the train detector to a location further north (equidistant between Route 601 and Sunnymeade Road) should limit this occurrence of trains stopped in the crossing. The relocation of the equipment is estimated to cost in the \$100,000 range.

#### Inman Ave

According to previous reports, due to the installation of a second main line in the area traffic delay that was previously experienced should be decreasing. It has been noted that there is not sidewalk across the crossing. A sidewalk, with pedestrian gates, installed along the south side of Inman Ave. through the crossing would cost approximately \$250,000.

#### Cedar Ave

The are two crossings in close proximity to each other at Cedar Ave. that result in cars being trapped between the crossings. A recommended solution for the safety concern is to grade separate the railroads through Middlesex, thereby grade separating both Cedar Ave. and the atgrade portion of the Mountain Ave. crossing. This would result in an elevated section of track that is approximately ½ mile long. The estimated cost for the grade separation project is estimated to be in the range of \$35 to \$40 million.

#### Pedestrian Improvements

There are six at-grade crossings in the area that have been identified as in-need of improvement, due to pedestrian issues. These include:

- Old Hook Road
- New Bridge Road
- West Clinton Ave.
- West Fort Lee Road
- Rahway Avenue
- Durie Ave

To address the particular deficiencies at each crossing, a pedestrian survey and assessment would be required to identify the specific improvements that would be most beneficial at each





crossing. In some locations is could be a grade separated pedestrian bridge, while at others it may be limited to sidewalk construction and additional flashing lights. Generally pedestrian-based improvements to at-grade crossings are limited to the installation of sidewalks, pedestrian gates and additional audible warning (bells), the budget of which is typically \$250,000 to \$400,000. Therefore, a reasonable budget to address pedestrian concerns at each of the six identified crossings is \$1.8 million.

## 5.12.14 Other Improvements

In the NJTPA Region, there are a number of moveable bridges that impact freight rail operations. Many of these bridges are quite old, and their operations impact the ability of freight to travel freely. The replacement or rehabilitation of these moveable bridges could improve freight rail capacity in the Region. The table below lists the moveable bridges located in North Jersey, as well as their railroads they carry, the water bodies they cross, and other general characteristics.

Table 25: Moveable Bridges in North Jersey<sup>42</sup>

D ( D D 1 (1				
Raritan Bay Drawbridge				
Other name(s)	River Draw			
Carries	NJ Transit, Conrail			
Crosses	Raritan River			
Locale	Perth Amboy - South Amboy NJ			
Owner	New Jersey Transit			
Design	Swing bridge			
Opened	1908			
Conrail operates daily local trains between its Oak Island Yard in Newark and Browns Yard in Sayreville, NJ				
Rahway River Bridge (RH)	(seasonal operation, closed in winter)			
Carries	Conrail/CSX/NS Chemical Coast Secondary			
Crosses	Rahway River			
Locale	Rahway NJ			
Maintained by	Conrail/CSX/NS Chemical Coast Secondary			
Design	Bascule			
Arthur Kill Lift Bridge				
Carries	Staten Island Railroad			
Crosses	Arthur Kill			
Locale	Linden NJ - Staten Island NY			
Owner	New York City			
Design	Lift			
Opened	1959 (reopened 2006)			
Upper Bay Bridge				
Other Name(s)	Lehigh Valley Drawbridge			
Carries	Conrail/CSX/NS National Docks Secondary			

<sup>&</sup>lt;sup>42</sup> All of these moveable bridges are regulated and details are published in the Code of Federal Regulations (CFR) Title 33, at the following link: http://www.ecfr.gov/cgi-bin/text-idx?c=ecfr&tpl=/ecfrbrowse/Title33/33cfr117\_main\_02.tpl



### The Rail Freight Capacity and Needs Assessment to Year 2040

Crosses Newark Bay

Locale Newark and Bayonne, NI

Design Lift bridge Opened 1930

Harsimus Branch Lift Bridge

Other name(s) Conrail Hack Bridge

Carries P & H Line

Crosses Hackensack River

Locale South Kearny - Marion NJ

Maintained by Conrail
Design Lift
Opened 1930

South track functions primarily for switching intermodal trains at CSX South Kearny terminal; North track carries the P & H Line between South Kearny and Marion Junction, NJ.

Lower Hack Lift Bridge

Other name(s) Erie Lackawanna Railroad Bridge, Kearny

Carries New Jersey Transit
Crosses Hackensack River

Locale Connecting Kearny and Jersey City, New Jersey

Maintained by New Jersey Transit

Design Lift bridge Opened 1927

DB Draw (inactive, maintained in open position)

Carries One track of lower Boonton Line

Crosses Hackensack River
Locale Secaucus and Kearny
Maintained by Norfolk Southern
Design Swing bridge

Opened 1908 Closed Oct-02

Connects to Croxton Yard, could be important to freight network if Boonton Line is utilized as an alternate

route for Norfolk Southern

Upper Hack Bridge

Other name(s) Upper Hackensack Lift, Erie Lift, West Secaucus Bridge

Carries One track of NJ Transit Main Line

Crosses Hackensack River

Locale Secaucus and Lyndhurst, New Jersey

Maintained by
NJ Transit
Design
Lift bridge
Opened
Mar-59

HX Draw



### The Rail Freight Capacity and Needs Assessment to Year 2040



Carries NJ Transit Bergen County Line and Pascack Valley Line

Crosses Hackensack River

Locale Secaucus and East Rutherford, New Jersey

Maintained by NJ Transit

Design Warren through truss bascule bridge

Opened 1911

Source: Compiled by Don Lotz, January 2013

Estimating the costs of making improvements to these bridges would require information and policy decisions that are beyond the scope of this planning study. Other work completed by HDR is useful in better understanding the likely magnitude of costs to repair or rehabilitate a moveable bridge. A previously completed HDR study examined nearly 20 moveable bridges of varying types located across the nation. In that study, the lowest repair cost was \$90,000-\$150,000 to keep a bridge operational but this relatively lower level of repair runs the risk of a major failure that could cause a significant operational outage. On the other end of the spectrum, the study estimated bridge maintenance to be as high as \$3-\$5,000,000, depending on bridge condition and desired level of functionality.

### Construction of Waverly Loop

The CR Lehigh, National Docks, River and Northern Branch Lines, as well as the Chemical Coast Line utilize the Oak Island Complex. This connection would fly under the Lehigh Line where the P&H Branch parallels the NEC and then swing eastward to enable a progressive connection from the River Line and Northern Branch to Greenville and the Chemical Coast Line.

The Waverly Loop was originally conceived to provide a high-cube doublestack route between the ExpressRail terminals and the CSX River Line. This purpose became less important when it was decided instead to clear the National Docks route with partial funding from the Federal Liberty Corridor initiative. The Waverly Loop would provide redundancy and operational flexibility; for example, the Waverly Loop - P & H Line could be used in one direction for inbound trains, and the National Docks in the other direction for outbound trains. This operating flexibility could become very important in the future, as rail traffic increases.

The current estimate for this improvement, based on information obtained from the Port of New York and New Jersey, is \$27 million.



# REPORT APPENDICES

# **TABLE OF CONTENTS**

Appendix A: Interview Questions / Discussion Items

- Interview Questions
- Study Overview
- Public Open House Notification
- Public Open House Sign-in Sheet
- Public Comment Submitted

Appendix B: Data Sources

Appendix C: Corridor Maps

Appendix D: Corridor Attribute Tables

Appendix E: Rail Demand - Detailed Modeling Approach

- Detailed Modeling Approach
- Detailed Model Results
- Forecasting Future Cost Estimates

Appendix F: Passenger Demand and Ridership Forecasts

# APPENDIX A: INTERVIEW QUESTIONS / DISCUSSION ITEMS

### Interview Questions

For all interviews, the HDR team will provide the one page overview (Appendix B) of the study to the people that will be interviewed prior to the interview. When the team meets with the individuals, a general overview of the study, the timeline, objectives, etc. will be provided. After providing this overview, the HDR team will discuss the following items:

- 1. The HDR team will have maps of the railroad's system and will confirm with each of the railroads whether there have been any recent changes in aspects such as:
  - a. Operational control / responsibility on the lines
  - b. Train movement protocols on their major lines
- 2. The HDR team will review the railroad's line (specifically the Corridor Lines), and discuss:
  - a. Number of trains per day
  - b. Summary of the types of traffic (intermodal, chemicals, autos, etc)
  - c. Point-to-point freight (and passenger, if applicable) train routing
  - d. Volume of traffic on each major line
- 3. For NJT and Amtrak, the HDR team will discuss the passenger forecasts
- 4. During meetings with engineering/transportation departments, the team will obtain the following information:
  - a. Track charts
  - b. Operating timetables
  - c. Discuss any recent major improvement projects (double tracking, yard improvements, interlocking upgrades, etc)
  - d. Discuss any planned major improvement projects
  - e. Discuss any problematic grade crossings
  - f. Clearance issues
  - g. Weight restrictions
  - h. Civil restrictions
  - i. Weather-related sensitivities
- 5. Discussion on community issues number of complaints, potential work-arounds, etc
- 6. Discussion on new technologies (recent or planned use of new technologies that might have an impact on corridor capacity)
- 7. Discuss their ideas on capacity constraints
- 8. Discuss their ideas on capacity improvements
- 9. Discuss their ideas on potential locations for new corridors

Note - Study related meeting minutes are held by the NJTPA



# Rail Freight Capacity and Needs Assessment to Year 2040

Freight issues are extremely important in the NJTPA planning region, which includes thirteen counties in Northern New Jersey. The region hosts: the Port of New York and New Jersey, one of the nation's top three ports on the basis of tonnage and containers; heavily-used local, regional, and interstate truck corridors and crossings; heavy concentrations of intermodal and non-intermodal rail activity; significant national and international air cargo facilities; and hundreds of millions of square feet of warehouse/distribution space. In addition it is home to the northern most and 2<sup>rd</sup> largest refinery on the East Coast and the major terminus for two major product pipelines from the U.S. Gulf. These freight networks and facilities are essential to the economic and transportation well-being of 6.6 million residents in the NJTPA region and 20 million in the NY/NJ metropolitan statistical area, along with uncounted regional businesses. Understanding the effects and importance of rail freight is therefore critical – not only to ensure the accuracy of the regional transportation planning process, but also to effectively communicate the importance of freight movement to the region's freight stakeholders, businesses, communities, residents, and funding decision-makers.

The primary focus of the Rail Freight capacity and Needs Assessment Study to Year 2040 is the NJTPA Region's major freight Corridor Lines including the CSX River Line, Conrail Northern Branch, P&H Branch, Conrail Lehigh Line, Norfolk Southern Lehigh Line, and CSX West Trenton Line. The freight mainlines along with connecting trackage owned or operated by the major Class I railroads or regional shortline railroads was examined as an integrated network under both current conditions and future operating scenarios at ten year intervals. This effort determined the current train traffic (and class of commodity) for each major line in region and determined when each major line segment will reach capacity, or exceed it, based on current infrastructure. This is essential in a congested freight area that currently averages 150 freight trains per day with a projected unconstrained growth of 90% by 2040.

Major contributions of the study includes an inventory of current rail system conditions, development of rail demand forecasts for both freight and passenger rail for the Corridor Lines in the NJTPA region, identification of potential constraints in and an assessment of, the feasibility of new freight/passenger rail corridors.

Developed during the study was a major validation of an existing rail geodatabase containing rail line geometries and associated attribute tables. The database validation was performed using Microsoft Access as the main platform; for each line relevant to the study, multiple tables of attributes were cross-referenced against railroad sources such as time tables and track charts. In many instances, tables were found to contain incorrect or missing data, resulting in many hours dedicated to completing data for priority lines, including site visits and interviews.

The validated database was shared with NJDOT and New Jersey Transit. It will also be shared as a tool for future regional and inter-regional studies.

It is important to note that the Class One Railroads in the NJTPA Region were very forthcoming in the non-proprietary information garnered.

Public Open House Notification

Public Open House Sign-in Sheet

Public Comment Submitted



# Re Rail Freight Capacity and Needs Assessment to year 2040 Study-Open House

Dawson, Dave <DDawson@njtpa.org>

Tue, Dec 4, 2012 at 9:40 AM

To: Anthony Gamallo <agamallo@monmouthplanning.com>, Anthony Gambilonghi

<Anthony.Gambilonghi@co.middlesex.nj.us>, "Brian Appezzato (bappezzato@co.warren.nj.us)"

<bappezzato@co.warren.nj.us>, David Antonio <dantonio@essexcountynj.org>, "dorbach@co.bergen.nj.us"

<dorbach@co.bergen.nj.us>, "Doug Greenfeld (douglas@jcnj.org)" <douglas@jcnj.org>, "ebetz@ucnj.org"

<ebetz@ucnj.org>, "Hsu Naomi (hsun@jcnj.org)" <hsun@jcnj.org>, lnkyung Englehart

<ienglehart@co.monmouth.nj.us>, "Jack M. Nata (nataj@ci.newark.nj.us)" <nataj@ci.newark.nj.us>, "John Lane (jlane@hcnj.us)" <jlane@hcnj.us>, Mark Jehnke <mjehnke@co.ocean.nj.us>, "Michael Gelin

(gelinm@ci.newark.nj.us)" <gelinm@ci.newark.nj.us>, "Michael Lysicatos (mlysicatos@passaiccountynj.org)"

<mlysicatos@passaiccountynj.org>, "Saleh , Kamal (ksaleh@ucnj.org)" <ksaleh@ucnj.org>, "Sue Dziamara (sdziamara@co.hunterdon.nj.us)" <sdziamara@co.hunterdon.nj.us>, "Tom Drabic (Tdrabic@sussex.nj.us)"

<Tdrabic@sussex.nj.us>, "Ververides George (george.ververides@co.middlesex.nj.us)"

<george.ververides@co.middlesex.nj.us>, "vpecchioli@co.ocean.nj.us" <vpecchioli@co.ocean.nj.us>, "Walter Lane (lane@co.somerset.nj.us)" <lane@co.somerset.nj.us>

Cc: "Matthews, Ted" <tmatthews@njtpa.org>, "Rowinski, Jakub" <jrowinski@njtpa.org>, "Ritter, Ted"

<TRitter@njtpa.org>, "Alice Cheng (acheng@chengsolutions.com)" <acheng@chengsolutions.com>,

"Pamela.Yonkin@hdrinc.com" <Pamela.Yonkin@hdrinc.com>

# Dear Colleagues:

Thank you for your participation in the county surveys on the Rail Freight Capacity and Needs Assessment study as well as your assistance with the county listening sessions that were conducted with counties and municipal representatives with freight rail issues this fall. As the study is coming to a close, we have scheduled a public information open house to provide an opportunity for the general public to learn more about the rail freight capacity study as well as to provide comments and/or ask questions. The details for this meeting are below.

Please share this information and the study overview attached with your municipalities and members of the public. Notice of this meeting will also be circulated with NJTPA's Freight Initiatives Committee and will be publicized through the NJTPA website, Facebook page, and Twitter feed. We thank you again for your tremendous help with this study. We look forward to having a productive public open house.

Sincerely,

### David Dawson

- Public Information Open House on the NJTPA's Rail Freight Capacity Study

Newark, NJ 07102

Directions:

http://www.njtpa.org/About/Contact/DowntownNewarkMap.aspx

Security: identification. Please be prepared to sign in with the building's security desk with a government-issued form of

RSVP:

Please RSVP to acheng@chengsolutions.com or ddawson@njtpa.org.



Rail Freight Capacity 2040 Overview.pdf



#### Rail Freight Capacity and Needs Assessment to Year 2040

The North Jersey Transportation Planning Authority (NJTPA) is pleased to announce a major new freight planning initiative – the Rail Freight Capacity and Needs Assessment to Year 2040.

Freight issues are extremely important in the NJTPA planning region, which includes thirteen counties in Northern New Jersey. The region hosts: the Port of New York and New Jersey, one of the nation's top three ports on the basis of tonnage and containers; heavily-used local, regional, and interstate truck corridors and crossings; heavy concentrations of intermodal and non-intermodal rail activity; significant national and international air cargo facilities; and hundreds of millions of square feet of warehouse/distribution space. These networks and facilities are essential to the economic and transportation well-being of 6 million residents in the NJTPA region and 20 million in the NY/NJ metropolitan statistical area, along with uncounted regional businesses. Understanding the effects and importance of freight is therefore critical – not only to ensure the accuracy of the regional transportation planning process, but also to effectively communicate the importance of freight to the region's freight stakeholders, businesses, communities, residents, and funding decision-makers.

The primary focus of this study shall be the NJTPA Region's major freight Corridor Lines as follows: CSX River Line, Conrail Northern Branch, P&H Branch, Conrail Lehigh Line, Norfolk Southern Lehigh Line, and CSX West Trenton Line. The freight mainlines along with connecting trackage owned or operated by the major Class I railroads or regional shortline railroads shall be examined as an integrated network under both current conditions and future operating scenarios determining its adequacy and identifying potential upgrades and improvements needed to enable the system to meet projected future freight and passenger demands.

The project is being conducted for NJTPA by a consultant team of HDR Engineering, Inc. with Cheng Solutions LLC, and Egan Consulting Group. Key work tasks include:

- An inventory of current rail system conditions.
- Development of rail demand forecasts for both freight and passenger rail for the Corridor Lines in the NJTPA region.
- Identification of potential constraints in the Corridor Lines.
- An assessment of the feasibility of new freight/passenger rail corridors.
- An evaluation of potential capacity improvements that can be made in the Corridor Lines
- Public outreach effort to gain a better understanding of rail capacity issues facing stakeholders and communities in the NJTPA region.

For further information on this project, please contact Dave Dawson, NJTPA Project Manager at 973-639-8432 or <u>DDawson@njtpa.org</u>.







## Dec. 17 Public Information Open House on the NJTPA's Rail Freight Capacity Study

1 message

NJTPA <br/>
hmorris@njtpa.org>
Reply-To: NJTPA <br/>
hmorris@njtpa.org>

To: acheng@chengsolutions.com

Thu, Dec 6, 2012 at 8:53 AM

Email not displaying correctly? View it in your browser.



## Public Information Open House on the NJTPA's Rail Freight Capacity Study - December 17, 2012

The NJTPA will host an open house Dec. 17 to provide an opportunity for the general public to learn more about the Rail Freight Capacity and Needs Assessment to Year 2040 study. Now in its final phase, the study is examining the adequacy of the region's major freight rail corridors and identifying potential improvements needed to position the system to meet future freight and passenger demands. More information on the study is available here: <a href="http://www.njtpa.org/Plan/Element/Freight/">http://www.njtpa.org/Plan/Element/Freight/</a>
RailFreightCapacityStudy.aspx. Below are the open house details.

When:

Monday, December 17, 2012 4:00 p.m. - 7:00 p.m.

Where:

**North Jersey Transportation Planning Authority** 

One Newark Center, 17th Floor

**Corner of Raymond Road and McCarter Highway** 

Newark, NJ 07102

**Directions:** 

http://www.njtpa.org/About/Contact/DowntownNewarkMap.aspx

Security:

Please be prepared to sign in with the building's security desk with a

government-issued form of identification.

RSVP:

Please RSVP to acheng@chengsolutions.com or ddawson@njtpa.org.



You are receiving this e-mail because you opted in at our website.

<u>Unsubscribe</u> acheng@chengsolutions.com from this list | <u>Forward to a friend</u> | <u>Update your profile</u>

Our mailing address is:

NJTPA
One Newark Center, 17th Floor
Newark, NJ 07102

Add us to your address book

Copyright (C) 2012 NJTPA All rights reserved.



## REMINDER: Dec. 17 Public Information Open House on the NJTPA's Rail Freight Capacity Study

1 message

NJTPA <br/>
hmorris@njtpa.org>

Reply-To: NJTPA <br/>
bmorris@njtpa.org>
To: acheng@chengsolutions.com

Mon, Dec 17, 2012 at 9:06 AM

Email not displaying correctly? View it in your browser.



#### Reminder:

## Public Information Open House on the NJTPA's Rail Freight Capacity Study - December 17, 2012

The NJTPA will host an open house Dec. 17 to provide an opportunity for the general public to learn more about the Rail Freight Capacity and Needs Assessment to Year 2040 study. Now in its final phase, the study is examining the adequacy of the region's major freight rail corridors and identifying potential improvements needed to position the system to meet future freight and passenger demands. More information on the study is available here: <a href="http://www.njtpa.org/Plan/Element/Freight/">http://www.njtpa.org/Plan/Element/Freight/</a> RailFreightCapacityStudy.aspx. Below are the open house details.

When: Monday, December 17, 2012 4:00 p.m. - 7:00 p.m.

Where: North Jersey Transportation Planning Authority
One Newark Center, 17th Floor
Corner of Raymond Road and McCarter Highway
Newark, NJ 07102

Directions: <a href="http://www.njtpa.org/About/Contact/DowntownNewarkMap.aspx">http://www.njtpa.org/About/Contact/DowntownNewarkMap.aspx</a>

Security: Please be prepared to sign in with the building's security desk with a government-issued form of identification.

#### RSVP: Please RSVP to <u>acheng@chengsolutions.com</u> or <u>ddawson@njtpa.org</u>.

Facebook Twitter

You are receiving this e-mail because you opted in at our website.

<u>Unsubscribe</u> acheng@chengsolutions.com from this list | <u>Forward to a friend</u> | <u>Update your profile</u>

Our mailing address is:

NJTPA
One Newark Center, 17th Floor
Newark, NJ 07102

Add us to your address book

Copyright (C) 2012 NJTPA All rights reserved.

# Rail Freight Capacity & Needs Assessment Open House Public Meeting December 17, 2012 4:00-7:00 PM

Please	Print	Clearly)
1 10000	I REFE	Olour ill

NAME	COMPANY/AGENCY	CONTACT INFORMATION (EMAIL OR PHONE NUMBER)
	AFFILIATION	
1 Robert DeSanda	NJOOT	robert desundo a dot stutt. M.
2 JOHN LAWE	Hyseon Co:	JLANECHCNJ.US
3 Alice Cheng	Cheng Solutions	acherge Cheng solut. on
3 Alice Cheng 4 DON EHRENBECK		DEHRABELL @ CHONDSOWIING.
5 DON LOTZ	u u	PLOTZ @ CHENG SOLUTIONS
6 JAKUB ROWINSKI	NSTPA	JRONINSKI @NJTPA, ORG
7 JED MATTHEWS	WITPA	tmatthews@nitpa.org
8 Pamela Yorkin	HDR	funcia. yonkin@hdrine
	HNC	awillner Ohngenewic an
10 Rich Wignesui	NJTRAKIT	3
11 Chris Lamm	Cambridge Systematics	Clann@ cansys.com
12 B/// CAN/STE	Moder	WCERSSTE CHOODMONT
13 led Ritter	NOTPA	trithe nitperory
14 STEVE BROWN	PANYNT	SEROWN@ FRNYNJ.60V
15 GARY DAVIES	AFCOM	gary davies @ aecon. co
16 Tom Role	VHB	to tphelan@ vhb. com.
17		
18		
19		
20		



### NJTPA Rail Freight Capacity and Needs Assessment to the Year 2040

#### **Public Comment Form**

101	oti	on	al)
-----	-----	----	-----

Date:

Name: Andrew Willner
Address: Hugo Vou Coup. 120 5th Mrs. Ste 6, N/C 1001
Email: awillner & hugonen. com, and rew. willner & gmail.c

12-17-12

#### Please indicate:

General Comment

Comment specific to a Rail Line. Specify line or location:

comment(s): Impetent information, phenese continue to keep me informed.

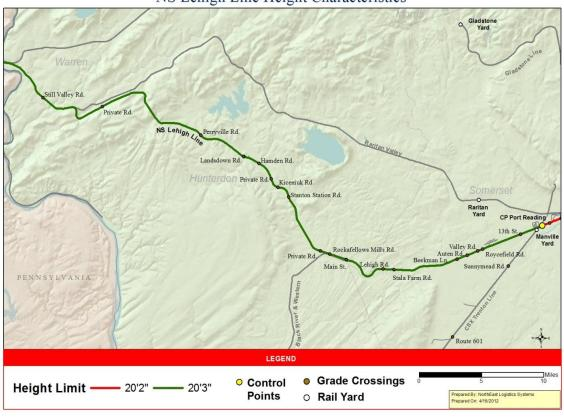
#### APPENDIX B: DATA SOURCES

- 1. Amtrak Northeast Corridor ETT 4: November 7, 2011
- 2. Conrail Philadelphia Division Track Chart 1999
- 3. Conrail ETT 9: June 20, 2011
- 4. CSX Albany Division ETT #6: October 15, 2010
- 5. NJTransit ETT 501: April 3, 2010
- 6. NJTransit ETT 601: November 6, 2011
- 7. NS Harrisburg Division Track Chart 2008
- 8. NS Harrisburg ETT 1: August 4, 2008

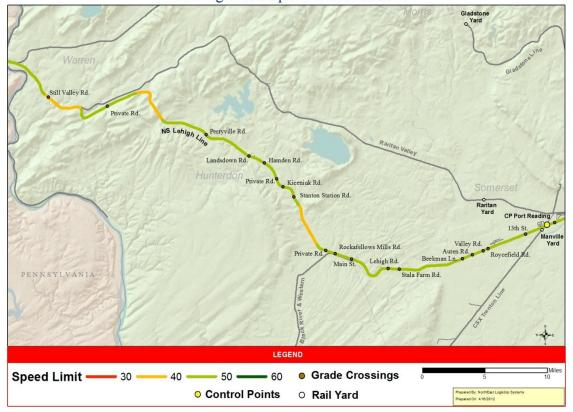
#### APPENDIX C: CORRIDOR MAPS

#### **Norfolk Southern Lehigh Line**

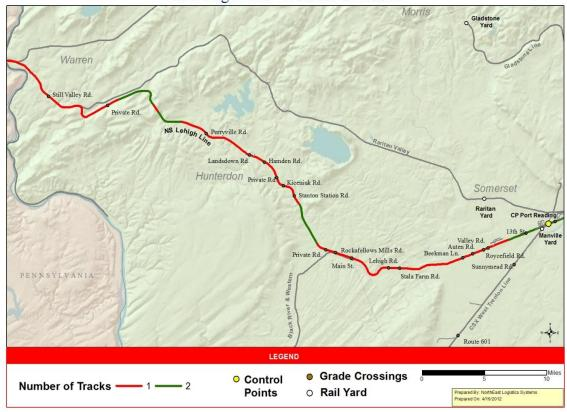
NS Lehigh Line Height Characteristics



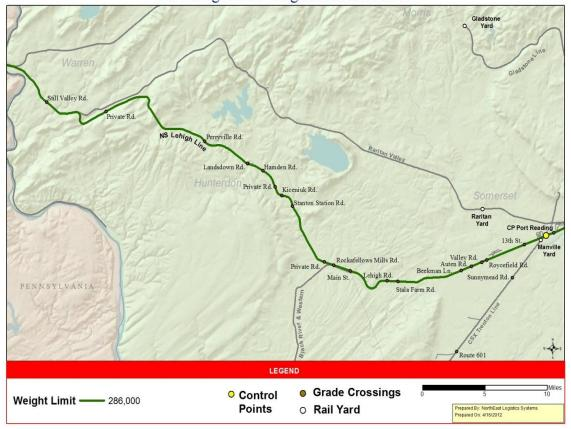
NS Lehigh Line Speed Characteristics



NS Lehigh Line - Number of Tracks

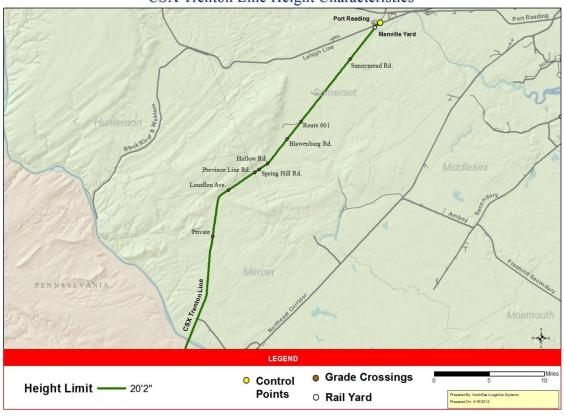




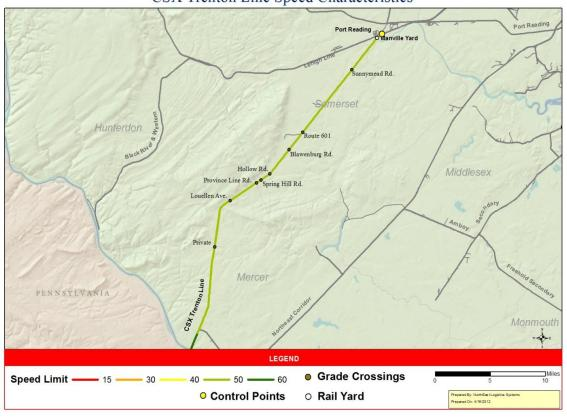


#### **CSX Trenton Line**

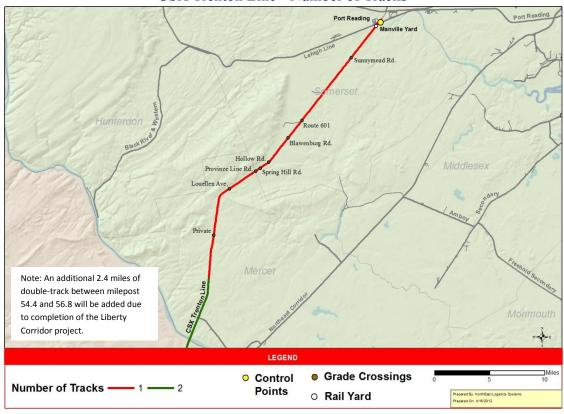




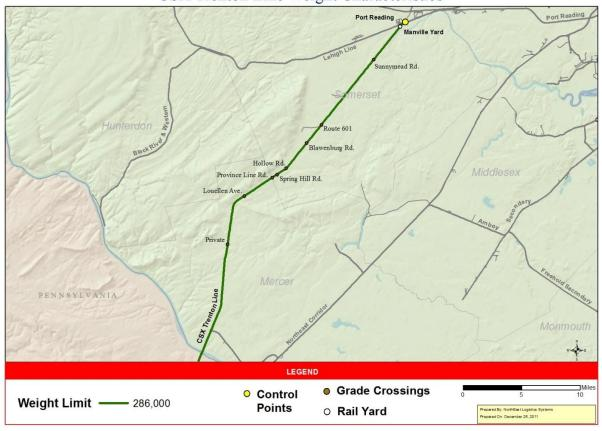
#### **CSX Trenton Line Speed Characteristics**



CSX Trenton Line - Number of Tracks

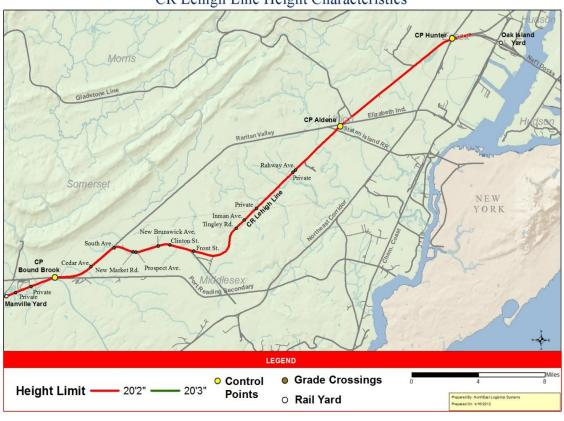


#### CSX Trenton Line Weight Characteristics

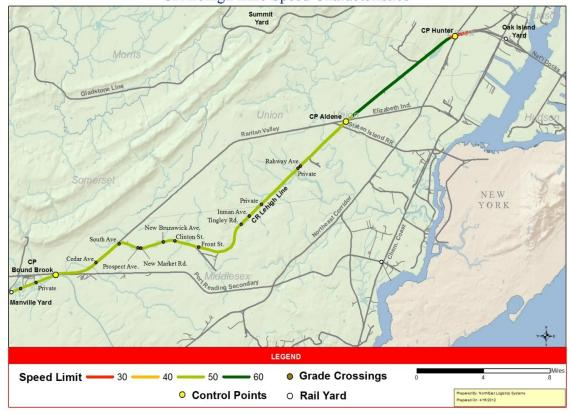


#### **Conrail Lehigh Line**

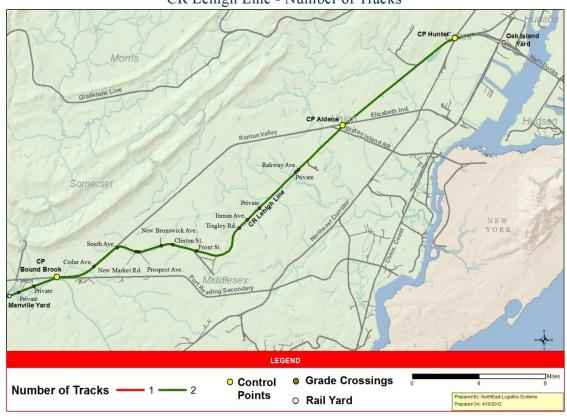
CR Lehigh Line Height Characteristics



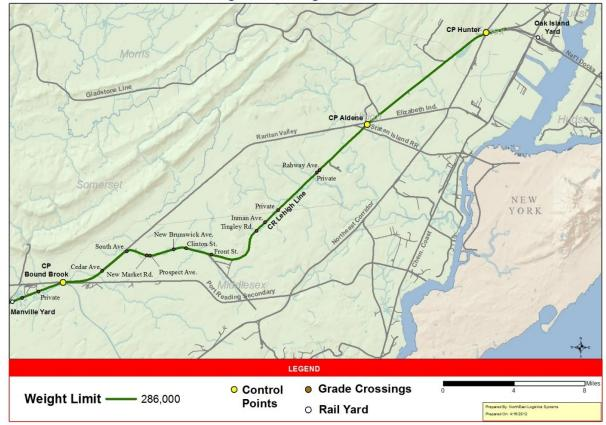
CR Lehigh Line Speed Characteristics



CR Lehigh Line - Number of Tracks

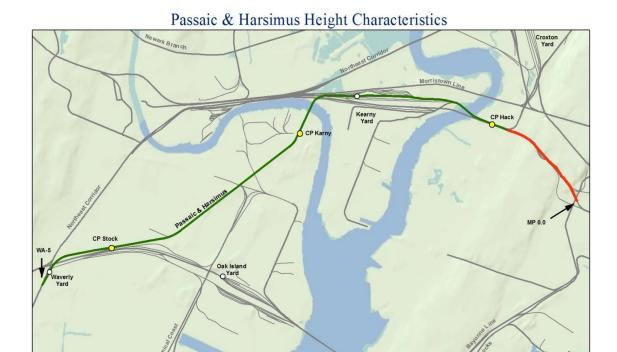






#### **Conrail P&H Line**

Height Limit —— 20'2" —



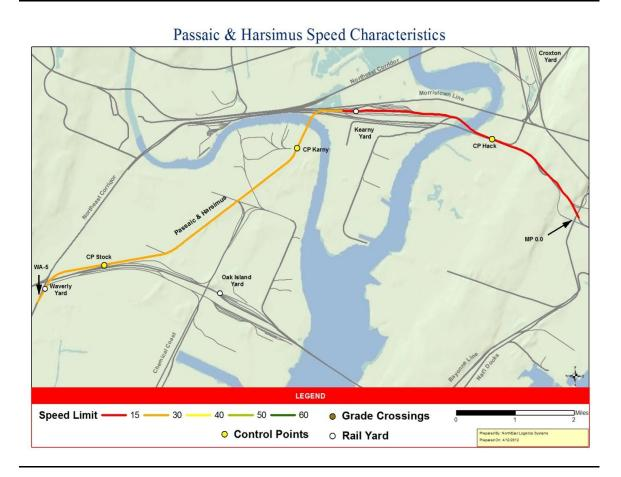
LEGEND

Control

**Points** 

Grade Crossings

O Rail Yard



Passaic & Harsimus - Number of Tracks





LEGEND

Control

**Points** 

Weight Limit \_\_\_\_\_ 286,000

Grade Crossings

O Rail Yard

Passaic & Harsimus Weight Characteristics

#### **Conrail National Docks Branch**

CR National Docks Secondary - Height Characteristics







CR National Docks Secondary - Number of Tracks



CR National Docks Secondary - Weight Characteristics



#### **Conrail Northern Branch**

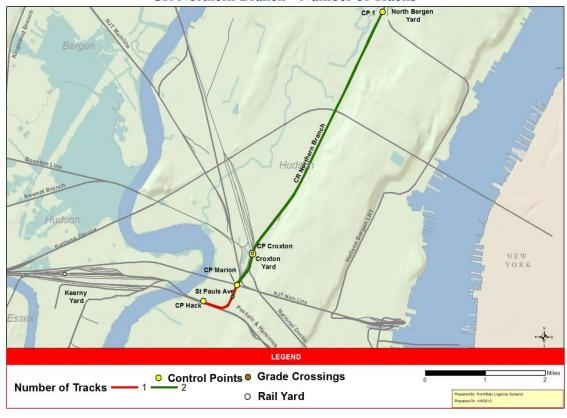




#### CR Northern Branch Speed Characteristics



CR Northern Branch - Number of Tracks

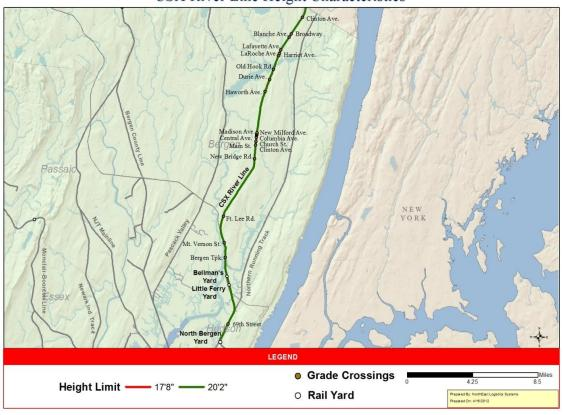


CR Northern Branch Weight Characteristics

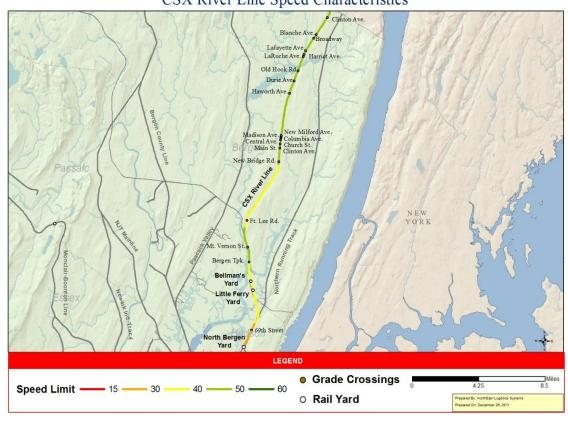


#### **CSX River Line**

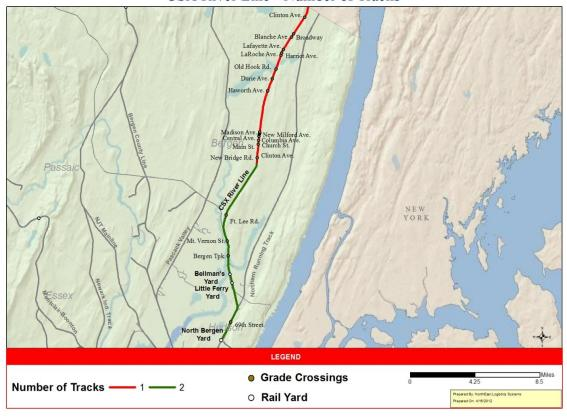
CSX River Line Height Characteristics



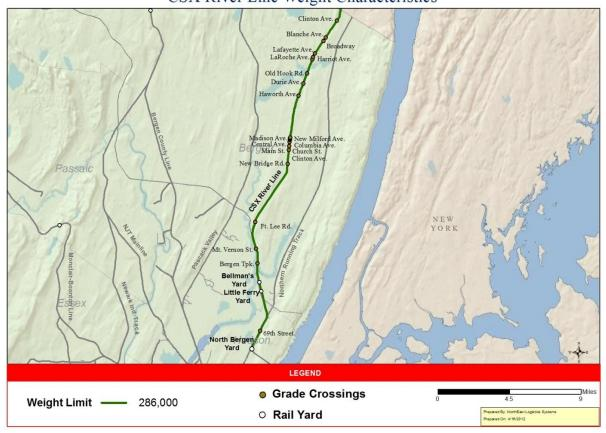
#### CSX River Line Speed Characteristics



CSX River Line - Number of Tracks



CSX River Line Weight Characteristics



#### APPENDIX D: CORRIDOR ATTRIBUTE TABLES

		I	l		T <sub>2</sub>	1
_	MP	Structure Name	Date Modified	Edited	Source	Creation Date
Pascack Valley Line		Culvert	12/5/2011	FALSE	NJ Transit Physical Characteristics 2011  NJ Transit Physical Characteristics 2011	
Pascack Valley Line Pascack Valley Line		Culvert Culvert	12/5/2011 12/5/2011	FALSE FALSE	NJ Transit Physical Characteristics 2011  NJ Transit Physical Characteristics 2011	
Pascack Valley Line		Culvert	12/5/2011	FALSE	NJ Transit Physical Characteristics 2011	
Pascack Valley Line		Culvert	12/5/2011	FALSE	NJ Transit Physical Characteristics 2011	
Pascack Valley Line		Culvert	12/5/2011	FALSE	NJ Transit Physical Characteristics 2011	
Bergen County Line		Meadowlands Parkway	12/2/2011	FALSE	NJ Transit Physical Characteristics 2011	
Bergen County Line		NJ Tpk	12/2/2011	TRUE	NJ Transit Physical Characteristics 2011	
Bergen County Line		Culvert	12/2/2011	FALSE	NJ Transit Physical Characteristics 2011	
Bergen County Line	7.15	Culvert	12/2/2011	FALSE	NJ Transit Physical Characteristics 2011	
Bergen County Line	7.18	Route 17	12/2/2011	FALSE	NJ Transit Physical Characteristics 2011	
Bergen County Line	14.08	Route 80	12/2/2011	FALSE	NJ Transit Physical Characteristics 2011	
Bergen County Line	16.29	Route 208	12/2/2011	FALSE	NJ Transit Physical Characteristics 2011	
Montclair-Boonton Line	11.06	Ridgewood Avenue	12/1/2011	FALSE	NJ Transit Physical Characteristics 2011	
Montclair-Boonton Line	15.37	Quarry Road	12/1/2011	FALSE	NJ Transit Physical Characteristics 2011	
Montclair-Boonton Line		Signal Bridge	12/1/2011	FALSE	NJ Transit Physical Characteristics 2011	
Montclair-Boonton Line		Ridge Road	12/1/2011	FALSE	NJ Transit Physical Characteristics 2011	
Montclair-Boonton Line		West Belt Parkway	12/1/2011	FALSE	NJ Transit Physical Characteristics 2011	
Lehigh Line		Route 78 SB	10/21/2011	FALSE	Conrail Philadelphia Division Track Chart 1999	
Northeast Corridor Line		South Broad St		FALSE		
Northeast Corridor Line		Bordentown Secondary		FALSE		
Northeast Corridor Line		Route 33		FALSE		-
Northeast Corridor Line		South Clinton Ave Pedestrian		FALSE FALSE		+
Northeast Corridor Line Northeast Corridor Line		Chestnut Street		FALSE		+
Northeast Corridor Line  Northeast Corridor Line		East State Street		FALSE		+
Chemical Coast Secondary		Chelsea Ave	10/26/2011	TRUE	Conrail Philadelphia Division Track Chart 1999	10/26/2011
Northeast Corridor Line		Monmouth Street	10,20,2011	FALSE	222 Finade.p.na 211.51011 Frack Chart 1555	10, 20, 2011
Northeast Corridor Line		Chambers Street		FALSE		
Northeast Corridor Line		Olden Ave		FALSE		
Northeast Corridor Line	54.83	Whithead Road		FALSE		
Northeast Corridor Line	53.47	Sloan Ave		FALSE		
Northeast Corridor Line	52.24	Route 295 West		FALSE		
Northeast Corridor Line	52.22	Route 295 East		FALSE		
Northeast Corridor Line	51.79	Youngs Road		FALSE		
Northeast Corridor Line	50.62	Quaker Bridge Road		FALSE		
Northeast Corridor Line		Clarksville Road / Route 523		FALSE		
Northeast Corridor Line		Alexander Road		FALSE		
Northeast Corridor Line		Highstown Road		FALSE		
Northeast Corridor Line		Plainsboro Road		FALSE		
Northeast Corridor Line		Scudders Mill Road		FALSE		
Northeast Corridor Line		Schalks Road		FALSE		
Northeast Corridor Line		Tower Road		FALSE FALSE		
Northeast Corridor Line Northeast Corridor Line		Ridge Road Major Road		FALSE		
Northeast Corridor Line		Adams Lane		FALSE		
Northeast Corridor Line		Route 1		FALSE		
Northeast Corridor Line		How Lande		FALSE		
Northeast Corridor Line		Sanford Street		FALSE		
Northeast Corridor Line		C. Kilmer Pedestrian Bridge		FALSE		
Northeast Corridor Line		Route 287 East		FALSE		
Northeast Corridor Line		Route 287 West		FALSE		
Northeast Corridor Line		Bridge Street		FALSE		
Northeast Corridor Line		Colonia Blvd		FALSE		
Northeast Corridor Line	16.28	NYS&W Staten Island Branch		FALSE		
Northeast Corridor Line		Park Ave		FALSE		
Northeast Corridor Line		Hand Place		FALSE		
Northeast Corridor Line		Haynes Ave		FALSE		
Northeast Corridor Line		Route 22		FALSE		
Northeast Corridor Line		Route 22		FALSE		
Northeast Corridor Line		Route 78		FALSE		
Northeast Corridor Line		Route 78		FALSE		_
Northeast Corridor Line		Lehigh Line		FALSE		
Northeast Corridor Line		State Highway 21		FALSE		
Northeast Corridor Line		State Highway 21		FALSE		-
Northeast Corridor Line		Conrail		FALSE		
Northeast Corridor Line		NJ Turnpike		FALSE		+
Northeast Corridor Line		Route 1 NYSWRY	12/2/2011	FALSE	NITransit ETT 601: November 6, 2011	+
Main Line Main Line		Lincoln Ave	12/2/2011	FALSE FALSE	NJTransit ETT 601: November 6, 2011 NJTransit ETT 601: November 6, 2011	
		Route 208	12/2/2011	FALSE	NJTransit ETT 601: November 6, 2011	
	1 ♀ ♀					
Main Line						
	23.08	Wycoff Ave Footbridge	12/2/2011 12/2/2011 12/2/2011	FALSE FALSE	NJTransit ETT 601: November 6, 2011 NJTransit ETT 601: November 6, 2011	

Line_Name	MP	Structure Name	Date Modified	Edited	Source	Creation Date
Main Line		NYS Thruway	12/2/2011	FALSE	NJTransit ETT 601: November 6, 2011	Creation Date
Montclair Line		7th Ave	12/1/2011	1	NJ Transit Physical Characteristics 2011	
Montclair Line		N 9th St	12/1/2011		NJ Transit Physical Characteristics 2011  NJ Transit Physical Characteristics 2011	
			12/1/2011	FALSE	·	
Montclair Line		6th Ave		1	NJ Transit Physical Characteristics 2011	
Montclair Line		Arlington Ave	12/1/2011	FALSE	NJ Transit Physical Characteristics 2011	
Montclair Line		Watessing Ave	12/1/2011	FALSE	NJ Transit Physical Characteristics 2011	
Montclair Line		Orange St	12/1/2011	FALSE	NJ Transit Physical Characteristics 2011	
Montclair Line		Garden State Parkway	12/1/2011	FALSE	NJ Transit Physical Characteristics 2011	
Montclair Line		JFK Boulevard	12/1/2011	FALSE	NJ Transit Physical Characteristics 2011	
Montclair Line		Ridgewood Ave	12/1/2011	FALSE	NJ Transit Physical Characteristics 2011	
Montclair Line		Freeman Parkway	12/1/2011	FALSE	NJ Transit Physical Characteristics 2011	
Montclair Line		Bloomfield Ave	12/1/2011	FALSE	NJ Transit Physical Characteristics 2011	
Morristown Line		Tonelle Avenue	10/19/2011	FALSE	NJ Transit Physical Characteristics 2005	
Morristown Line	3.6	Route 7	10/19/2011	FALSE	NJ Transit Physical Characteristics 2005	
Morristown Line		M.M.C. Ped Overpass	10/19/2011	FALSE	NJ Transit Physical Characteristics 2005	
Morristown Line	5	New Jersey Turnpike	10/19/2011	FALSE	NJ Transit Physical Characteristics 2005	
Morristown Line	5.22	Amtrak	10/19/2011	FALSE	NJ Transit Physical Characteristics 2005	
Morristown Line	8.22	Nesbilt Street	10/19/2011	TRUE	NJ Transit Physical Characteristics 2005	
Morristown Line	8.27	Clifton Avenue	10/19/2011	FALSE	NJ Transit Physical Characteristics 2005	
Morristown Line	8.43	Route 58	10/19/2011	TRUE	NJ Transit Physical Characteristics 2005	
Morristown Line	8.54	Route 280	10/19/2011	FALSE	NJ Transit Physical Characteristics 2005	
Morristown Line	8.5	Newark Subway	10/19/2011	TRUE	NJ Transit Physical Characteristics 2005	
Morristown Line		1st Street	10/19/2011	FALSE	NJ Transit Physical Characteristics 2005	
Morristown Line		2nd Street	10/19/2011	FALSE	NJ Transit Physical Characteristics 2005	
Morristown Line		3rd Street	10/19/2011	FALSE	NJ Transit Physical Characteristics 2005	
Morristown Line		4th Street	10/19/2011	FALSE	NJ Transit Physical Characteristics 2005	
Morristown Line		5th Street	10/19/2011	FALSE	NJ Transit Physical Characteristics 2005	1
Morristown Line	1	6th Street	10/19/2011	FALSE	NJ Transit Physical Characteristics 2005	
Morristown Line		7th Street	10/19/2011	FALSE	NJ Transit Physical Characteristics 2005	
Morristown Line		Roseville Avenue	10/19/2011	TRUE	NJ Transit Physical Characteristics 2005	
Morristown Line		Bathgate Place	10/19/2011	FALSE	NJ Transit Physical Characteristics 2005	
Morristown Line		Footbridge		FALSE	NJ Transit Physical Characteristics 2005	
			10/19/2011	FALSE	<del>'</del>	+
Morristown Line		Footbridge	10/19/2011	1	NJ Transit Physical Characteristics 2005	
Morristown Line		7th Avenue	10/19/2011	TRUE	NJ Transit Physical Characteristics 2005	
Morristown Line		Footbridge	10/19/2011	FALSE	NJ Transit Physical Characteristics 2005	
Morristown Line		Footbridge	10/19/2011	FALSE	NJ Transit Physical Characteristics 2005	
Morristown Line		Newark Drawbridge Passaic River	10/19/2011	TRUE	NJ Transit Physical Characteristics 2005	
Morristown Line		Montrose Avenue	10/19/2011	FALSE	NJ Transit Physical Characteristics 2005	
Morristown Line		Wyoming Avenue	10/19/2011	FALSE	NJ Transit Physical Characteristics 2005	
Morristown Line		Summit Avenue	10/19/2011	FALSE	NJ Transit Physical Characteristics 2005	
Morristown Line		Footbridge	10/19/2011	FALSE	NJ Transit Physical Characteristics 2005	
Morristown Line		Maple Avenue	10/19/2011	FALSE	NJ Transit Physical Characteristics 2005	
Morristown Line	20.34	Springfield Avenue	10/19/2011	TRUE	NJ Transit Physical Characteristics 2005	
Morristown Line	20.88	High Street	10/19/2011	FALSE	NJ Transit Physical Characteristics 2005	
Morristown Line		Union Hill Road	10/19/2011	FALSE	NJ Transit Physical Characteristics 2005	
Morristown Line	24.96	Samson Road	10/19/2011	FALSE	NJ Transit Physical Characteristics 2005	
Morristown Line	25.87	Footbridge	10/19/2011	FALSE	NJ Transit Physical Characteristics 2005	
Morristown Line	26.79	Danforth Road	10/19/2011	FALSE	NJ Transit Physical Characteristics 2005	
Morristown Line	31.48	Hanover Avenue	10/19/2011	FALSE	NJ Transit Physical Characteristics 2005	
Morristown Line	32.57	Watcing Creek	10/19/2011	FALSE	NJ Transit Physical Characteristics 2005	
Morristown Line	33.34	Creek	10/19/2011		NJ Transit Physical Characteristics 2005	
Morristown Line	33.74	Route 10	10/19/2011	FALSE	NJ Transit Physical Characteristics 2005	
Morristown Line		Franklin Avenue	10/19/2011		NJ Transit Physical Characteristics 2005	
Morristown Line		Rockaway Road	10/19/2011		NJ Transit Physical Characteristics 2005	
Morristown Line		Salem Street	10/19/2011		NJ Transit Physical Characteristics 2005	
Morristown Line		Prospect Street	10/19/2011		NJ Transit Physical Characteristics 2005	
Morristown Line		Blackwell Street	10/19/2011		NJ Transit Physical Characteristics 2005	
Morristown Line		Route 46	10/19/2011		NJ Transit Physical Characteristics 2005	1
Morristown Line		Conrail	10/19/2011		NJ Transit Physical Characteristics 2005	1
Morristown Line		Main Street	10/19/2011	FALSE	NJ Transit Physical Characteristics 2005	
Morristown Line		Route 80	10/19/2011	FALSE	NJ Transit Physical Characteristics 2005	+
Morristown Line		Landing Road	10/19/2011	FALSE	NJ Transit Physical Characteristics 2005  NJ Transit Physical Characteristics 2005	+
		_				1
Morristown Line		Route 206	10/19/2011	FALSE	NJ Transit Physical Characteristics 2005	1
Morristown Line		Bilbys Road	10/19/2011	FALSE	NJ Transit Physical Characteristics 2005	+
Montclair-Boonton Line		County Road	12/1/2011		NJ Transit Physical Characteristics 2011	1
Montclair-Boonton Line		Wooten Street	12/1/2011	FALSE	NJ Transit Physical Characteristics 2011	+
Montclair-Boonton Line		Main Street	12/1/2011	FALSE	NJ Transit Physical Characteristics 2011	1
Montclair-Boonton Line		Fanny Road	12/1/2011		NJ Transit Physical Characteristics 2011	
Montclair-Boonton Line		Foxhill Road	12/1/2011		NJ Transit Physical Characteristics 2011	1
	33.34	Route 80	12/1/2011	FALSE	NJ Transit Physical Characteristics 2011	
Montclair-Boonton Line			42/4/2044	FALSE	NJ Transit Physical Characteristics 2011	1
Montclair-Boonton Line Gladstone Line	20.11	Footbridge	12/1/2011	FALSE	NJ Transit Physical Characteristics 2011	
		Footbridge Maple Ave	12/1/2011		NJ Transit Physical Characteristics 2011	
Gladstone Line	20.18			FALSE		

Line_Name	MP	Structure Name	Date Modified	Edited	Source	Creation Date
Gladstone Line	1	High Street	12/1/2011	FALSE	NJ Transit Physical Characteristics 2011	Creation Date
Gladstone Line		Springfield Ave	12/1/2011		NJ Transit Physical Characteristics 2011	+
Gladstone Line		Valley Road	12/1/2011		NJ Transit Physical Characteristics 2011	_
Gladstone Line		Route 512	12/1/2011		NJ Transit Physical Characteristics 2011	+
Main Line		Amtrak	12/1/2011		NJTransit ETT 601: November 6, 2011	+
	1		12/2/2011			+
Main Line		NJ Turnpike			NJTransit ETT 601: November 6, 2011	+
Main Line	1	NJ Turnpike	12/2/2011	FALSE	NJTransit ETT 601: November 6, 2011	_
Main Line		Kingsland Tunnel	12/2/2011		NJTransit ETT 601: November 6, 2011	_
Main Line		Ridge Road	12/2/2011		NJTransit ETT 601: November 6, 2011	_
Main Line		Route 3	12/2/2011	FALSE	NJTransit ETT 601: November 6, 2011	_
Main Line		Route 3 Ramp	12/2/2011		NJTransit ETT 601: November 6, 2011	
Main Line		Broadway	12/2/2011		NJTransit ETT 601: November 6, 2011	
Main Line	-	Route 46	12/2/2011	FALSE	NJTransit ETT 601: November 6, 2011	
Main Line		Garden State Parkway	12/2/2011	FALSE	NJTransit ETT 601: November 6, 2011	
Main Line		Garden State Parkway	12/2/2011		NJTransit ETT 601: November 6, 2011	_
Main Line	14.26	Hazel Street	12/2/2011	FALSE	NJTransit ETT 601: November 6, 2011	
Main Line	15.11	Route 80	12/2/2011	FALSE	NJTransit ETT 601: November 6, 2011	
Raritan Valley Line	66.51	Pine Hollow Road	11/12/2011	FALSE	NS Harrisburg Division Track Chart 2008	
Raritan Valley Line	66.09	Welsh's Road	11/12/2011	FALSE	NS Harrisburg Division Track Chart 2008	
Raritan Valley Line	63.86	Route 78	11/12/2011	FALSE	NS Harrisburg Division Track Chart 2008	
Raritan Valley Line	63.85	Route 78	11/12/2011	FALSE	NS Harrisburg Division Track Chart 2008	
Raritan Valley Line	59.67	Iron Bridge Road	11/12/2011	FALSE	NJ Transit Physical Characteristics 2005	
Raritan Valley Line	56.55	Route 31	11/12/2011	FALSE	NJ Transit Physical Characteristics 2005	
Raritan Valley Line	52.89	Cregar Road	11/12/2011	FALSE	NJ Transit Physical Characteristics 2005	
Raritan Valley Line		Route 78 WB	11/12/2011	FALSE	NJ Transit Physical Characteristics 2005	
Raritan Valley Line	49.66	Route 78 EB	11/12/2011	FALSE	NJ Transit Physical Characteristics 2005	
Raritan Valley Line		Route 22	11/12/2011		NJ Transit Physical Characteristics 2005	
Raritan Valley Line	1	Round Valley	11/12/2011	FALSE	NJ Transit Physical Characteristics 2005	1
Raritan Valley Line		River Road	11/12/2011	FALSE	NJ Transit Physical Characteristics 2005	
Raritan Valley Line	1	Findeme Avenue	11/12/2011		NJ Transit Physical Characteristics 2005	
Raritan Valley Line	1	Temill Road	11/12/2011		NJ Transit Physical Characteristics 2005	
Raritan Valley Line	1	Central Avenue	11/12/2011	FALSE	NJ Transit Physical Characteristics 2005	1
Raritan Valley Line		Footbridge	11/12/2011	FALSE	NJ Transit Physical Characteristics 2005	_
Raritan Valley Line		Martine Avenue	11/12/2011		NJ Transit Physical Characteristics 2005	+
Raritan Valley Line		Tuttle Parkway	11/12/2011	FALSE	NJ Transit Physical Characteristics 2005	_
Raritan Valley Line		Garden State Parkway	11/12/2011		NJ Transit Physical Characteristics 2005	_
N. Jersey Coast Ln (So.)		JCP&L Road	12/1/2011		NJ Transit Physical Characteristics 2003	+
N. Jersey Coast Ln (So.)		Conrail	12/1/2011	TRUE	NJ Transit Physical Characteristics 2011	
					,	+
N. Jersey Coast Ln (So.)		Footbridge	12/1/2011	TRUE	NJ Transit Physical Characteristics 2011	_
N. Jersey Coast Ln (So.)		Footbridge / John Street	12/1/2011		NJ Transit Physical Characteristics 2011	_
N. Jersey Coast Ln (So.)		Borderntown Avenue	12/1/2011	TRUE	NJ Transit Physical Characteristics 2011	
N. Jersey Coast Ln (So.)	1	Route 35	12/1/2011	TRUE	NJ Transit Physical Characteristics 2011	
N. Jersey Coast Ln (So.)		Lawerence Road	12/1/2011		NJ Transit Physical Characteristics 2011	_
N. Jersey Coast Ln (Mid)		Hall Ave	12/1/2011	TRUE	NJ Transit Physical Characteristics 2011	
N. Jersey Coast Ln (Mid)		Washington St	12/1/2011		NJ Transit Physical Characteristics 2011	_
N. Jersey Coast Ln (Mid)		Perth Amboy Br CR	12/1/2011		NJ Transit Physical Characteristics 2011	_
N. Jersey Coast Ln (So.)	+	Bownes Road	12/1/2011		NJ Transit Physical Characteristics 2011	
N. Jersey Coast Ln (So.)	24.24	Park Avenue	12/1/2011		NJ Transit Physical Characteristics 2011	
N. Jersey Coast Ln (So.)	24.83	Norwood Avenue	12/1/2011		NJ Transit Physical Characteristics 2011	
N. Jersey Coast Ln (So.)		Sydney Avenue	12/1/2011	FALSE	NJ Transit Physical Characteristics 2011	
N. Jersey Coast Ln (So.)	29.81	Sylvania Aveune	12/1/2011	FALSE	NJ Transit Physical Characteristics 2011	
Pascack Valley Line	8.7	Foot Bridge	12/5/2011	FALSE	NJ Transit Physical Characteristics 2011	12/05/2011
Pascack Valley Line		Paterson Plank Road	12/5/2011	FALSE	NJ Transit Physical Characteristics 2011	12/05/2011
Pascack Valley Line	9.79	Moonachie Avenue	12/5/2011	FALSE	NJ Transit Physical Characteristics 2011	12/05/2011
Pascack Valley Line	11.47	Route 46	12/5/2011	FALSE	NJ Transit Physical Characteristics 2011	12/05/2011
Pascack Valley Line	11.92	Route 80	12/5/2011	FALSE	NJ Transit Physical Characteristics 2011	12/05/2011
Pascack Valley Line	13.09	NYS&W Railroad	12/5/2011		NJ Transit Physical Characteristics 2011	12/05/2011
Pascack Valley Line	14.78	Route 4	12/5/2011		NJ Transit Physical Characteristics 2011	12/05/2011
Amboy Secondary		South River	10/26/2011		Conrail Philadelphia Division Track Chart 1999	10/26/2011
Northeast Corridor Line		Cooper St / Centre St	·	FALSE	·	
Lehigh Line		North Broad St	10/21/2011	FALSE	Conrail Philadelphia Division Track Chart 1999	10/21/2011
Montclair-Boonton Line		Singac Brook	12/1/2011		NJ Transit Physical Characteristics 2011	12/01/2011
Pascack Valley Line		Culvert	12/5/2011		NJ Transit Physical Characteristics 2011	12/05/2011
Morristown Line		Scotland Road	10/19/2011		NJ Transit Physical Characteristics 2005	10/19/2011
Morristown Line		Morris Avenue	10/19/2011		NJ Transit Physical Characteristics 2005	10/19/2011
Morristown Line		Normandy Parkway	10/19/2011		NJ Transit Physical Characteristics 2005	10/19/2011
INICITIATOWIT LITTE			10/19/2011			_
			107 197 7011	TRUE	NJ Transit Physical Characteristics 2005	10/19/2011
Morristown Line	40.5	Dewey Avenue		TDUE	NII Transit Dhysical Characteristics 2005	10/10/2011
Morristown Line Morristown Line	40.5 48.4	Route 80	10/19/2011		NJ Transit Physical Characteristics 2005	10/19/2011
Morristown Line Morristown Line Lehigh Line	40.5 48.4 9.11	Route 80 Route 1/9 NB	10/19/2011 10/21/2011	TRUE	Conrail Philadelphia Division Track Chart 1999	10/21/2011
Morristown Line Morristown Line Lehigh Line Lehigh Line	40.5 48.4 9.11 9.22	Route 80 Route 1/9 NB Route 1/9 SB	10/19/2011 10/21/2011 10/21/2011	TRUE TRUE	Conrail Philadelphia Division Track Chart 1999 Conrail Philadelphia Division Track Chart 1999	10/21/2011 10/21/2011
Morristown Line Morristown Line Lehigh Line Lehigh Line Lehigh Line	40.5 48.4 9.11 9.22 10.64	Route 80 Route 1/9 NB Route 1/9 SB Route 21	10/19/2011 10/21/2011 10/21/2011 10/21/2011	TRUE TRUE TRUE	Conrail Philadelphia Division Track Chart 1999 Conrail Philadelphia Division Track Chart 1999 Conrail Philadelphia Division Track Chart 1999	10/21/2011 10/21/2011 10/21/2011
Morristown Line Morristown Line Lehigh Line Lehigh Line Lehigh Line Lehigh Line	40.5 48.4 9.11 9.22 10.64 11.18	Route 80 Route 1/9 NB Route 1/9 SB Route 21 Route 78 NB	10/19/2011 10/21/2011 10/21/2011 10/21/2011 10/21/2011	TRUE TRUE TRUE TRUE	Conrail Philadelphia Division Track Chart 1999 Conrail Philadelphia Division Track Chart 1999 Conrail Philadelphia Division Track Chart 1999 Conrail Philadelphia Division Track Chart 1999	10/21/2011 10/21/2011 10/21/2011 10/21/2011
Morristown Line Morristown Line Lehigh Line Lehigh Line Lehigh Line	40.5 48.4 9.11 9.22 10.64 11.18 12.73	Route 80 Route 1/9 NB Route 1/9 SB Route 21	10/19/2011 10/21/2011 10/21/2011 10/21/2011	TRUE TRUE TRUE TRUE TRUE TRUE	Conrail Philadelphia Division Track Chart 1999 Conrail Philadelphia Division Track Chart 1999 Conrail Philadelphia Division Track Chart 1999	10/21/2011 10/21/2011 10/21/2011

Length Lime	Line_Name	MP	Structure Name	Date Modified	Edited	Source	Creation Date
Leefing Like  2.4.8.1 Quar Tree Ave  1021/2011 TSUL Conneal Philosophical Decision Frack Chart 1999 10/21/2011 Leefing Like  2.2.4.1 Quarter Service  1021/2011 TSUL Conneal Philosophical Decision Frack Chart 1999 10/21/2011 Leefing Like  2.2.4.1 Quarter Service  2.2.4.1 Quarter Service  2.2.4.1 Quarter Service  2.2.4.2 Quarter Service  3.2.4	_	19.48	Central Ave	10/21/2011		Conrail Philadelphia Division Track Chart 1999	10/21/2011
Length Line  2.55 Lakerie Average  2.55 Lakerie Average  2.55 Lakerie Average  2.55 Lakerie Average  1.1917/2011  1.191 Lakerie Average  2.55 Lakerie Average  1.1921/2011  1.191 Lakerie Average  1.1921/2011  1.19	Lehigh Line	21.22	Lake Ave	10/21/2011	TRUE	Conrail Philadelphia Division Track Chart 1999	10/21/2011
Length Line	Lehigh Line	24.81	Oak Tree Ave	10/21/2011	TRUE	Conrail Philadelphia Division Track Chart 1999	10/21/2011
Lesting Liver  2	Lehigh Line	25.24	Park Ave	10/21/2011	TRUE	Conrail Philadelphia Division Track Chart 1999	10/21/2011
Meandown Sanch Number   1.19   5 New PT75   27/9/2017   FRUE   Cornal Philadelphia Delisson Track Chart 1999   27/9/2012   FRUE   Six Furnishing Delisson Track Chart 2008   27/9/2012	Lehigh Line	_			TRUE	Conrail Philadelphia Division Track Chart 1999	
Washington Secondary	Lehigh Line					Conrail Philadelphia Division Track Chart 1999	
Weshington Secondary 98.3 zil Dirt Rid 22/70/2012 TRUE 165 Farrishtong Division Track Chart 2008 20/70/2012 Weshington Secondary 98.2 zil Dirt Rid 22/70/2012 TRUE 165 Farrishtong Division Track Chart 2008 20/70/2012 Weshington Secondary 93.2 zil Dirt Rid 22/70/2012 TRUE 165 Farrishtong Division Track Chart 2008 20/70/2012 Weshington Secondary 93.2 zil Dirt Rid 22/70/2012 TRUE 165 Farrishtong Division Track Chart 2008 20/70/2012 Weshington Secondary 93.1 zil Dirk Yes Rid 22/70/2012 TRUE 165 Farrishtong Division Track Chart 2008 20/70/2012 Weshington Secondary 93.1 zil Dirk Yes Rid 22/70/2012 TRUE 165 Farrishtong Division Track Chart 2008 20/70/2012 Weshington Secondary 93.1 zil Marin Sci 22/70/2012 TRUE 165 Farrishtong Division Track Chart 2008 20/70/2012 Weshington Secondary 93.1 zil Marin Sci 22/70/2012 TRUE 165 Farrishtong Division Track Chart 2008 20/70/2012 Weshington Secondary 93.1 zil Marin Sci 22/70/2012 TRUE 165 Farrishtong Division Track Chart 2008 20/70/2012 Weshington Secondary 93.0 zil Marin Sci 22/70/2012 TRUE 165 Farrishtong Division Track Chart 2008 20/70/2012 Weshington Secondary 93.0 zil Marin Sci 22/70/2012 TRUE 165 Farrishtong Division Track Chart 2008 20/70/2012 Weshington Secondary 93.0 zil Marin Sci 22/70/2012 TRUE 165 Farrishtong Division Track Chart 2008 20/70/2012 Weshington Secondary 93.0 zil Sci 23/70/2012 TRUE 165 Farrishtong Division Track Chart 2008 20/70/2012 Weshington Secondary 93.0 zil Sci 23/70/2012 TRUE 165 Farrishtong Division Track Chart 2008 20/70/2012 TRUE 165	Meadows Branch Number 1		i e				
Weshington Secondary 9.23 Dirt Rd 92/90/2012 Weshington Secondary 7.25 Dirt Rd 92/90/2012 Weshington Secondary 7.25 Dirt Rd 92/90/2012 Weshington Secondary 9.25 Dirt Rd 92/90/2012 Weshington Secondary	Washington Secondary						
Weshington Secondary 63.23 (Dirt Rd 92/97/012) TRUE (INSTITUTION OF CONTROL O							
Washington Scondary							
Washington Secondary						S	
Washington Secondary   63-75   58-67   297-7012   TMUE   No. 1							
Washington Secondary   69.78 St 57	,	_				S	
Washington Secondary							
Washington Secondary  78.06 fil 2.2 k  2.29/2012 TRUE  8.1 starsburg Devision Frack Chart 2008  2.09/2012 Washington Secondary  78.06 fil 2.2 k  2.29/2012 TRUE  8.1 starsburg Devision Frack Chart 2008  2.09/2012 Washington Secondary  78.06 fil 2.2 k  2.2 s 2.29/2012 TRUE  8.2 starsburg Devision Frack Chart 2008  2.09/2012 Washington Secondary  78.06 fil 2.2 k  2.2 s 2.29/2012 TRUE  8.2 starsburg Devision Frack Chart 2008  2.09/2012 Washington Secondary  9.0 s 2.0 s 2.2 s 2.29/2012 TRUE  8.2 starsburg Devision Frack Chart 2008  2.09/2012 TRUE  8.3 starsburg Devision Frack Chart 2008  2.09/2012 TRUE  8.4 starsburg Devision Frack Chart 2008  2.09/2012 TRUE  8.4 starsburg D							
Washington Secondary							
Washington Secondary  78.06 filt 22 5 27/9/2012 TRUE Washington Secondary 78.06 filt 22 5 27/9/2012 TRUE Washington Secondary 80.21 5 Main St 80.22 5							
Washington Secondary							
Washington Secondary   0.82   S. Alamis   27/9/2012   TRUL   NS Harrisburg Division Track Chart 2008   2/09/2012   Northern Branch   0.57   State Hwy Route 25   27/8/2012   TRUL   SIS Harrisburg Division Track Chart 2008   2/09/2012   Northern Branch   0.57   State Hwy Route 25   27/8/2012   TRUL   SIS   27/8/2012   T							
Portland Scondary   0.82 US 22							
Northern Branch		_					
Lehigh Line	Northern Branch				TRUE		
Lehigh Line	Northern Branch	5.45	NJ Transit		TRUE		
Lehigh Line	Lehigh Line	30.98	Mountain Ave	10/21/2011	TRUE	Conrail Philadelphia Division Track Chart 1999	10/21/2011
Lehigh Line  8.66 IN Turnpike  9.10/21/2011  19.49 South Branch fid 10/25/2011  19.40 Sharrisburg Division Track Chart 2008 10/25/2011  19.40	Lehigh Line	34.1	Route 287	10/21/2011	TRUE	Conrail Philadelphia Division Track Chart 1999	10/21/2011
Lehigh Line	Lehigh Line	7.88	Doremus Ave	10/21/2011	TRUE	Conrail Philadelphia Division Track Chart 1999	10/21/2011
Leshigh Line	Lehigh Line	8.66	NJ Turnpike	10/21/2011	TRUE	Conrail Philadelphia Division Track Chart 1999	10/21/2011
Lehigh Line	Lehigh Line	_		10/25/2011	TRUE	NS Harrisburg Division Track Chart 2008	10/25/2011
Lehigh Line	Lehigh Line					NS Harrisburg Division Track Chart 2008	10/25/2011
Lehigh Line							
Lehigh Line							
Lehigh Line							
Lehigh Line			i i				
Lehigh Line							
Lehigh Line							
Lehigh Line							
Lehigh Line							
Lehigh Line							
Lehigh Line							
Lehigh Line							
Lehigh Line         74.69 Kent St         10/25/2011         TRUE         NS Harrisburg Division Track Chart 2008         10/25/2011           Jehigh Line         76.4 Main St         10/25/2011         TRUE         NS Harrisburg Division Track Chart 2008         10/25/2011           Passaic & Harsimus Branch         2.55 Waldo Ave         10/25/2011         TRUE         Conrail Philadelphia Division Track Chart 1999         10/25/2011           Passaic & Harsimus Branch         2.64 Chestnut St         10/25/2011         TRUE         Conrail Philadelphia Division Track Chart 1999         10/25/2011           Passaic & Harsimus Branch         2.86 Sumit Ave         10/25/2011         TRUE         Conrail Philadelphia Division Track Chart 1999         10/25/2011           Passaic & Harsimus Branch         3.02 JFK Blvd         10/25/2011         TRUE         Conrail Philadelphia Division Track Chart 1999         10/25/2011           Passaic & Harsimus Branch         3.05 IN J Turnpike         10/25/2011         TRUE         Conrail Philadelphia Division Track Chart 1999         10/25/2011           Passaic & Harsimus Branch         3.05 IN J Turnpike         10/25/2011         TRUE         Conrail Philadelphia Division Track Chart 1999         10/25/2011           Passaic & Harsimus Branch         1.62 South St         10/25/2011         TRUE         Conrail Philadelphia Division Track Chart 1999<			·			Ç	
Lehigh Line	ŭ					Ü	
Passaic & Harsimus Branch         2.55         Waldo Ave         10/25/2011         TRUE         Conrail Philadelphia Division Track Chart 1999         10/25/2011           Passaic & Harsimus Branch         2.64         Chestnut St         10/25/2011         TRUE         Conrail Philadelphia Division Track Chart 1999         10/25/2011           Passaic & Harsimus Branch         2.86         Sumit Ave         10/25/2011         TRUE         Conrail Philadelphia Division Track Chart 1999         10/25/2011           Passaic & Harsimus Branch         3.02         JFR Blwd         10/25/2011         TRUE         Conrail Philadelphia Division Track Chart 1999         10/25/2011           Passaic & Harsimus Branch         3.02         JFR Blwd         10/25/2011         TRUE         Conrail Philadelphia Division Track Chart 1999         10/25/2011           Passaic & Harsimus Branch         3.95         N Turnpike         10/25/2011         TRUE         Conrail Philadelphia Division Track Chart 1999         10/25/2011           Passaic & Harsimus Branch         1.62         South \$1         10/25/2011         TRUE         Conrail Philadelphia Division Track Chart 1999         10/25/2011           Passaic & Harsimus Branch         1.62         South \$1         10/25/2011         TRUE         Conrail Philadelphia Division Track Chart 1999         10/25/2011							
Passaic & Harsimus Branch         2.75         Baldwin Ave         10/25/2011         TRUE         Conrail Philadelphia Division Track Chart 1999         10/25/2011           Passaic & Harsimus Branch         3.02         JFK Blwd         10/25/2011         TRUE         Conrail Philadelphia Division Track Chart 1999         10/25/2011           Passaic & Harsimus Branch         3.02         JFK Blwd         10/25/2011         TRUE         Conrail Philadelphia Division Track Chart 1999         10/25/2011           Passaic & Harsimus Branch         3.93         N Turnpike         10/25/2011         TRUE         Conrail Philadelphia Division Track Chart 1999         10/25/2011           Passaic & Harsimus Branch         1.62         South St         10/25/2011         TRUE         Conrail Philadelphia Division Track Chart 1999         10/25/2011           Passaic & Harsimus Branch         0.22         Route 21         10/25/2011         TRUE         Conrail Philadelphia Division Track Chart 1999         10/25/2011           Passaic & Harsimus Branch         0.21         CR Wut 21         10/25/2011         TRUE         Conrail Philadelphia Division Track Chart 1999         10/25/2011           Passaic & Harsimus Branch         0.11         CR Mut JL SSR         10/25/2011         TRUE         Conrail Philadelphia Division Track Chart 1999         10/25/2011	Passaic & Harsimus Branch	2.55	Waldo Ave	10/25/2011	TRUE	Conrail Philadelphia Division Track Chart 1999	
Passaic & Harsimus Branch   2.86   Sumit Ave   10/25/2011   TRUE   Conrail Philadelphia Division Track Chart 1999   10/25/2011   Passaic & Harsimus Branch   3.02   JFR Blvd   10/25/2011   TRUE   Conrail Philadelphia Division Track Chart 1999   10/25/2011   Passaic & Harsimus Branch   3.95   XI Turnpike   10/25/2011   TRUE   Conrail Philadelphia Division Track Chart 1999   10/25/2011   Passaic & Harsimus Branch   3.95   XI Turnpike   10/25/2011   TRUE   Conrail Philadelphia Division Track Chart 1999   10/25/2011   Passaic & Harsimus Branch   1.62   South St   10/25/2011   TRUE   Conrail Philadelphia Division Track Chart 1999   10/25/2011   Passaic & Harsimus Branch   0.22   Route 21   10/25/2011   TRUE   Conrail Philadelphia Division Track Chart 1999   10/25/2011   Passaic & Harsimus Branch   0.11   CR ML JC-SR   10/25/2011   TRUE   Conrail Philadelphia Division Track Chart 1999   10/25/2011   Passaic & Harsimus Branch   0.11   CR ML JC-SR   10/25/2011   TRUE   Conrail Philadelphia Division Track Chart 1999   10/25/2011   National Docks Secondary   1.21   Newark Ave   10/25/2011   TRUE   Conrail Philadelphia Division Track Chart 1999   10/25/2011   National Docks Secondary   1.3   CR P&H   10/25/2011   TRUE   Conrail Philadelphia Division Track Chart 1999   10/25/2011   National Docks Secondary   1.68   PATH RR   10/25/2011   TRUE   Conrail Philadelphia Division Track Chart 1999   10/25/2011   National Docks Secondary   0.29   Route 670   10/26/2011   TRUE   Conrail Philadelphia Division Track Chart 1999   10/25/2011   Amboy Secondary   0.29   Route 670   10/26/2011   TRUE   Conrail Philadelphia Division Track Chart 1999   10/26/2011   Amboy Secondary   1.27   Route 9   10/26/2011   TRUE   Conrail Philadelphia Division Track Chart 1999   10/26/2011   Amboy Secondary   1.68   Part Ray   10/26/2011   TRUE   Conrail Philadelphia Division Track Chart 1999   10/26/2011   Amboy Secondary   1.76   Garden State Parkway   10/26/2011   TRUE   Conrail Philadelphia Division Track Chart 1999   10/26/2011   Martina Philadel	Passaic & Harsimus Branch	2.64	Chestnut St	10/25/2011	TRUE	Conrail Philadelphia Division Track Chart 1999	10/25/2011
Passaic & Harsimus Branch         3.02         JFK Blvd         10/25/2011         TRUE         Conrail Philadelphia Division Track Chart 1999         10/25/2011           Passaic & Harsimus Branch         3.23         Tonelle Ave         10/25/2011         TRUE         Conrail Philadelphia Division Track Chart 1999         10/25/2011           Passaic & Harsimus Branch         1.62         South St         10/25/2011         TRUE         Conrail Philadelphia Division Track Chart 1999         10/25/2011           Passaic & Harsimus Branch         0.22         Route 21         10/25/2011         TRUE         Conrail Philadelphia Division Track Chart 1999         10/25/2011           Passaic & Harsimus Branch         0.22         Route 21         10/25/2011         TRUE         Conrail Philadelphia Division Track Chart 1999         10/25/2011           Passaic & Harsimus Branch         0.11         CR ML JCSR         10/25/2011         TRUE         Conrail Philadelphia Division Track Chart 1999         10/25/2011           Passaic & Harsimus Branch         0.11         CR ML JCSR         10/25/2011         TRUE         Conrail Philadelphia Division Track Chart 1999         10/25/2011           National Docks Secondary         1.22         RWH         10/25/2011         TRUE         Conrail Philadelphia Division Track Chart 1999         10/25/2011           Nation	Passaic & Harsimus Branch	2.75	Baldwin Ave	10/25/2011	TRUE	Conrail Philadelphia Division Track Chart 1999	10/25/2011
Passaic & Harsimus Branch         3.32 Tonelle Ave         10/25/2011         TRUE TRUE Conrail Philadelphia Division Track Chart 1999         10/25/2011 Passaic & Harsimus Branch         3.95 NJ Turnpike         10/25/2011 TRUE Conrail Philadelphia Division Track Chart 1999         10/25/2011 17 RUE Conrail Philadelphia Division Track Chart 1999         10/25/2011 17 RUE Conrail Philadelphia Division Track Chart 1999         10/25/2011 17 RUE Conrail Philadelphia Division Track Chart 1999         10/25/2011 17 RUE Conrail Philadelphia Division Track Chart 1999         10/25/2011 17 RUE Conrail Philadelphia Division Track Chart 1999         10/25/2011 17 RUE Conrail Philadelphia Division Track Chart 1999         10/25/2011 17 RUE Conrail Philadelphia Division Track Chart 1999         10/25/2011 17 RUE Conrail Philadelphia Division Track Chart 1999         10/25/2011 17 RUE Conrail Philadelphia Division Track Chart 1999         10/25/2011 17 RUE Conrail Philadelphia Division Track Chart 1999         10/25/2011 17 RUE Conrail Philadelphia Division Track Chart 1999         10/25/2011 17 RUE Conrail Philadelphia Division Track Chart 1999         10/25/2011 17 RUE Conrail Philadelphia Division Track Chart 1999         10/25/2011 17 RUE Conrail Philadelphia Division Track Chart 1999         10/25/2011 17 RUE Conrail Philadelphia Division Track Chart 1999         10/25/2011 17 RUE Conrail Philadelphia Division Track Chart 1999         10/25/2011 17 RUE Conrail Philadelphia Division Track Chart 1999         10/26/2011 17 RUE Conrail Philadelphia Division Track Chart 1999         10/26/2011 17 RUE Conrail Philadelphia Division Track Chart 1999         10/26/2011 17 RUE Conrail Philadelphia Division Track Chart 1999         10/26/2011 17 RUE Conrail Philadelph	Passaic & Harsimus Branch	2.86	Sumit Ave	10/25/2011	TRUE	Conrail Philadelphia Division Track Chart 1999	10/25/2011
Passaic & Harsimus Branch         3.95         NJ Turnpike         10/25/2011         TRUE         Conrail Philadelphia Division Track Chart 1999         10/25/2011           Passaic & Harsimus Branch         1.62         South St         10/25/2011         TRUE         Conrail Philadelphia Division Track Chart 1999         10/25/2011           Passaic & Harsimus Branch         0.22         Route 21         10/25/2011         TRUE         Conrail Philadelphia Division Track Chart 1999         10/25/2011           Passaic & Harsimus Branch         0.11 CR ML JC.SR         10/25/2011         TRUE         Conrail Philadelphia Division Track Chart 1999         10/25/2011           National Docks Secondary         1.21         Newark Ave         10/25/2011         TRUE         Conrail Philadelphia Division Track Chart 1999         10/25/2011           National Docks Secondary         1.3 CR P&H         10/25/2011         TRUE         Conrail Philadelphia Division Track Chart 1999         10/25/2011           National Docks Secondary         1.68 PATH RR         10/25/2011         TRUE         Conrail Philadelphia Division Track Chart 1999         10/25/2011           Amboy Secondary         0.29 Route 670         10/26/2011         TRUE         Conrail Philadelphia Division Track Chart 1999         10/26/2011           Amboy Secondary         1.27 Route 9         10/26/2011	Passaic & Harsimus Branch	3.02	JFK Blvd	10/25/2011	TRUE	Conrail Philadelphia Division Track Chart 1999	10/25/2011
Passaic & Harsimus Branch         1.62         South St         10/25/2011         TRUE         Conrail Philadelphia Division Track Chart 1999         10/25/2011           Passaic & Harsimus Branch         0.22         Route 21         10/25/2011         TRUE         Conrail Philadelphia Division Track Chart 1999         10/25/2011           National Docks Secondary         1.21         Newark Ave         10/25/2011         TRUE         Conrail Philadelphia Division Track Chart 1999         10/25/2011           National Docks Secondary         1.3         CR P&H         10/25/2011         TRUE         Conrail Philadelphia Division Track Chart 1999         10/25/2011           National Docks Secondary         1.68         PATH RR         10/25/2011         TRUE         Conrail Philadelphia Division Track Chart 1999         10/25/2011           National Docks Secondary         1.68         PATH RR         10/25/2011         TRUE         Conrail Philadelphia Division Track Chart 1999         10/25/2011           Amboy Secondary         0.29         Route 670         10/26/2011         TRUE         Conrail Philadelphia Division Track Chart 1999         10/26/2011           Amboy Secondary         1.22         CR Syrvl Rt         10/26/2011         TRUE         Conrail Philadelphia Division Track Chart 1999         10/26/2011           Amboy Secondary         <	Passaic & Harsimus Branch					Conrail Philadelphia Division Track Chart 1999	
Passaic & Harsimus Branch         0.22         Route 21         10/25/2011         TRUE         Conrail Philadelphia Division Track Chart 1999         10/25/2011           Passaic & Harsimus Branch         0.11 (CR ML JC.SR)         10/25/2011         TRUE         Conrail Philadelphia Division Track Chart 1999         10/25/2011           National Docks Secondary         1.21 Newark Ave         10/25/2011         TRUE         Conrail Philadelphia Division Track Chart 1999         10/25/2011           National Docks Secondary         1.68 PATH RR         10/25/2011         TRUE         Conrail Philadelphia Division Track Chart 1999         10/25/2011           National Docks Secondary         3.72 NJ Turnpike         10/25/2011         TRUE         Conrail Philadelphia Division Track Chart 1999         10/25/2011           Amboy Secondary         0.29 Route 670         10/26/2011         TRUE         Conrail Philadelphia Division Track Chart 1999         10/26/2011           Amboy Secondary         1.22 CR Syrvl Rt         10/26/2011         TRUE         Conrail Philadelphia Division Track Chart 1999         10/26/2011           Amboy Secondary         1.27 Route 9         10/26/2011         TRUE         Conrail Philadelphia Division Track Chart 1999         10/26/2011           Amboy Secondary         1.61 Washington Rd         10/26/2011         TRUE         Conrail Philadelphia Divisio			i				
Passaic & Harsimus Branch         0.11 CR ML JC.SR         10/25/2011 TRUE         Conrail Philadelphia Division Track Chart 1999         10/25/2011           National Docks Secondary         1.21 Newark Ave         10/25/2011 TRUE         Conrail Philadelphia Division Track Chart 1999         10/25/2011           National Docks Secondary         1.3 CR P&H         10/25/2011 TRUE         Conrail Philadelphia Division Track Chart 1999         10/25/2011           National Docks Secondary         1.68 PATH RR         10/25/2011 TRUE         Conrail Philadelphia Division Track Chart 1999         10/25/2011           Amboy Secondary         3.72 NJ Turnpike         10/25/2011 TRUE         Conrail Philadelphia Division Track Chart 1999         10/25/2011           Amboy Secondary         0.29 Route 670         10/26/2011 TRUE         Conrail Philadelphia Division Track Chart 1999         10/26/2011           Amboy Secondary         1.22 CR Syrvl Rt         10/26/2011 TRUE         Conrail Philadelphia Division Track Chart 1999         10/26/2011           Amboy Secondary         1.27 Route 9         10/26/2011 TRUE         Conrail Philadelphia Division Track Chart 1999         10/26/2011           Amboy Secondary         1.61 Washington Rd         10/26/2011 TRUE         Conrail Philadelphia Division Track Chart 1999         10/26/2011           Amboy Secondary         1.76 Garden State Parkway         10/26/2011 TRUE							_
National Docks Secondary   1.21   Newark Ave   10/25/2011   TRUE   Conrail Philadelphia Division Track Chart 1999   10/25/2011   National Docks Secondary   1.3   CR P&H   10/25/2011   TRUE   Conrail Philadelphia Division Track Chart 1999   10/25/2011   National Docks Secondary   1.68   PATH RR   10/25/2011   TRUE   Conrail Philadelphia Division Track Chart 1999   10/26/2011   TRUE   Conrail Philadelphia Division Track Chart 1999   11/10/2011   TRUE   Co							
National Docks Secondary   1.3   CR P&H   10/25/2011   TRUE   Conrail Philadelphia Division Track Chart 1999   10/25/2011   National Docks Secondary   1.68   PATH RR   10/25/2011   TRUE   Conrail Philadelphia Division Track Chart 1999   10/26/2011   TRUE   Conrail Philadelphia Division Track Chart 1999   11/10/2011							
National Docks Secondary         1.68 PATH RR         10/25/2011         TRUE         Conrail Philadelphia Division Track Chart 1999         10/25/2011           National Docks Secondary         3.72 NJ Turnpike         10/25/2011         TRUE         Conrail Philadelphia Division Track Chart 1999         10/25/2011           Amboy Secondary         0.29 Route 670         10/26/2011         TRUE         Conrail Philadelphia Division Track Chart 1999         10/26/2011           Amboy Secondary         1.22 CR Syrvl Rt         10/26/2011         TRUE         Conrail Philadelphia Division Track Chart 1999         10/26/2011           Amboy Secondary         1.27 Route 9         10/26/2011         TRUE         Conrail Philadelphia Division Track Chart 1999         10/26/2011           Amboy Secondary         1.61 Washington Rd         10/26/2011         TRUE         Conrail Philadelphia Division Track Chart 1999         10/26/2011           Amboy Secondary         1.76 Garden State Parkway         10/26/2011         TRUE         Conrail Philadelphia Division Track Chart 1999         10/26/2011           Amboy Secondary         7.35 Route 18         10/26/2011         TRUE         Conrail Philadelphia Division Track Chart 1999         10/26/2011           Amboy Secondary         7.35 Route 18         10/26/2011         TRUE         Conrail Philadelphia Division Track Chart 1999         10/26							
National Docks Secondary 3.72 NJ Turnpike 10/25/2011 TRUE Conrail Philadelphia Division Track Chart 1999 10/25/2011 Amboy Secondary 0.29 Route 670 10/26/2011 TRUE Conrail Philadelphia Division Track Chart 1999 10/26/2011 Amboy Secondary 1.22 CR Syrvl Rt 10/26/2011 TRUE Conrail Philadelphia Division Track Chart 1999 10/26/2011 Amboy Secondary 1.27 Route 9 10/26/2011 TRUE Conrail Philadelphia Division Track Chart 1999 10/26/2011 Amboy Secondary 1.61 Washington Rd 10/26/2011 TRUE Conrail Philadelphia Division Track Chart 1999 10/26/2011 Amboy Secondary 1.76 Garden State Parkway 10/26/2011 TRUE Conrail Philadelphia Division Track Chart 1999 10/26/2011 Amboy Secondary 1.73 Route 18 10/26/2011 TRUE Conrail Philadelphia Division Track Chart 1999 10/26/2011 Amboy Secondary 1.73 Route 18 10/26/2011 TRUE Conrail Philadelphia Division Track Chart 1999 10/26/2011 Amboy Secondary 1.73 Route 18 10/26/2011 TRUE Conrail Philadelphia Division Track Chart 1999 11/10/2011 West Trenton Line 37.17 Route 30 11/10/2011 TRUE Conrail Philadelphia Division Track Chart 1999 11/10/2011 West Trenton Line 33.17 Route 30 11/10/2011 TRUE Conrail Philadelphia Division Track Chart 1999 11/10/2011 West Trenton Line 36.87 Route 31 11/10/2011 TRUE Conrail Philadelphia Division Track Chart 1999 11/10/2011 Waterfront Connection (Reverse Kearny) 0.25 NJ Turnpike 11/14/2011 TRUE Conrail Philadelphia Division Track Chart 1999 11/14/2011 Sayreville Secondary 7.25 Main St 11/14/2011 TRUE Conrail Philadelphia Division Track Chart 1999 11/14/2011							
Amboy Secondary  O.29 Route 670  10/26/2011  Amboy Secondary  1.22 CR Syrvl Rt  10/26/2011  Amboy Secondary  1.27 Route 9  10/26/2011  Amboy Secondary  1.61 Washington Rd  10/26/2011  Amboy Secondary  1.76 Garden State Parkway  10/26/2011  Amboy Secondary  1.73 Route 18  10/26/2011  TRUE  Conrail Philadelphia Division Track Chart 1999  10/26/2011  Amboy Secondary  1.74 Route 9  10/26/2011  Amboy Secondary  1.75 Route 18  10/26/2011  TRUE  Conrail Philadelphia Division Track Chart 1999  10/26/2011  Amboy Secondary  7.35 Route 18  10/26/2011  TRUE  Conrail Philadelphia Division Track Chart 1999  10/26/2011  Amboy Secondary  7.35 Route 18  10/26/2011  TRUE  Conrail Philadelphia Division Track Chart 1999  11/10/2011  TRUE  TRUE  Conrail Philadelphia Division Track Chart 1999  11/10/2011  TRUE  TRUE  Conrail Philadelphia Division Track Chart 1999  11/10/2011  TRUE  Conrail Philadelphia Division Track Chart 1999  11/							
Amboy Secondary  1.22 CR Syrvl Rt  10/26/2011  Amboy Secondary  1.27 Route 9  10/26/2011  Amboy Secondary  1.61 Washington Rd  10/26/2011  Amboy Secondary  1.76 Garden State Parkway  10/26/2011  Amboy Secondary  1.75 Route 18  10/26/2011  TRUE  10/26/2011  TRUE  10/26/2011  Conrail Philadelphia Division Track Chart 1999  10/26/2011  Amboy Secondary  1.76 Garden State Parkway  10/26/2011  Amboy Secondary  1.78 Route 18  10/26/2011  TRUE  10/2011  10/2011  TRUE  10/2011  10/2011  TRUE  10/2011  TRUE  10/2011  TRUE  10/2011  10/2011  10/2011  TRUE  10/2011  10/2011  TRUE  10/2011  10/2011  10/2011  10/2011  TRUE  10/2011  10/2011  10/2011  10/2011  10/2011  10/			i				
Amboy Secondary  1.27 Route 9  10/26/2011  Amboy Secondary  1.61 Washington Rd  10/26/2011  Amboy Secondary  1.62 Garden State Parkway  10/26/2011  Amboy Secondary  1.76 Garden State Parkway  10/26/2011  Amboy Secondary  1.78 Route 18  10/26/2011  TRUE  10/26/2011  TRUE  11/10/2011  TRUE  11	, ,						
Amboy Secondary  1.61 Washington Rd  10/26/2011 TRUE Conrail Philadelphia Division Track Chart 1999  11/10/2011 TRUE Conrail P							
Amboy Secondary         1.76 Garden State Parkway         10/26/2011         TRUE         Conrail Philadelphia Division Track Chart 1999         10/26/2011           Amboy Secondary         7.35 Route 18         10/26/2011         TRUE         Conrail Philadelphia Division Track Chart 1999         10/26/2011           West Trenton Line         38.17 Hopewell Rd         11/10/2011         TRUE         Conrail Philadelphia Division Track Chart 1999         11/10/2011           West Trenton Line         37.52 Deaware Ave         11/10/2011         TRUE         Conrail Philadelphia Division Track Chart 1999         11/10/2011           West Trenton Line         37.17 Route 30         11/10/2011         TRUE         Conrail Philadelphia Division Track Chart 1999         11/10/2011           Waterfront Connection         36.87 Route 31         11/10/2011         TRUE         Conrail Philadelphia Division Track Chart 1999         11/10/2011           (Reverse Kearny)         0.25 NJ Turnpike         11/14/2011         TRUE         NJ Transit Physical Characteristics 2005         11/14/2011           Bloodgood Industrial         20.09 Garden State Parkway         11/14/2011         TRUE         Conrail Philadelphia Division Track Chart 1999         11/14/2011           Sayreville Secondary         7.25 Main St         11/14/2011         TRUE         Conrail Philadelphia Division Track Chart 1999			i				
Amboy Secondary         7.35 Route 18         10/26/2011         TRUE         Conrail Philadelphia Division Track Chart 1999         10/26/2011           West Trenton Line         38.17 Hopewell Rd         11/10/2011         TRUE         Conrail Philadelphia Division Track Chart 1999         11/10/2011           West Trenton Line         37.52 Deaware Ave         11/10/2011         TRUE         Conrail Philadelphia Division Track Chart 1999         11/10/2011           West Trenton Line         37.17 Route 30         11/10/2011         TRUE         Conrail Philadelphia Division Track Chart 1999         11/10/2011           West Trenton Line         36.87 Route 31         11/10/2011         TRUE         Conrail Philadelphia Division Track Chart 1999         11/10/2011           Waterfront Connection         11/14/2011         TRUE         NJ Transit Physical Characteristics 2005         11/14/2011           (Reverse Kearny)         0.25 NJ Turnpike         11/14/2011         TRUE         Conrail Philadelphia Division Track Chart 1999         11/14/2011           Bloodgood Industrial         20.09 Garden State Parkway         11/14/2011         TRUE         Conrail Philadelphia Division Track Chart 1999         11/14/2011           Sayreville Secondary         7.25 Main St         11/14/2011         TRUE         Conrail Philadelphia Division Track Chart 1999         11/14/2011 <td></td> <td></td> <td>i</td> <td></td> <td></td> <td></td> <td></td>			i				
West Trenton Line 38.17 Hopewell Rd 11/10/2011 TRUE Conrail Philadelphia Division Track Chart 1999 11/10/2011 West Trenton Line 37.52 Deaware Ave 11/10/2011 TRUE Conrail Philadelphia Division Track Chart 1999 11/10/2011 West Trenton Line 37.17 Route 30 11/10/2011 TRUE Conrail Philadelphia Division Track Chart 1999 11/10/2011 West Trenton Line 36.87 Route 31 11/10/2011 TRUE Conrail Philadelphia Division Track Chart 1999 11/10/2011 Waterfront Connection (Reverse Kearny) 0.25 NJ Turnpike 11/14/2011 TRUE NJ Transit Physical Characteristics 2005 11/14/2011 Bloodgood Industrial 20.09 Garden State Parkway 11/14/2011 TRUE Conrail Philadelphia Division Track Chart 1999 11/14/2011 Sayreville Secondary 7.25 Main St 11/14/2011 TRUE Conrail Philadelphia Division Track Chart 1999 11/14/2011			·				
West Trenton Line 37.52 Deaware Ave 11/10/2011 TRUE Conrail Philadelphia Division Track Chart 1999 11/10/2011 West Trenton Line 37.17 Route 30 11/10/2011 TRUE Conrail Philadelphia Division Track Chart 1999 11/10/2011 West Trenton Line 36.87 Route 31 11/10/2011 TRUE Conrail Philadelphia Division Track Chart 1999 11/10/2011 Waterfront Connection (Reverse Kearny) 0.25 NJ Turnpike 11/14/2011 TRUE NJ Transit Physical Characteristics 2005 11/14/2011 Bloodgood Industrial 20.09 Garden State Parkway 11/14/2011 TRUE Conrail Philadelphia Division Track Chart 1999 11/14/2011 Sayreville Secondary 7.25 Main St 11/14/2011 TRUE Conrail Philadelphia Division Track Chart 1999 11/14/2011							
West Trenton Line 37.17 Route 30 11/10/2011 TRUE Conrail Philadelphia Division Track Chart 1999 11/10/2011 West Trenton Line 36.87 Route 31 11/10/2011 TRUE Conrail Philadelphia Division Track Chart 1999 11/10/2011 Waterfront Connection (Reverse Kearny) 0.25 NJ Turnpike 11/14/2011 TRUE NJ Transit Physical Characteristics 2005 11/14/2011 Bloodgood Industrial 20.09 Garden State Parkway 11/14/2011 TRUE Conrail Philadelphia Division Track Chart 1999 11/14/2011 Sayreville Secondary 7.25 Main St 11/14/2011 TRUE Conrail Philadelphia Division Track Chart 1999 11/14/2011			i				
West Trenton Line 36.87 Route 31 11/10/2011 TRUE Conrail Philadelphia Division Track Chart 1999 11/10/2011  Waterfront Connection (Reverse Kearny) 0.25 NJ Turnpike 11/14/2011 TRUE NJ Transit Physical Characteristics 2005 11/14/2011  Bloodgood Industrial 20.09 Garden State Parkway 11/14/2011 TRUE Conrail Philadelphia Division Track Chart 1999 11/14/2011  Sayreville Secondary 7.25 Main St 11/14/2011 TRUE Conrail Philadelphia Division Track Chart 1999 11/14/2011							
Waterfront Connection (Reverse Kearny) 0.25 NJ Turnpike 11/14/2011 Rloodgood Industrial 20.09 Garden State Parkway 11/14/2011 TRUE NJ Transit Physical Characteristics 2005 11/14/2011 TRUE Conrail Philadelphia Division Track Chart 1999 11/14/2011 Sayreville Secondary 7.25 Main St 11/14/2011 TRUE Conrail Philadelphia Division Track Chart 1999 11/14/2011			i				
(Reverse Kearny) 0.25 NJ Turnpike 11/14/2011 TRUE NJ Transit Physical Characteristics 2005 11/14/2011 Bloodgood Industrial 20.09 Garden State Parkway 11/14/2011 TRUE Conrail Philadelphia Division Track Chart 1999 11/14/2011 Sayreville Secondary 7.25 Main St 11/14/2011 TRUE Conrail Philadelphia Division Track Chart 1999 11/14/2011		1 20.07				The production of the control of the	,,
Bloodgood Industrial 20.09 Garden State Parkway 11/14/2011 TRUE Conrail Philadelphia Division Track Chart 1999 11/14/2011 Sayreville Secondary 7.25 Main St 11/14/2011 TRUE Conrail Philadelphia Division Track Chart 1999 11/14/2011	(Reverse Kearny)	0.25	NJ Turnpike	11/14/2011	TRUE	NJ Transit Physical Characteristics 2005	11/14/2011
Sayreville Secondary 7.25 Main St 11/14/2011 TRUE Conrail Philadelphia Division Track Chart 1999 11/14/2011	Bloodgood Industrial			11/14/2011			
	•						
2011 Come account 1 1.70 [alich light   1.70 [	Sayreville Secondary			11/14/2011		Conrail Philadelphia Division Track Chart 1999	11/14/2011

Serventile Secondary   30.91   10.014   11.14/2011   TRUE   Comman Philadephia Devision Tract Out 1999   11.14/2012   TRUE   Comman Philadephia Devision Tract	Line_Name	MP	Structure Name	Date Modified	Edited	Source	Creation Date
Suprocine Serondory   10.00   Buster 1   131/14/2011   TRUE   Common Philadephila Device Track Churt 1999   111/14/201   TRUE   Co							11/14/2011
The content   4.18   Decide 6   11/14/2011   This   11/14/2011							11/14/2011
Service	· · · · · · · · · · · · · · · · · · ·						11/14/2011
Biede teles			'				
Breet Intern			' '				
Boet Line							
Boet Line							
Service   9.15   Boname   131/4/2011   TRUE   Commail Probatelytics   1999   11/1/2019							
Serve Line							
Sever Line							
Figure   10.19   State S   131/4/2011   TRUE   Contail Philadelphia Debical Track Chart 1999   111/4/2012   TRUE   Contail Philadelphia Debical Track Chart 1999   111/4/2012   TRUE   National Philadelphia Debical Track Chart 1999   111/4/2013   TRUE   National Philadelphia Debical Characteristics 2011   111/4/2013   TRUE   National Philadelphia Debical Track Chart 1999   111/4/2013   TRUE   National Philadelphia Debical Track Chart 1999   111/4/2013   TRUE   National Philadelphia Debical Track Chart 1999   111/4/2013   TRUE   National Philadelphia Debical Track Chart 1990   211/4/2013   TRUE   National Philadelphia Debical Chart 1990   211/4/2013   National Phila			'				
Montain Valley Une							
Section Valley Line   31.2   Boute 267   Section Valley Line   31.5   Boute 267   Section Valley Line   31.6   Boute 267   Section Valley Line   31.7   Boute 46   12/2/2011   Total N I Transat Physical Characteristics 2005   11/2/2011   Section Valley Line   2.7   Boute 46   12/2/2011   Total N I Transat Physical Characteristics 2011   12/2/2011   Main Line   2.7   Section Valley Li							
Bartiar Valley Line							
Institut Nation   19.88   Tuttle Parkway   11/1/2011   FBUE   No.   Transit Physical Characteristics 2011   12/1/2011   12/1/2011   12/1/2011   12/1/2011   13/1						,	
Substitute   18.2   Route 46   12/1/2011   RUE   Name Physical Characteristics 2011   12/1/2011   Ruis   Name   12/1/2011   RUE   Name Physical Characteristics 2011   12/1/2011   Ruis   Name   12/1/							
Sergen County Line	· · · · · · · · · · · · · · · · · · ·		·				
Main Line   2.7 N Tumpile   12//2011   TRUE   17/2016   12//2011   12//2011   12//2011   12//2011   12//2011   12//2011   18/15   18							
Main Line   3.77   Country Rd   12/7/2011   RBUE   Names Physical Characteristics 2011   12/7/2011   N. Jersey, Coast Ln (No.)   2.58   Route 1.8.9   12/7/2011   RBUE   N. Transit Physical Characteristics 2011   12/7/2011   N. Jersey, Coast Ln (No.)   2.58   Route 4.09   12/7/2011   RBUE   N. Transit Physical Characteristics 2011   12/7/2011   N. Jersey, Coast Ln (No.)   5.25   Connail   12/7/2011   RBUE   N. Transit Physical Characteristics 2011   12/7/2011   N. Jersey, Coast Ln (No.)   5.25   Connail   12/7/2011   RBUE   N. Transit Physical Characteristics 2011   12/7/2011   N. Jersey, Coast Ln (No.)   5.28   Route 440   12/7/2011   RBUE   N. Transit Physical Characteristics 2011   12/7/2011   N. Jersey, Coast Ln (No.)   5.28   Route 440   12/7/2011   TBUE   N. Transit Physical Characteristics 2011   12/7/2011   N. Jersey, Coast Ln (No.)   5.28   Route 440   12/7/2011   TBUE   N. Transit Physical Characteristics 2011   12/7/2011   N. Jersey, Coast Ln (Mol)   20.82   New Burnswick Ave   12/7/2011   TBUE   N. Transit Physical Characteristics 2011   12/7/2011   N. Jersey, Coast Ln (Mol)   20.93   Smith St.   12/7/2011   TBUE   N. Transit Physical Characteristics 2011   12/7/2011   N. Jersey, Coast Ln (Mol)   21.03   Smith St.   12/7/2011   TBUE   N. Transit Physical Characteristics 2011   12/7/2011   N. Jersey, Coast Ln (Mol)   21.14   Market St.   12/7/2011   TBUE   N. Transit Physical Characteristics 2011   12/7/2011   N. Jersey, Coast Ln (Mol)   21.14   Market St.   12/7/2011   TBUE   N. Transit Physical Characteristics 2011   12/7/2011   N. Jersey, Coast Ln (Mol)   21.14   Market St.   12/7/2011   TBUE   N. Transit Physical Characteristics 2011   12/7/2011   N. Jersey, Coast Ln (No.)   12/7/2							
N_eresy Coast In (No.)			•				
N. Jersey Coast In (No.)   2.36   Detectrion Bridge   121/12011   TRUE   N. Transit Physical Characteristics 2011   31/1/2011   TRUE   N. Jersey Coast In (No.)   5.25   Conceal   121/12011   TRUE   N. Jersey Coast In (No.)   5.26   Conceal   121/12011   TRUE   N. Jersey Coast In (No.)   5.28   Douberhing Crossing   121/12011   TRUE   N. Jersey Coast In (No.)   5.28   Douberhing Crossing   121/12011   TRUE   N. Jersey Coast In (No.)   5.28   Douberhing Crossing   121/12011   TRUE   N. Jersey Coast In (No.)   5.28   Douberhing Crossing   121/12011   TRUE   N. Jersey Coast In (Mol)   2.08.27   Rev Bruswick Ave   121/12011   TRUE   N. Jersey Coast In (Mol)   2.09   Payette St   121/12011   TRUE   N. Jersey Coast In (Mol)   2.09   Payette St   121/12011   TRUE   N. Jersey Coast In (Mol)   2.018   Payette St   121/12011   TRUE   N. Jersey Coast In (Mol)   2.108   Payette St   121/12011   TRUE   N. Jersey Coast In (Mol)   2.108   Payette St   121/12011   TRUE   N. Jersey Coast In (Mol)   2.108   Payette St   121/12011   TRUE   N. Jersey Coast In (Mol)   2.108   Payette St   121/12011   TRUE   N. Jersey Coast In (Mol)   2.108   Payette St   121/12011   TRUE   N. Jersey Coast In (Mol)   2.104   Market St   121/12011   TRUE   N. Jersey Coast In (Mol)   2.104   Market St   121/12011   TRUE   N. Jersey Coast In (So.)   7.25   Joyel Rd   121/12011   TRUE   N. Jersey Coast In (So.)   7.25   Joyel Rd   121/12011   TRUE   N. Jersey Coast In (So.)   7.26   GSP Southbound Express   121/12011   TRUE   N. Jersey Coast In (So.)   7.26   GSP Southbound Express   121/12011   TRUE   N. Jersey Coast In (So.)   7.26   GSP Southbound Express   121/12011   TRUE   N. Jersey Coast In (So.)   7.26   GSP Southbound Express   121/12011   TRUE   N. Jersey Coast In (So.)   7.26   GSP Southbound Express   121/12011   TRUE   N. Jersey Coast In (So.)   7.26   GSP Southbound Express   121/12011   TRUE   N. Jersey Coast In (So.)   7.26   GSP Southbound Express   121/12011   TRUE   N. Jersey Coast In (So.)   7.27   GSP Southbound Express   121/12011							
N. Jersey Coast In (No.)   4.07   Cutters Dock Rd   121/12011   TRUE   N. Transet Physical Characteristics 2011   321/12011   N. Jersey Coast In (No.)   5.27   Soute 440   121/12011   TRUE   N. Transet Physical Characteristics 2011   321/12011	N. Jersey Coast Ln (No.)						
N. Jersey Coast In (No.)   5.25   Gonral   12/1/2011   TRUE   N. Transit Physical Characteristics 2011   12/1/2011   TRUE   N. Jersey Coast In (No.)   5.28   Boute 440   12/1/2011   TRUE   N. Jersey Coast In (No.)   5.28   Journal of the Common of the Coast In (No.)   5.28   Journal of the Coast In (No.)   12/1/2011   TRUE   N. Jersey Coast In (No.)   12/1/2011   TRUE   N. Jersey Coast In (Mid)   20.82   New Brunswick Ave   12/1/2011   TRUE   N. Jersey Coast In (Mid)   20.96   Payette 5:   12/1/2011   TRUE   N. Jersey Coast In (Mid)   20.96   Payette 5:   12/1/2011   TRUE   N. Jersey Coast In (Mid)   20.96   Payette 5:   12/1/2011   TRUE   N. Jersey Coast In (Mid)   21.08   Payette 5:   12/1/2011   TRUE   N. Jersey Coast In (Mid)   21.08   Payette 5:   12/1/2011   TRUE   N. Jersey Coast In (Mid)   21.08   Payette 5:   12/1/2011   TRUE   N. Jersey Coast In (Mid)   21.14   Market 5:   12/1/2011   TRUE   N. Jersey Coast In (Mid)   21.14   Market 5:   12/1/2011   TRUE   N. Jersey Coast In (So.)   A. Jersey			•			,	12/1/2011
N. Jersey Coast Ln (No.)   5.28   Boute 440   12//2011   TRUE   N. Transit Physical Characteristics 2011   12//2011   N. Jersey Coast Ln (No.)   5.28   Outerbridge Crossing   12//2011   TRUE   N. Transit Physical Characteristics 2011   12//2011   N. Jersey Coast Ln (Mid)   20.9   Specific Characteristics 2011   12//2011   TRUE   N. Transit Physical Characteristics 2011   12//2011   N. Jersey Coast Ln (Mid)   20.9   Specific St.   12//2011   TRUE   N. Transit Physical Characteristics 2011   12//2011   N. Jersey Coast Ln (Mid)   20.9   Specific St.   12//2011   TRUE   N. Transit Physical Characteristics 2011   12//2011   N. Jersey Coast Ln (Mid)   21.08   Dedestrian Bridge   12//2011   TRUE   N. Transit Physical Characteristics 2011   12//2011   N. Jersey Coast Ln (Mid)   21.08   Dedestrian Bridge   12//2011   TRUE   N. Transit Physical Characteristics 2011   12//2011   N. Jersey Coast Ln (Mid)   21.08   Dedestrian Bridge   12//2011   TRUE   N. Transit Physical Characteristics 2011   12//2011   N. Jersey Coast Ln (So.)   5.1   Martawan Rd   12//2011   TRUE   N. Transit Physical Characteristics 2011   12//2011   N. Jersey Coast Ln (So.)   7.25   Lloyd Rd   12//2011   TRUE   N. Transit Physical Characteristics 2011   12//2011   N. Jersey Coast Ln (So.)   7.45   SSP Entrance Bamp   12//2011   TRUE   N. Transit Physical Characteristics 2011   12//2011   N. Jersey Coast Ln (So.)   7.46   SSP Southbound Coard   12//2011   TRUE   N. Transit Physical Characteristics 2011   12//2011   N. Jersey Coast Ln (So.)   7.61   SSP Southbound Coard   12//2011   TRUE   N. Transit Physical Characteristics 2011   12//2011   N. Jersey Coast Ln (So.)   7.76   SSP Morthbound Coard   12//2011   TRUE   N. Transit Physical Characteristics 2011   12//2011   N. Jersey Coast Ln (So.)   7.76   SSP Morthbound Coard   12//2011   TRUE   N. Transit Physical Characteristics 2011   12//2011   N. Jersey Coast Ln (So.)   12//2012   N. Jersey Coast Ln (So.)   12//2012   Robustic Ln (So.)   12//2012   Robustic Ln (So.)   12//2012   Robustic Ln (So.)	N. Jersey Coast Ln (No.)	4.07	Cutters Dock Rd			NJ Transit Physical Characteristics 2011	12/1/2011
N. Jersey Coast In (No.)   5.28   Note-440   12/1/2011   TRUE   N. Transit Physical Characteristics 2011   12/1/2011   N. Jersey Coast In (Mol)   20.82   New Brunswick Ave   12/1/2011   TRUE   N. Transit Physical Characteristics 2011   12/1/2011   N. Jersey Coast In (Mol)   20.82   New Brunswick Ave   12/1/2011   TRUE   N. Transit Physical Characteristics 2011   12/1/2011   N. Jersey Coast In (Mol)   21.03   Smith St   12/1/2011   TRUE   N. Transit Physical Characteristics 2011   12/1/2011   N. Jersey Coast In (Mol)   21.03   Smith St   12/1/2011   TRUE   N. Transit Physical Characteristics 2011   12/1/2011   N. Jersey Coast In (Mol)   21.14   Market St   12/1/2011   TRUE   N. Transit Physical Characteristics 2011   12/1/2011   N. Jersey Coast In (Mol)   21.14   Market St   12/1/2011   TRUE   N. Transit Physical Characteristics 2011   12/1/2011   N. Jersey Coast In (So.)   7.25   Lloyd Rd   12/1/2011   TRUE   N. Transit Physical Characteristics 2011   12/1/2011   N. Jersey Coast In (So.)   7.26   Lloyd Rd   12/1/2011   TRUE   N. Transit Physical Characteristics 2011   12/1/2011   N. Jersey Coast In (So.)   7.47   G69 Southbound Local   12/1/2011   TRUE   N. Transit Physical Characteristics 2011   12/1/2011   N. Jersey Coast In (So.)   7.46   G69 Southbound Local   12/1/2011   TRUE   N. Transit Physical Characteristics 2011   12/1/2011   N. Jersey Coast In (So.)   7.47   G69 Southbound Local   12/1/2011   TRUE   N. Transit Physical Characteristics 2011   12/1/2011   N. Jersey Coast In (So.)   7.47   G69 Southbound Local   12/1/2011   TRUE   N. Transit Physical Characteristics 2011   12/1/2011   N. Jersey Coast In (So.)   7.48   G69 Northbound Local   12/1/2011   TRUE   N. Transit Physical Characteristics 2011   12/1/2011   N. Jersey Coast In (So.)   7.48   G69 Northbound Local   12/1/2011   TRUE   N. Transit Physical Characteristics 2011   12/1/2011   N. Jersey Coast In (So.)   7.48   G69 Northbound Local   12/1/2011   TRUE   N. Jersey Locat In (So.)   7.49   G69 Southbound Local   12/1/2011   TRUE   N. Jersey	N. Jersey Coast Ln (No.)	5.25	Conrail	12/1/2011	TRUE	NJ Transit Physical Characteristics 2011	12/1/2011
N. Jersey Coast Ln (No.)   S.29   Outerbridge Crossing   12/L/2011   TRUE   N. Transit Physical Characteristics 2011   12/L/2011   N. Jersey Coast Ln (Mid)   20.9   Eyeste St   12/L/2011   TRUE   N. Transit Physical Characteristics 2011   12/L/2011   N. Jersey Coast Ln (Mid)   21.03   Eyeste St   12/L/2011   TRUE   N. Transit Physical Characteristics 2011   12/L/2011   N. Jersey Coast Ln (Mid)   21.03   Eyeste St   12/L/2011   TRUE   N. Transit Physical Characteristics 2011   12/L/2011   N. Jersey Coast Ln (Mid)   21.14   Market St   12/L/2011   TRUE   N. Transit Physical Characteristics 2011   12/L/2011   N. Jersey Coast Ln (Mid)   21.14   Market St   12/L/2011   TRUE   N. Transit Physical Characteristics 2011   12/L/2011   N. Jersey Coast Ln (So.)   N. Jersey Coast Ln (So.)   7.25   Uoyd Rd   12/L/2011   TRUE   N. Transit Physical Characteristics 2011   12/L/2011   N. Jersey Coast Ln (So.)   7.25   Uoyd Rd   12/L/2011   TRUE   N. Transit Physical Characteristics 2011   12/L/2011   N. Jersey Coast Ln (So.)   7.47   GSP Southbound Local   12/L/2011   TRUE   N. Transit Physical Characteristics 2011   12/L/2011   N. Jersey Coast Ln (So.)   7.47   GSP Southbound Local   12/L/2011   TRUE   N. Transit Physical Characteristics 2011   12/L/2011   N. Jersey Coast Ln (So.)   7.69   GSP Northbound Express   12/L/2011   TRUE   N. Transit Physical Characteristics 2011   12/L/2011   N. Jersey Coast Ln (So.)   7.69   GSP Northbound Express   12/L/2011   TRUE   N. Transit Physical Characteristics 2011   12/L/2011   N. Jersey Coast Ln (So.)   7.69   GSP Northbound Express   12/L/2011   TRUE   N. Transit Physical Characteristics 2011   12/L/2011   N. Jersey Coast Ln (So.)   7.69   GSP Northbound Express   12/L/2011   TRUE   N. Transit Physical Characteristics 2011   12/L/2011   N. Jersey Coast Ln (So.)   7.69   GSP Northbound Express   12/L/2011   TRUE   N. Transit Physical Characteristics 2011   12/L/2011   N. Jersey Coast Ln (So.)   7.69   GSP Northbound Express   12/L/2011   TRUE   N. Transit Physical Characteristics 2011	N. Jersey Coast Ln (No.)	5.27	Route 440	12/1/2011	TRUE	NJ Transit Physical Characteristics 2011	12/1/2011
Nesery Coast Ln (Mid)	N. Jersey Coast Ln (No.)	5.28	Route 440	12/1/2011	TRUE	NJ Transit Physical Characteristics 2011	12/1/2011
N_Jersey Coast Ln (Mid)		5.29	Outerbridge Crossing				12/1/2011
N_Jersey Coast Ln (Mid)							12/1/2011
N_Jersey Coast Ln (Mell)							
N. Jersey Coast In (Mid)   2.1 (AB Pedestrian Bridge   12/1/2011 TRUE   N. Transit Physical Characteristics 2011   12/1/2011							
N_JERSPY_COAST_LIN_(MI)	, , ,					,	
Nersey Coast Ln (So.)   6-1   Matawan Rd   12/1/2011   TRUE   Nariansi Physical Characteristics 2011   12/1/2011   Nersey Coast Ln (So.)   7-25   Loyk Rd   12/1/2011   TRUE   Nariansi Physical Characteristics 2011   12/1/2011   Nersey Coast Ln (So.)   7-45   GSP Entrance Ramp   12/1/2011   TRUE   Nariansi Physical Characteristics 2011   12/1/2011   Nersey Coast Ln (So.)   7-47   GSP Southbound Local   12/1/2011   TRUE   Nariansi Physical Characteristics 2011   12/1/2011   Nersey Coast Ln (So.)   7-46   GSP Southbound Express   12/1/2011   TRUE   Nariansi Physical Characteristics 2011   12/1/2011   Nersey Coast Ln (So.)   7-56   GSP Northbound Express   12/1/2011   TRUE   Nariansi Physical Characteristics 2011   12/1/2011   Nersey Coast Ln (So.)   7-78   GSP Northbound Express   12/1/2011   TRUE   Nariansi Physical Characteristics 2011   12/1/2011   Nersey Coast Ln (So.)   12-37   Red Hill Rd   12/1/2011   TRUE   Nariansi Physical Characteristics 2011   12/1/2011   Nersey Coast Ln (So.)   12-37   Red Hill Rd   12/1/2011   TRUE   Nariansi Physical Characteristics 2011   12/1/2011   Nersey Coast Ln (So.)   0-38   Saltwateric   12/1/2011   TRUE   Nariansi Physical Characteristics 2011   12/1/2011   Nersey Coast Ln (So.)   0-38   Saltwateric   12/1/2011   TRUE   Nariansi Physical Characteristics 2011   12/1/2011   Nersey Coast Ln (So.)   12/1/2011   TRUE   Nariansi Physical Characteristics 2011   12/1/2011   Nersey Coast Ln (So.)   12/1/2011   TRUE   Nariansi Physical Characteristics 2011   12/1/2011   Nersey Coast Ln (So.)   12/1/2011   Nersey Coast Ln (So.)   12/1/2011   TRUE   Nariansi Physical Characteristics 2011   12/1/2011   Nersey Coast Ln (So.)   12/1/2011   TRUE   Nariansi Physical Characteristics 2011   12/1/2011   Nersey Coast Ln (So.)   12/1/2011   TRUE   Nariansi Physical Characteristics 2011   12/1/2011   Nersey Coast Ln (So.)   12/1/2011   Nersey Coast Ln (			•				
N. Jersey Coast Ln (So.)   7.25   Lloyd Rd   12/1/2011   TRUE   N. Transkt Physical Characteristics 2011   12/1/2011   N. Jersey Coast Ln (So.)   7.45   SSP Entrance Ramp   12/1/2011   TRUE   N. Transkt Physical Characteristics 2011   12/1/2011   N. Jersey Coast Ln (So.)   7.47   SSP Southbound Local   12/1/2011   TRUE   N. Transkt Physical Characteristics 2011   12/1/2011   N. Jersey Coast Ln (So.)   7.61   SSP Southbound Express   12/1/2011   TRUE   N. Transkt Physical Characteristics 2011   12/1/2011   N. Jersey Coast Ln (So.)   7.69   SSP Northbound Express   12/1/2011   TRUE   N. Transkt Physical Characteristics 2011   12/1/2011   N. Jersey Coast Ln (So.)   7.78   SSP Northbound Local   12/1/2011   TRUE   N. Transkt Physical Characteristics 2011   12/1/2011   N. Jersey Coast Ln (So.)   12.37   Red Hill Rd   12/1/2011   TRUE   N. Transkt Physical Characteristics 2011   12/1/2011   Rue   N. Transkt Physical Characteristics 2011   12/1/2							
N_Jersey Coast Ln (So.)							
N_Jersey Coast Ln (So.)			·				
N. Jersey Coast Ln (So.)   7-61 GSP Southbound Express   12/1/2011   TRUE   NJ Transit Physical Characteristics 2011   12/1/2011   N. Jersey Coast Ln (So.)   7-69 GSP Northbound Express   12/1/2011   TRUE   NJ Transit Physical Characteristics 2011   12/1/2011   N. Jersey Coast Ln (So.)   7-78 GSP Northbound Local   12/1/2011   TRUE   NJ Transit Physical Characteristics 2011   12/1/2011   N. Jersey Coast Ln (So.)   12-37 Red Hill Rd   12/1/2011   TRUE   NJ Transit Physical Characteristics 2011   12/1/2011   RJ (So.)   12-37 Red Hill Rd   12/1/2011   TRUE   NJ Transit Physical Characteristics 2011   12/1/2011   RJ (So.)   12/1/2011   1			· ·				
N. Jersey Coast Ln (So.)   7.69 GSP Northbound Express   12/1/2011   TRUE   NJ Transit Physical Characteristics 2011   12/1/2011   TRUE   Conrail Philadelphia Division Track Chart 1999   2/09/2012   TRUE   Conrail Philadelphia Division Track Chart 1999   2/09/2012   TRUE   NJ Transit Physical Characteristics 2011   12/1/2011   12/							
N. Jersey Coast Ln (So.)   7.78 GSP Northbound Local   12/1/2011   TRUE   N. Transit Physical Characteristics 2011   12/1/2011   N. Jersey Coast Ln (So.)   12.37 Red Hill Rd   12/1/2011   TRUE   N. Transit Physical Characteristics 2011   12/1/2011   Sayway Industrial 1 Track   0.08 N. Turnpike   2/9/2012   TRUE   Connrail Philadelphia Division Track Chart 1999   2/09/2012   2/09/2012   TRUE   Connrail Philadelphia Division Track Chart 1999   2/09/2012   Sayway Industrial 1 Track   0.35   Saltwaterle   2/9/2012   TRUE   Connrail Philadelphia Division Track Chart 1999   2/09/2012   Sayway Industrial 1 Track   0.48   Morsesckswi   2/9/2012   TRUE   Connrail Philadelphia Division Track Chart 1999   2/09/2012   Sayway Industrial 1 Track   0.48   Morsesckswi   2/9/2012   TRUE   Connrail Philadelphia Division Track Chart 1999   2/09/2012   Sayway Industrial 1 Track   0.11   SR 27   2/9/2012   TRUE   Connrail Philadelphia Division Track Chart 1999   2/09/2012   Sonhamtown Industrial   0.15   Milli Creek   2/9/2012   TRUE   Connrail Philadelphia Division Track Chart 1999   2/09/2012   Sonhamtown Industrial   0.59   M. Turnpike   2/9/2012   TRUE   Connrail Philadelphia Division Track Chart 1999   2/09/2012   Sonhamtown Industrial   0.62   287   2/9/2012   TRUE   Connrail Philadelphia Division Track Chart 1999   2/09/2012   Treehold Secondary   14.65   SR 33   2/9/2012   TRUE   Connrail Philadelphia Division Track Chart 1999   2/09/2012   Treehold Secondary   14.65   SR 33   2/9/2012   TRUE   Connrail Philadelphia Division Track Chart 1999   2/09/2012   TRUE   Connrail Philadelphia Division Track Chart 1999   2/09/2012   Treehold Secondary   16.87   SR 9   2/9/2012   TRUE   Connrail Philadelphia Division Track Chart 1999   2/09/2012   TRUE   Connrai			'				
N. Jersey Coast Ln (So.)   12.37   Red Hill Rd   12/1/2011   TRUE   N. J. Transit Physical Characteristics 2011   12/1/2011   Bayway Industrial 1 Track   0.08   N. J. Turnpike   2/9/2012   TRUE   Conrail Philadelphia Division Track Chart 1999   2/09/2012   Bayway Industrial 1 Track   0.38   Saltwaterle   2/9/2012   TRUE   Conrail Philadelphia Division Track Chart 1999   2/09/2012   Bayway Industrial 1 Track   0.48   Morseckswal   2/9/2012   TRUE   Conrail Philadelphia Division Track Chart 1999   2/09/2012   Bayway Industrial 1 Track   0.48   Morseckswal   2/9/2012   TRUE   Conrail Philadelphia Division Track Chart 1999   2/09/2012   Bayway Industrial 1 Track   0.48   Morseckswal   2/9/2012   TRUE   Conrail Philadelphia Division Track Chart 1999   2/09/2012   Bayway Industrial 1 Track   1.34   Pyles Ck   2/9/2012   TRUE   Conrail Philadelphia Division Track Chart 1999   2/09/2012   Bonhamtown Industrial   1.5   MI Creek   2/9/2012   TRUE   Conrail Philadelphia Division Track Chart 1999   2/09/2012   Bonhamtown Industrial   1.59   N. J. Turnpike   2/9/2012   TRUE   Conrail Philadelphia Division Track Chart 1999   2/09/2012   Treehold Secondary   14.65   SR 3   2/9/2012   TRUE   Conrail Philadelphia Division Track Chart 1999   2/09/2012   Treehold Secondary   14.65   SR 3   2/9/2012   TRUE   Conrail Philadelphia Division Track Chart 1999   2/09/2012   Treehold Secondary   14.65   SR 9   2/9/2012   TRUE   Conrail Philadelphia Division Track Chart 1999   2/09/2012   Treehold Secondary   14.65   SR 9   2/9/2012   TRUE   Conrail Philadelphia Division Track Chart 1999   2/09/2012   Treehold Secondary   14.65   SR 9   2/9/2012   TRUE   Conrail Philadelphia Division Track Chart 1999   2/09/2012   Treehold Secondary   16.87   SR 6   2/9/2012   TRUE   Conrail Philadelphia Division Track Chart 1999   2/09/2012   Treehold Secondary   16.87   SR 6   2/9/2012   TRUE   Conrail Philadelphia Division Track Chart 1999   2/09/2012   Treehold Secondary   16.87   SR 6   2/9/2012   TRUE   Conrail Philadelphia Division Track Chart 19							
Bayway Industrial 1 Track   0.08   N Turnpike   2/9/2012   TRUE   Conrail Philadelphia Division Track Chart 1999   2/09/2012   Bayway Industrial 1 Track   0.35   Saltwaterle   2/9/2012   TRUE   Conrail Philadelphia Division Track Chart 1999   2/09/2012   Bayway Industrial 1 Track   0.48   Morsesckswl   2/9/2012   TRUE   Conrail Philadelphia Division Track Chart 1999   2/09/2012   Bayway Industrial 1 Track   0.48   Morsesckswl   2/9/2012   TRUE   Conrail Philadelphia Division Track Chart 1999   2/09/2012   Bayway Industrial 1 Track   0.48   Morsesckswl   2/9/2012   TRUE   Conrail Philadelphia Division Track Chart 1999   2/09/2012   Bonhamtown Industrial   0.11   SR 27   2/9/2012   TRUE   Conrail Philadelphia Division Track Chart 1999   2/09/2012   Bonhamtown Industrial   1.59   Mill Creek   2/9/2012   TRUE   Conrail Philadelphia Division Track Chart 1999   2/09/2012   Bonhamtown Industrial   1.59   M Turnpike   2/9/2012   TRUE   Conrail Philadelphia Division Track Chart 1999   2/09/2012   Bonhamtown Industrial   0.62   287   2/9/2012   TRUE   Conrail Philadelphia Division Track Chart 1999   2/09/2012   Treehold Secondary   14.65   SR 33   2/9/2012   TRUE   Conrail Philadelphia Division Track Chart 1999   2/09/2012   Treehold Secondary   14.65   SR 33   2/9/2012   TRUE   Conrail Philadelphia Division Track Chart 1999   2/09/2012   Treehold Secondary   14.65   SR 39   2/9/2012   TRUE   Conrail Philadelphia Division Track Chart 1999   2/09/2012   Treehold Secondary   14.65   SR 39   2/9/2012   TRUE   Conrail Philadelphia Division Track Chart 1999   2/09/2012   Irvington Industrial   13.53   SR 18   2/9   2/9/2012   TRUE   Conrail Philadelphia Division Track Chart 1999   2/09/2012   Irvington Industrial   13.53   SR 18   2/9   2/9/2012   TRUE   Conrail Philadelphia Division Track Chart 1999   2/09/2012   Irvington Industrial   15.54   Sr 28   2/9/2012   TRUE   Conrail Philadelphia Division Track Chart 1999   2/09/2012   Irvington Industrial   15.54   Sr 28   2/9/2012   TRUE   Conrail Philadelphia Division Track Ch							
Bayway Industrial 1 Track							
Bayway Industrial 1 Track	· · ·		,				
Bayway Industrial 1 Track	' '						
Bayway Industrial 1 Track   1.34   Pyles Ck   2/9/2012   TRUE   Conrail Philadelphia Division Track Chart 1999   2/09/2012   2/09/2012   TRUE   Conrail Philadelphia Division Track Chart 1999   10/27/201   TRU	Bayway Industrial 1 Track					Conrail Philadelphia Division Track Chart 1999	
Bonhamtown Industrial         0.11 SR 27         2/9/2012 TRUE         Conrail Philadelphia Division Track Chart 1999         2/09/2012 Bonhamtown Industrial           Bonhamtown Industrial         1.59 Mill Creek         2/9/2012 TRUE         Conrail Philadelphia Division Track Chart 1999         2/09/2012 Gonal Philadelphia Division Track Chart 1999         2/09/2012 TRUE         Conrail Philadelphia Division Track Chart 1999         2/09/2012 TRUE         Conrail Philadelphia Division Track Chart 1999         2/09/2012 TRUE         Conrail Philadelphia Division Track Chart 1999         2/09/2012 TRUE Conrail Philadelphia Division Track Chart 1999         2/09/2012 TRUE Conrail Philadelphia Division Track Chart 1999         2/09/2012 TRUE Conrail Philadelphia Division Track Chart 1999         2/09/2012 TRUE Conrail Philadelphia Division Track Chart 1999         2/09/2012 TRUE Conrail Philadelphia Division Track Chart 1999         2/09/2012 TRUE Conrail Philadelphia Division Track Chart 1999         2/09/2012 TRUE Conrail Philadelphia Division Track Chart 1999         2/09/2012 TRUE Conrail Philadelphia Division Track Chart 1999         2/09/2012 TRUE Conrail Philadelphia Division Track Chart 1999         2/09/2012 TRUE Conrail Philadelphia Division Track Chart 1999         2/09/2012 TRUE Conrail Philadelphia Division Track Chart 1999         2/09/2012 TRUE Conrail Philadelphia Division Track Chart 1999         2/09/2012 TRUE Conrail Philadelphia Division Track Chart 1999         2/09/2012 TRUE Conrail Philadelphia Division Track Chart 1999         2/09/2012 TRUE Conrail Philadelphia Division Track Chart 1999         2/09/2012 TRUE Conrail Philadelphia Division Track Chart 1999         2/	Bayway Industrial 1 Track					Conrail Philadelphia Division Track Chart 1999	
Bonhamtown Industrial   1.5   Mill Creek   2/9/2012   TRUE   Conrail Philadelphia Division Track Chart 1999   2/09/2012   Bonhamtown Industrial   1.59   N Turnpike   2/9/2012   TRUE   Conrail Philadelphia Division Track Chart 1999   2/09/2012   Freehold Secondary   14.65   SR 33   2/9/2012   TRUE   Conrail Philadelphia Division Track Chart 1999   2/09/2012   Freehold Secondary   14.65   SR 33   2/9/2012   TRUE   Conrail Philadelphia Division Track Chart 1999   2/09/2012   Freehold Secondary   16.87   SR 9   2/9/2012   TRUE   Conrail Philadelphia Division Track Chart 1999   2/09/2012   Hightstown Industrial   18.1 NJ Turnpike   2/9/2012   TRUE   Conrail Philadelphia Division Track Chart 1999   2/09/2012   Irvigton Industrial   13.53   St Rte 29   2/9/2012   TRUE   Conrail Philadelphia Division Track Chart 1999   2/09/2012   Irvigton Industrial   15.53   Rte 78   2/9/2012   TRUE   Conrail Philadelphia Division Track Chart 1999   2/09/2012   Irvigton Industrial   15.53   Rte 78   2/9/2012   TRUE   Conrail Philadelphia Division Track Chart 1999   2/09/2012   Irvigton Industrial   15.53   Rte 78   2/9/2012   TRUE   Conrail Philadelphia Division Track Chart 1999   2/09/2012   Irvigton Industrial   15.53   Rte 78   2/9/2012   TRUE   Conrail Philadelphia Division Track Chart 1999   2/09/2012   Port Reading Secondary   12.38   Grove Ave   10/27/2011   TRUE   Conrail Philadelphia Division Track Chart 1999   10/27/201   Port Reading Secondary   12.58   Amtrak RR   10/27/2011   TRUE   Conrail Philadelphia Division Track Chart 1999   10/27/201   Port Reading Secondary   15.28   Route 1   10/27/2011   TRUE   Conrail Philadelphia Division Track Chart 1999   10/27/201   Port Reading Secondary   15.28   Route 1   10/27/2011   TRUE   Conrail Philadelphia Division Track Chart 1999   10/27/201   Port Reading Secondary   15.28   Route 1   10/27/2011   TRUE   Conrail Philadelphia Division Track Chart 1999   10/27/201   Port Reading Secondary   41.51   Truch   Fortal Philadelphia Division Track Chart 1999   10/27/201   Southern Sec	Bayway Industrial 1 Track		,			Conrail Philadelphia Division Track Chart 1999	
Bonhamtown Industrial   1.59   NJ Turnpike   2/9/2012   TRUE   Conrail Philadelphia Division Track Chart 1999   2/09/2012   Bonhamtown Industrial   0.62   287   2/9/2012   TRUE   Conrail Philadelphia Division Track Chart 1999   2/09/2012   Treehold Secondary   14.65   SR 33   2/9/2012   TRUE   Conrail Philadelphia Division Track Chart 1999   2/09/2012   TRUE   Conrail Philadelphia Division Track Chart 1999   10/27/2012   TRUE   Conrail Philadelphia Division Track C	Bonhamtown Industrial	0.11	SR 27	2/9/2012	TRUE	Conrail Philadelphia Division Track Chart 1999	2/09/2012
Bonhamtown Industrial   0.62   1287   2/9/2012   TRUE   Conrail Philadelphia Division Track Chart 1999   2/09/2012   Freehold Secondary   14.65   SR 33   2/9/2012   TRUE   Conrail Philadelphia Division Track Chart 1999   2/09/2012   TRUE   Conrail Philadelphia Division Track Chart 1999   2/09/2012   Highstown Industrial   18.1 NJ Turnpike   2/9/2012   TRUE   Conrail Philadelphia Division Track Chart 1999   2/09/2012   Irvington Industrial   13.53   St Rte 29   2/9/2012   TRUE   Conrail Philadelphia Division Track Chart 1999   2/09/2012   Irvington Industrial   15.53   Rte 78   2/9/2012   TRUE   Conrail Philadelphia Division Track Chart 1999   2/09/2012   Irvington Industrial   15.53   Rte 78   2/9/2012   TRUE   Conrail Philadelphia Division Track Chart 1999   2/09/2012   Irvington Industrial   15.53   Rte 78   2/9/2012   TRUE   Conrail Philadelphia Division Track Chart 1999   2/09/2012   Irvington Industrial   15.53   Rte 78   2/9/2012   TRUE   Conrail Philadelphia Division Track Chart 1999   2/09/2012   Irvington Industrial   15.54   Rte 20   10/27/2011   TRUE   Conrail Philadelphia Division Track Chart 1999   10/27/2012   Irvington Ir	Bonhamtown Industrial	1.5	Mill Creek	2/9/2012	TRUE	Conrail Philadelphia Division Track Chart 1999	2/09/2012
Freehold Secondary	Bonhamtown Industrial	1.59	NJ Turnpike	2/9/2012	TRUE	Conrail Philadelphia Division Track Chart 1999	2/09/2012
Freehold Secondary	Bonhamtown Industrial	0.62	I 287	2/9/2012	TRUE	Conrail Philadelphia Division Track Chart 1999	2/09/2012
Freehold Secondary	Freehold Secondary	14.65	SR 33	2/9/2012	TRUE	Conrail Philadelphia Division Track Chart 1999	2/09/2012
Irvington Industrial 13.53 St Rte 29 2/9/2012 TRUE Conrail Philadelphia Division Track Chart 1999 2/09/2012 Irvington Industrial 15.53 Rte 78 2/9/2012 TRUE Conrail Philadelphia Division Track Chart 1999 2/09/2012 Linden Branch 0.15 NJ Turnpike 2/9/2012 TRUE Conrail Philadelphia Division Track Chart 1999 2/09/2012 Port Reading Secondary 12.38 Grove Ave 10/27/2011 TRUE Conrail Philadelphia Division Track Chart 1999 10/27/201 TRUE Conrail Philadelphia Division Track Chart 1999 10/27/201 Port Reading Secondary 12.68 Middlesex Ave 10/27/2011 TRUE Conrail Philadelphia Division Track Chart 1999 10/27/201 Port Reading Secondary 12.96 Amtrak RR 10/27/2011 TRUE Conrail Philadelphia Division Track Chart 1999 10/27/201 Port Reading Secondary 15.28 Route 1 10/27/2011 TRUE Conrail Philadelphia Division Track Chart 1999 10/27/201 Port Reading Secondary 15.28 Route 1 10/27/2011 TRUE Conrail Philadelphia Division Track Chart 1999 10/27/201 Port Reading Secondary 18.3 NJ Turnpike 10/27/2011 TRUE Conrail Philadelphia Division Track Chart 1999 10/27/201 Southern Secondary 18.3 NJ Turnpike 10/27/2011 TRUE Conrail Philadelphia Division Track Chart 1999 10/27/201 Southern Secondary 40.52 Shrewsbury Ave 10/27/2011 TRUE Conrail Philadelphia Division Track Chart 1999 10/27/201 Southern Secondary 41.13 Tinton Falls Rd 10/27/2011 TRUE Conrail Philadelphia Division Track Chart 1999 10/27/201 Southern Secondary 42.9 Garden State Parkway 10/27/2011 TRUE Conrail Philadelphia Division Track Chart 1999 10/27/201 Southern Secondary 43.61 Route 18 10/27/2011 TRUE Conrail Philadelphia Division Track Chart 1999 10/27/201 Southern Secondary 45.65 Asbury Ave 10/27/2011 TRUE Conrail Philadelphia Division Track Chart 1999 10/27/201 Southern Secondary 45.65 Asbury Ave 10/27/2011 TRUE Conrail Philadelphia Division Track Chart 1999 10/27/201 Southern Secondary 45.65 Asbury Ave 10/27/2011 TRUE Conrail Philadelphia Division Track Chart 1999 10/27/201 Southern Secondary 45.65 Asbury Ave 10/27/2011 TRUE Conrail Philadelphia Division Track Chart 1999 10/27/201	Freehold Secondary	16.87	SR 9	2/9/2012	TRUE	Conrail Philadelphia Division Track Chart 1999	2/09/2012
Irvington Industrial 13.53 St Rte 29 2/9/2012 TRUE Conrail Philadelphia Division Track Chart 1999 2/09/2012 Irvington Industrial 15.53 Rte 78 2/9/2012 TRUE Conrail Philadelphia Division Track Chart 1999 2/09/2012 Linden Branch 0.15 NJ Turnpike 2/9/2012 TRUE Conrail Philadelphia Division Track Chart 1999 2/09/2012 Port Reading Secondary 12.38 Grove Ave 10/27/2011 TRUE Conrail Philadelphia Division Track Chart 1999 10/27/201 TRUE Conrail Philadelphia Division Track Chart 1999 10/27/201 Port Reading Secondary 12.68 Middlesex Ave 10/27/2011 TRUE Conrail Philadelphia Division Track Chart 1999 10/27/201 Port Reading Secondary 12.96 Amtrak RR 10/27/2011 TRUE Conrail Philadelphia Division Track Chart 1999 10/27/201 Port Reading Secondary 15.28 Route 1 10/27/2011 TRUE Conrail Philadelphia Division Track Chart 1999 10/27/201 Port Reading Secondary 15.28 Route 1 10/27/2011 TRUE Conrail Philadelphia Division Track Chart 1999 10/27/201 Port Reading Secondary 18.3 NJ Turnpike 10/27/2011 TRUE Conrail Philadelphia Division Track Chart 1999 10/27/201 Southern Secondary 18.3 NJ Turnpike 10/27/2011 TRUE Conrail Philadelphia Division Track Chart 1999 10/27/201 Southern Secondary 40.52 Shrewsbury Ave 10/27/2011 TRUE Conrail Philadelphia Division Track Chart 1999 10/27/201 Southern Secondary 41.13 Tinton Falls Rd 10/27/2011 TRUE Conrail Philadelphia Division Track Chart 1999 10/27/201 Southern Secondary 42.9 Garden State Parkway 10/27/2011 TRUE Conrail Philadelphia Division Track Chart 1999 10/27/201 Southern Secondary 43.61 Route 18 10/27/2011 TRUE Conrail Philadelphia Division Track Chart 1999 10/27/201 Southern Secondary 45.65 Asbury Ave 10/27/2011 TRUE Conrail Philadelphia Division Track Chart 1999 10/27/201 Southern Secondary 45.65 Asbury Ave 10/27/2011 TRUE Conrail Philadelphia Division Track Chart 1999 10/27/201 Southern Secondary 45.65 Asbury Ave 10/27/2011 TRUE Conrail Philadelphia Division Track Chart 1999 10/27/201 Southern Secondary 45.65 Asbury Ave 10/27/2011 TRUE Conrail Philadelphia Division Track Chart 1999 10/27/201	Hightstown Industrial	18.1	NJ Turnpike	2/9/2012	TRUE	Conrail Philadelphia Division Track Chart 1999	2/09/2012
Irvington Industrial   15.53   Rte 78   2/9/2012   TRUE   Conrail Philadelphia Division Track Chart 1999   2/09/2012   2/09/	Irvington Industrial						2/09/2012
Linden Branch 0.15 NJ Turnpike 2/9/2012 TRUE Conrail Philadelphia Division Track Chart 1999 2/09/2012 Port Reading Secondary 12.38 Grove Ave 10/27/2011 TRUE Conrail Philadelphia Division Track Chart 1999 10/27/201 TRUE Conrail Philadelphia Division Track Chart 1999 10/27/201 Port Reading Secondary 12.68 Middlesex Ave 10/27/2011 TRUE Conrail Philadelphia Division Track Chart 1999 10/27/201 Port Reading Secondary 12.96 Amtrak RR 10/27/2011 TRUE Conrail Philadelphia Division Track Chart 1999 10/27/201 Port Reading Secondary 17.03 Conrail Bay Head Branch 10/27/2011 TRUE Conrail Philadelphia Division Track Chart 1999 10/27/201 Port Reading Secondary 17.03 Conrail Bay Head Branch 10/27/2011 TRUE Conrail Philadelphia Division Track Chart 1999 10/27/201 Port Reading Secondary 18.3 NJ Turnpike 10/27/2011 TRUE Conrail Philadelphia Division Track Chart 1999 10/27/201 Southern Secondary 40.52 Shrewsbury Ave 10/27/2011 TRUE Conrail Philadelphia Division Track Chart 1999 10/27/201 Southern Secondary 41.13 Tinton Falls Rd 10/27/2011 TRUE Conrail Philadelphia Division Track Chart 1999 10/27/201 Southern Secondary 42.9 Garden State Parkway 10/27/2011 TRUE Conrail Philadelphia Division Track Chart 1999 10/27/201 Southern Secondary 43.61 Route 18 10/27/2011 TRUE Conrail Philadelphia Division Track Chart 1999 10/27/201 Southern Secondary 45.65 Asbury Ave 10/27/2011 TRUE Conrail Philadelphia Division Track Chart 1999 10/27/201 Southern Secondary 45.65 Asbury Ave 10/27/2011 TRUE Conrail Philadelphia Division Track Chart 1999 10/27/201 Southern Secondary 45.65 Asbury Ave 10/27/2011 TRUE Conrail Philadelphia Division Track Chart 1999 10/27/201 Southern Secondary 45.65 Asbury Ave 10/27/2011 TRUE Conrail Philadelphia Division Track Chart 1999 10/27/201 Southern Secondary 45.65 Asbury Ave 10/27/2011 TRUE Conrail Philadelphia Division Track Chart 1999 10/27/201 Southern Secondary 45.65 Asbury Ave 10/27/2011 TRUE Conrail Philadelphia Division Track Chart 1999 10/27/201 West Trenton Line 56.66 Bridge St 11/10/2011 TRUE Conrail Philadelphia	0						2/09/2012
Port Reading Secondary 12.38 Grove Ave 10/27/2011 TRUE Conrail Philadelphia Division Track Chart 1999 10/27/201 Port Reading Secondary 12.96 Amtrak RR 10/27/2011 TRUE Conrail Philadelphia Division Track Chart 1999 10/27/201 Port Reading Secondary 12.96 Amtrak RR 10/27/2011 TRUE Conrail Philadelphia Division Track Chart 1999 10/27/201 Port Reading Secondary 15.28 Route 1 10/27/2011 TRUE Conrail Philadelphia Division Track Chart 1999 10/27/201 Port Reading Secondary 17.03 Conrail Bay Head Branch 10/27/2011 TRUE Conrail Philadelphia Division Track Chart 1999 10/27/201 Port Reading Secondary 18.3 NJ Turnpike 10/27/2011 TRUE Conrail Philadelphia Division Track Chart 1999 10/27/201 Southern Secondary 40.52 Shrewsbury Ave 10/27/2011 TRUE Conrail Philadelphia Division Track Chart 1999 10/27/201 Southern Secondary 41.13 Tinton Falls Rd 10/27/2011 TRUE Conrail Philadelphia Division Track Chart 1999 10/27/201 Southern Secondary 42.9 Garden State Parkway 10/27/2011 TRUE Conrail Philadelphia Division Track Chart 1999 10/27/201 Southern Secondary 43.61 Route 18 10/27/2011 TRUE Conrail Philadelphia Division Track Chart 1999 10/27/201 Southern Secondary 45.55 US Navy RR 10/27/2011 TRUE Conrail Philadelphia Division Track Chart 1999 10/27/201 Southern Secondary 45.55 Asbury Ave 10/27/2011 TRUE Conrail Philadelphia Division Track Chart 1999 10/27/201 Southern Secondary 45.65 Asbury Ave 10/27/2011 TRUE Conrail Philadelphia Division Track Chart 1999 10/27/201 Southern Secondary 45.65 Asbury Ave 10/27/2011 TRUE Conrail Philadelphia Division Track Chart 1999 10/27/201 Southern Secondary 45.66 Asbury Ave 10/27/2011 TRUE Conrail Philadelphia Division Track Chart 1999 10/27/201 Southern Secondary 45.66 Asbury Ave 10/27/2011 TRUE Conrail Philadelphia Division Track Chart 1999 10/27/201 Southern Secondary 45.66 Asbury Ave 10/27/2011 TRUE Conrail Philadelphia Division Track Chart 1999 10/27/201 Southern Secondary 52.48 Route 33 10/27/2011 TRUE Conrail Philadelphia Division Track Chart 1999 10/27/201 West Trenton Line 53.58 Hamilton Rd 11/	0						2/09/2012
Port Reading Secondary 12.68 Middlesex Ave 10/27/2011 TRUE Conrail Philadelphia Division Track Chart 1999 10/27/201 Port Reading Secondary 12.96 Amtrak RR 10/27/2011 TRUE Conrail Philadelphia Division Track Chart 1999 10/27/201 Port Reading Secondary 15.28 Route 1 10/27/2011 TRUE Conrail Philadelphia Division Track Chart 1999 10/27/201 Port Reading Secondary 17.03 Conrail Bay Head Branch 10/27/2011 TRUE Conrail Philadelphia Division Track Chart 1999 10/27/201 Port Reading Secondary 18.3 NJ Turnpike 10/27/2011 TRUE Conrail Philadelphia Division Track Chart 1999 10/27/201 Southern Secondary 40.52 Shrewsbury Ave 10/27/2011 TRUE Conrail Philadelphia Division Track Chart 1999 10/27/201 Southern Secondary 41.13 Tinton Falls Rd 10/27/2011 TRUE Conrail Philadelphia Division Track Chart 1999 10/27/201 Southern Secondary 42.9 Garden State Parkway 10/27/2011 TRUE Conrail Philadelphia Division Track Chart 1999 10/27/201 Southern Secondary 43.61 Route 18 10/27/2011 TRUE Conrail Philadelphia Division Track Chart 1999 10/27/201 Southern Secondary 45.55 US Navy RR 10/27/2011 TRUE Conrail Philadelphia Division Track Chart 1999 10/27/201 Southern Secondary 45.65 Asbury Ave 10/27/2011 TRUE Conrail Philadelphia Division Track Chart 1999 10/27/201 Southern Secondary 45.66 Asbury Ave 10/27/2011 TRUE Conrail Philadelphia Division Track Chart 1999 10/27/201 Southern Secondary 45.66 Bridge St 10/27/2011 TRUE Conrail Philadelphia Division Track Chart 1999 10/27/201 West Trenton Line 56.66 Bridge St 11/10/2011 TRUE Conrail Philadelphia Division Track Chart 1999 11/10/201 West Trenton Line 52.94 Amwell Rd 11/10/2011 TRUE Conrail Philadelphia Division Track Chart 1999 11/10/201 West Trenton Line 51.84 Homestead Rd 11/10/2011 TRUE Conrail Philadelphia Division Track Chart 1999 11/10/201							
Port Reading Secondary 12.96 Amtrak RR 10/27/2011 TRUE Conrail Philadelphia Division Track Chart 1999 10/27/201 Port Reading Secondary 15.28 Route 1 10/27/2011 TRUE Conrail Philadelphia Division Track Chart 1999 10/27/201 Port Reading Secondary 17.03 Conrail Bay Head Branch 10/27/2011 TRUE Conrail Philadelphia Division Track Chart 1999 10/27/201 Port Reading Secondary 18.3 NJ Turnpike 10/27/2011 TRUE Conrail Philadelphia Division Track Chart 1999 10/27/201 Southern Secondary 40.52 Shrewsbury Ave 10/27/2011 TRUE Conrail Philadelphia Division Track Chart 1999 10/27/201 Southern Secondary 41.13 Tinton Falls Rd 10/27/2011 TRUE Conrail Philadelphia Division Track Chart 1999 10/27/201 Southern Secondary 42.9 Garden State Parkway 10/27/2011 TRUE Conrail Philadelphia Division Track Chart 1999 10/27/201 Southern Secondary 43.61 Route 18 10/27/2011 TRUE Conrail Philadelphia Division Track Chart 1999 10/27/201 Southern Secondary 45.55 US Navy RR 10/27/2011 TRUE Conrail Philadelphia Division Track Chart 1999 10/27/201 Southern Secondary 45.65 Asbury Ave 10/27/2011 TRUE Conrail Philadelphia Division Track Chart 1999 10/27/201 Southern Secondary 45.65 Asbury Ave 10/27/2011 TRUE Conrail Philadelphia Division Track Chart 1999 10/27/201 Southern Secondary 45.65 Asbury Ave 10/27/2011 TRUE Conrail Philadelphia Division Track Chart 1999 10/27/201 Southern Secondary 45.66 Bridge St 10/27/2011 TRUE Conrail Philadelphia Division Track Chart 1999 10/27/201 Southern Secondary 52.45 Route 33 10/27/2011 TRUE Conrail Philadelphia Division Track Chart 1999 10/27/201 West Trenton Line 56.66 Bridge St 11/10/2011 TRUE Conrail Philadelphia Division Track Chart 1999 11/10/201 West Trenton Line 52.94 Amwell Rd 11/10/2011 TRUE Conrail Philadelphia Division Track Chart 1999 11/10/201 West Trenton Line 51.84 Homestead Rd 11/10/2011 TRUE Conrail Philadelphia Division Track Chart 1999 11/10/201							
Port Reading Secondary 15.28 Route 1 10/27/2011 TRUE Conrail Philadelphia Division Track Chart 1999 10/27/201 Port Reading Secondary 17.03 Conrail Bay Head Branch 10/27/2011 TRUE Conrail Philadelphia Division Track Chart 1999 10/27/201 Port Reading Secondary 18.3 NJ Turnpike 10/27/2011 TRUE Conrail Philadelphia Division Track Chart 1999 10/27/201 Southern Secondary 40.52 Shrewsbury Ave 10/27/2011 TRUE Conrail Philadelphia Division Track Chart 1999 10/27/201 Southern Secondary 41.13 Tinton Falls Rd 10/27/2011 TRUE Conrail Philadelphia Division Track Chart 1999 10/27/201 Southern Secondary 42.9 Garden State Parkway 10/27/2011 TRUE Conrail Philadelphia Division Track Chart 1999 10/27/201 Southern Secondary 43.61 Route 18 10/27/2011 TRUE Conrail Philadelphia Division Track Chart 1999 10/27/201 Southern Secondary 45.55 US Navy RR 10/27/2011 TRUE Conrail Philadelphia Division Track Chart 1999 10/27/201 Southern Secondary 45.65 Asbury Ave 10/27/2011 TRUE Conrail Philadelphia Division Track Chart 1999 10/27/201 Southern Secondary 48.12 Route 33 10/27/2011 TRUE Conrail Philadelphia Division Track Chart 1999 10/27/201 Southern Secondary 48.12 Route 33 10/27/2011 TRUE Conrail Philadelphia Division Track Chart 1999 10/27/201 Southern Secondary 52.45 Route 95 10/27/2011 TRUE Conrail Philadelphia Division Track Chart 1999 10/27/201 West Trenton Line 56.66 Bridge St 11/10/2011 TRUE Conrail Philadelphia Division Track Chart 1999 11/10/201 West Trenton Line 52.94 Amwell Rd 11/10/2011 TRUE Conrail Philadelphia Division Track Chart 1999 11/10/201 West Trenton Line 52.94 Amwell Rd 11/10/2011 TRUE Conrail Philadelphia Division Track Chart 1999 11/10/201 West Trenton Line 51.84 Homestead Rd 11/10/2011 TRUE Conrail Philadelphia Division Track Chart 1999 11/10/201							
Port Reading Secondary 17.03 Conrail Bay Head Branch 10/27/2011 TRUE Conrail Philadelphia Division Track Chart 1999 10/27/201  Port Reading Secondary 18.3 NJ Turnpike 10/27/2011 TRUE Conrail Philadelphia Division Track Chart 1999 10/27/201  Southern Secondary 40.52 Shrewsbury Ave 10/27/2011 TRUE Conrail Philadelphia Division Track Chart 1999 10/27/201  Southern Secondary 41.13 Tinton Falls Rd 10/27/2011 TRUE Conrail Philadelphia Division Track Chart 1999 10/27/201  Southern Secondary 42.9 Garden State Parkway 10/27/2011 TRUE Conrail Philadelphia Division Track Chart 1999 10/27/201  Southern Secondary 43.61 Route 18 10/27/2011 TRUE Conrail Philadelphia Division Track Chart 1999 10/27/201  Southern Secondary 45.55 US Navy RR 10/27/2011 TRUE Conrail Philadelphia Division Track Chart 1999 10/27/201  Southern Secondary 45.65 Asbury Ave 10/27/2011 TRUE Conrail Philadelphia Division Track Chart 1999 10/27/201  Southern Secondary 48.12 Route 33 10/27/2011 TRUE Conrail Philadelphia Division Track Chart 1999 10/27/201  Southern Secondary 52.45 Route 95 10/27/2011 TRUE Conrail Philadelphia Division Track Chart 1999 10/27/201  West Trenton Line 56.66 Bridge St 11/10/2011 TRUE Conrail Philadelphia Division Track Chart 1999 11/10/201  West Trenton Line 52.94 Amwell Rd 11/10/2011 TRUE Conrail Philadelphia Division Track Chart 1999 11/10/201  West Trenton Line 51.84 Homestead Rd 11/10/2011 TRUE Conrail Philadelphia Division Track Chart 1999 11/10/201  West Trenton Line 51.84 Homestead Rd 11/10/2011 TRUE Conrail Philadelphia Division Track Chart 1999 11/10/201							
Port Reading Secondary 18.3 NJ Turnpike 10/27/2011 TRUE Conrail Philadelphia Division Track Chart 1999 10/27/201 Southern Secondary 40.52 Shrewsbury Ave 10/27/2011 TRUE Conrail Philadelphia Division Track Chart 1999 10/27/201 Southern Secondary 41.13 Tinton Falls Rd 10/27/2011 TRUE Conrail Philadelphia Division Track Chart 1999 10/27/201 Southern Secondary 42.9 Garden State Parkway 10/27/2011 TRUE Conrail Philadelphia Division Track Chart 1999 10/27/201 Southern Secondary 43.61 Route 18 10/27/2011 TRUE Conrail Philadelphia Division Track Chart 1999 10/27/201 Southern Secondary 45.65 US Navy RR 10/27/2011 TRUE Conrail Philadelphia Division Track Chart 1999 10/27/201 Southern Secondary 45.65 Asbury Ave 10/27/2011 TRUE Conrail Philadelphia Division Track Chart 1999 10/27/201 Southern Secondary 48.12 Route 33 10/27/2011 TRUE Conrail Philadelphia Division Track Chart 1999 10/27/201 Southern Secondary 52.45 Route 95 10/27/2011 TRUE Conrail Philadelphia Division Track Chart 1999 10/27/201 West Trenton Line 53.58 Hamilton Rd 11/10/2011 TRUE Conrail Philadelphia Division Track Chart 1999 11/10/201 West Trenton Line 52.94 Amwell Rd 11/10/2011 TRUE Conrail Philadelphia Division Track Chart 1999 11/10/201 West Trenton Line 51.84 Homestead Rd 11/10/2011 TRUE Conrail Philadelphia Division Track Chart 1999 11/10/201							
Southern Secondary 40.52 Shrewsbury Ave 10/27/2011 TRUE Conrail Philadelphia Division Track Chart 1999 10/27/201 Southern Secondary 41.13 Tinton Falls Rd 10/27/2011 TRUE Conrail Philadelphia Division Track Chart 1999 10/27/201 Southern Secondary 42.9 Garden State Parkway 10/27/2011 TRUE Conrail Philadelphia Division Track Chart 1999 10/27/201 Southern Secondary 43.61 Route 18 10/27/2011 TRUE Conrail Philadelphia Division Track Chart 1999 10/27/201 Southern Secondary 45.55 US Navy RR 10/27/2011 TRUE Conrail Philadelphia Division Track Chart 1999 10/27/201 Southern Secondary 45.65 Asbury Ave 10/27/2011 TRUE Conrail Philadelphia Division Track Chart 1999 10/27/201 Southern Secondary 48.12 Route 33 10/27/2011 TRUE Conrail Philadelphia Division Track Chart 1999 10/27/201 Southern Secondary 52.45 Route 95 10/27/2011 TRUE Conrail Philadelphia Division Track Chart 1999 10/27/201 West Trenton Line 56.66 Bridge St 11/10/2011 TRUE Conrail Philadelphia Division Track Chart 1999 11/10/201 West Trenton Line 53.58 Hamilton Rd 11/10/2011 TRUE Conrail Philadelphia Division Track Chart 1999 11/10/201 West Trenton Line 52.94 Amwell Rd 11/10/2011 TRUE Conrail Philadelphia Division Track Chart 1999 11/10/201 West Trenton Line 51.84 Homestead Rd 11/10/2011 TRUE Conrail Philadelphia Division Track Chart 1999 11/10/201							
Southern Secondary 41.13 Tinton Falls Rd 10/27/2011 TRUE Conrail Philadelphia Division Track Chart 1999 10/27/201 Southern Secondary 42.9 Garden State Parkway 10/27/2011 TRUE Conrail Philadelphia Division Track Chart 1999 10/27/201 Southern Secondary 43.61 Route 18 10/27/2011 TRUE Conrail Philadelphia Division Track Chart 1999 10/27/201 Southern Secondary 45.55 US Navy RR 10/27/2011 TRUE Conrail Philadelphia Division Track Chart 1999 10/27/201 Southern Secondary 45.65 Asbury Ave 10/27/2011 TRUE Conrail Philadelphia Division Track Chart 1999 10/27/201 Southern Secondary 48.12 Route 33 10/27/2011 TRUE Conrail Philadelphia Division Track Chart 1999 10/27/201 Southern Secondary 52.45 Route 95 10/27/2011 TRUE Conrail Philadelphia Division Track Chart 1999 10/27/201 West Trenton Line 56.66 Bridge St 11/10/2011 TRUE Conrail Philadelphia Division Track Chart 1999 11/10/201 West Trenton Line 53.58 Hamilton Rd 11/10/2011 TRUE Conrail Philadelphia Division Track Chart 1999 11/10/201 West Trenton Line 52.94 Amwell Rd 11/10/2011 TRUE Conrail Philadelphia Division Track Chart 1999 11/10/201 West Trenton Line 51.84 Homestead Rd 11/10/2011 TRUE Conrail Philadelphia Division Track Chart 1999 11/10/201			,				
Southern Secondary 42.9 Garden State Parkway 10/27/2011 TRUE Conrail Philadelphia Division Track Chart 1999 10/27/201 Southern Secondary 43.61 Route 18 10/27/2011 TRUE Conrail Philadelphia Division Track Chart 1999 10/27/201 Southern Secondary 45.55 US Navy RR 10/27/2011 TRUE Conrail Philadelphia Division Track Chart 1999 10/27/201 Southern Secondary 45.65 Asbury Ave 10/27/2011 TRUE Conrail Philadelphia Division Track Chart 1999 10/27/201 Southern Secondary 48.12 Route 33 10/27/2011 TRUE Conrail Philadelphia Division Track Chart 1999 10/27/201 Southern Secondary 52.45 Route 95 10/27/2011 TRUE Conrail Philadelphia Division Track Chart 1999 10/27/201 West Trenton Line 56.66 Bridge St 11/10/2011 TRUE Conrail Philadelphia Division Track Chart 1999 11/10/201 West Trenton Line 53.58 Hamilton Rd 11/10/2011 TRUE Conrail Philadelphia Division Track Chart 1999 11/10/201 West Trenton Line 52.94 Amwell Rd 11/10/2011 TRUE Conrail Philadelphia Division Track Chart 1999 11/10/201 West Trenton Line 53.84 Homestead Rd 11/10/2011 TRUE Conrail Philadelphia Division Track Chart 1999 11/10/201							
Southern Secondary 43.61 Route 18 10/27/2011 TRUE Conrail Philadelphia Division Track Chart 1999 10/27/201 Southern Secondary 45.55 US Navy RR 10/27/2011 TRUE Conrail Philadelphia Division Track Chart 1999 10/27/201 Southern Secondary 45.65 Asbury Ave 10/27/2011 TRUE Conrail Philadelphia Division Track Chart 1999 10/27/201 Southern Secondary 48.12 Route 33 10/27/2011 TRUE Conrail Philadelphia Division Track Chart 1999 10/27/201 Southern Secondary 52.45 Route 95 10/27/2011 TRUE Conrail Philadelphia Division Track Chart 1999 10/27/201 West Trenton Line 56.66 Bridge St 11/10/2011 TRUE Conrail Philadelphia Division Track Chart 1999 11/10/201 West Trenton Line 53.58 Hamilton Rd 11/10/2011 TRUE Conrail Philadelphia Division Track Chart 1999 11/10/201 West Trenton Line 52.94 Amwell Rd 11/10/2011 TRUE Conrail Philadelphia Division Track Chart 1999 11/10/201 West Trenton Line 51.84 Homestead Rd 11/10/2011 TRUE Conrail Philadelphia Division Track Chart 1999 11/10/201							
Southern Secondary 45.55 US Navy RR 10/27/2011 TRUE Conrail Philadelphia Division Track Chart 1999 10/27/201 Southern Secondary 45.65 Asbury Ave 10/27/2011 TRUE Conrail Philadelphia Division Track Chart 1999 10/27/201 Southern Secondary 48.12 Route 33 10/27/2011 TRUE Conrail Philadelphia Division Track Chart 1999 10/27/201 Southern Secondary 52.45 Route 95 10/27/2011 TRUE Conrail Philadelphia Division Track Chart 1999 10/27/201 West Trenton Line 56.66 Bridge St 11/10/2011 TRUE Conrail Philadelphia Division Track Chart 1999 11/10/201 West Trenton Line 53.58 Hamilton Rd 11/10/2011 TRUE Conrail Philadelphia Division Track Chart 1999 11/10/201 West Trenton Line 52.94 Amwell Rd 11/10/2011 TRUE Conrail Philadelphia Division Track Chart 1999 11/10/201 West Trenton Line 51.84 Homestead Rd 11/10/2011 TRUE Conrail Philadelphia Division Track Chart 1999 11/10/201							10/27/2011
Southern Secondary         45.65   Asbury Ave         10/27/2011   TRUE         Conrail Philadelphia Division Track Chart 1999   10/27/201           Southern Secondary         48.12   Route 33   10/27/2011   TRUE   Conrail Philadelphia Division Track Chart 1999   10/27/201           Southern Secondary         52.45   Route 95   10/27/2011   TRUE   Conrail Philadelphia Division Track Chart 1999   10/27/201           West Trenton Line         56.66   Bridge St   11/10/2011   TRUE   Conrail Philadelphia Division Track Chart 1999   11/10/201           West Trenton Line         53.58   Hamilton Rd   11/10/2011   TRUE   Conrail Philadelphia Division Track Chart 1999   11/10/201           West Trenton Line         52.94   Amwell Rd   11/10/2011   TRUE   Conrail Philadelphia Division Track Chart 1999   11/10/201           West Trenton Line         51.84   Homestead Rd   11/10/2011   TRUE   Conrail Philadelphia Division Track Chart 1999   11/10/201	,						10/27/2011
Southern Secondary 48.12 Route 33 10/27/2011 TRUE Conrail Philadelphia Division Track Chart 1999 10/27/201 Southern Secondary 52.45 Route 95 10/27/2011 TRUE Conrail Philadelphia Division Track Chart 1999 10/27/201 West Trenton Line 56.66 Bridge St 11/10/2011 TRUE Conrail Philadelphia Division Track Chart 1999 11/10/201 West Trenton Line 53.58 Hamilton Rd 11/10/2011 TRUE Conrail Philadelphia Division Track Chart 1999 11/10/201 West Trenton Line 52.94 Amwell Rd 11/10/2011 TRUE Conrail Philadelphia Division Track Chart 1999 11/10/201 West Trenton Line 51.84 Homestead Rd 11/10/2011 TRUE Conrail Philadelphia Division Track Chart 1999 11/10/201							10/27/2011
Southern Secondary 52.45 Route 95 10/27/2011 TRUE Conrail Philadelphia Division Track Chart 1999 10/27/201 West Trenton Line 56.66 Bridge St 11/10/2011 TRUE Conrail Philadelphia Division Track Chart 1999 11/10/201 West Trenton Line 53.58 Hamilton Rd 11/10/2011 TRUE Conrail Philadelphia Division Track Chart 1999 11/10/201 West Trenton Line 52.94 Amwell Rd 11/10/2011 TRUE Conrail Philadelphia Division Track Chart 1999 11/10/201 West Trenton Line 51.84 Homestead Rd 11/10/2011 TRUE Conrail Philadelphia Division Track Chart 1999 11/10/201	Southern Secondary	45.65	Asbury Ave	10/27/2011	TRUE	Conrail Philadelphia Division Track Chart 1999	10/27/2011
Southern Secondary 52.45 Route 95 10/27/2011 TRUE Conrail Philadelphia Division Track Chart 1999 10/27/201 West Trenton Line 56.66 Bridge St 11/10/2011 TRUE Conrail Philadelphia Division Track Chart 1999 11/10/201 West Trenton Line 53.58 Hamilton Rd 11/10/2011 TRUE Conrail Philadelphia Division Track Chart 1999 11/10/201 West Trenton Line 52.94 Amwell Rd 11/10/2011 TRUE Conrail Philadelphia Division Track Chart 1999 11/10/201 West Trenton Line 51.84 Homestead Rd 11/10/2011 TRUE Conrail Philadelphia Division Track Chart 1999 11/10/201	Southern Secondary	48.12	Route 33	10/27/2011	TRUE	Conrail Philadelphia Division Track Chart 1999	10/27/2011
West Trenton Line     56.66 Bridge St     11/10/2011     TRUE     Conrail Philadelphia Division Track Chart 1999     11/10/201       West Trenton Line     53.58 Hamilton Rd     11/10/2011     TRUE     Conrail Philadelphia Division Track Chart 1999     11/10/201       West Trenton Line     52.94 Amwell Rd     11/10/2011     TRUE     Conrail Philadelphia Division Track Chart 1999     11/10/201       West Trenton Line     51.84 Homestead Rd     11/10/2011     TRUE     Conrail Philadelphia Division Track Chart 1999     11/10/201		52.45	Route 95	10/27/2011	TRUE	Conrail Philadelphia Division Track Chart 1999	10/27/2011
West Trenton Line     53.58 Hamilton Rd     11/10/2011     TRUE     Conrail Philadelphia Division Track Chart 1999     11/10/201       West Trenton Line     52.94 Amwell Rd     11/10/2011     TRUE     Conrail Philadelphia Division Track Chart 1999     11/10/201       West Trenton Line     51.84 Homestead Rd     11/10/2011     TRUE     Conrail Philadelphia Division Track Chart 1999     11/10/201							11/10/2011
West Trenton Line     52.94 Amwell Rd     11/10/2011     TRUE     Conrail Philadelphia Division Track Chart 1999     11/10/201       West Trenton Line     51.84 Homestead Rd     11/10/2011     TRUE     Conrail Philadelphia Division Track Chart 1999     11/10/201							11/10/2011
West Trenton Line 51.84 Homestead Rd 11/10/2011 TRUE Conrail Philadelphia Division Track Chart 1999 11/10/201							
West Trenton Line 51.36 Hilsboro Rd 11/10/2011 TRUE Conrail Philadelphia Division Track Chart 1999 11/10/201				11/10/2011			11/10/2011

Line_Name	MP	Structure Name	Date Modified	Edited	Source	Creation Date
West Trenton Line	50.11	Route 206	11/10/2011	TRUE	Conrail Philadelphia Division Track Chart 1999	11/10/2011
West Trenton Line	48.48	Harlengen Rd	11/10/2011	TRUE	Conrail Philadelphia Division Track Chart 1999	11/10/2011
West Trenton Line	45.95	Private Road	11/10/2011	TRUE	Conrail Philadelphia Division Track Chart 1999	11/10/2011
West Trenton Line	41.5	Private Road	11/10/2011	TRUE	Conrail Philadelphia Division Track Chart 1999	11/10/2011
Chemical Coast Secondary	1.66	NJTPNBHCEXT	10/26/2011	TRUE	Conrail Philadelphia Division Track Chart 1999	10/26/2011
Chemical Coast Secondary	1.77	PTSJVIA/WCT	10/26/2011	TRUE	Conrail Philadelphia Division Track Chart 1999	10/26/2011
Chemical Coast Secondary	4.54	North Ave	10/26/2011	TRUE	Conrail Philadelphia Division Track Chart 1999	10/26/2011
Chemical Coast Secondary	11.27	Gothoels Bridge	10/26/2011	TRUE	Conrail Philadelphia Division Track Chart 1999	10/26/2011
Chemical Coast Secondary	11.38	CSX RR	10/26/2011	TRUE	Conrail Philadelphia Division Track Chart 1999	10/26/2011
Chemical Coast Secondary	11.74	NJ Turnpike	10/26/2011	TRUE	Conrail Philadelphia Division Track Chart 1999	10/26/2011
Chemical Coast Secondary	13.53	Wood Ave	10/26/2011	TRUE	Conrail Philadelphia Division Track Chart 1999	10/26/2011
Chemical Coast Secondary	14.8	NJ Turnpike	10/26/2011	TRUE	Conrail Philadelphia Division Track Chart 1999	10/26/2011
Chemical Coast Secondary	18.38	West Ave	10/26/2011	TRUE	Conrail Philadelphia Division Track Chart 1999	10/26/2011
Port Reading Secondary	6.33	Old New Brunswick	10/27/2011	TRUE	Conrail Philadelphia Division Track Chart 1999	10/27/2011
Port Reading Secondary	8.78	Hamilton Blvd	10/27/2011	TRUE	Conrail Philadelphia Division Track Chart 1999	10/27/2011
Amboy Secondary	12.74	Bordentown Road	10/26/2011	TRUE	Conrail Philadelphia Division Track Chart 1999	10/26/2011
Amboy Secondary	14.25	NJ Turnpike	10/26/2011	TRUE	Conrail Philadelphia Division Track Chart 1999	10/26/2011
Amboy Secondary	16.67	Route 130	10/26/2011	TRUE	Conrail Philadelphia Division Track Chart 1999	10/26/2011

Line Name	MP	Cross Street Name	Control Type	Private	Source	Date_Modified	Creation Date	Edited
Pascack Valley Line	1	Union Avenue	G	riivate	NJTransit ETT 601: November 6, 2011	12/5/2011	Date	FALSE
Pascack Valley Line	1	Broad Street	G		NJTransit ETT 601: November 6, 2011	12/5/2011		FALSE
Pascack Valley Line		Berry Avenue	G		NJTransit ETT 601: November 6, 2011	12/5/2011		FALSE
Pascack Valley Line	9.68	Anderson Avenue	F		NJTransit ETT 601: November 6, 2011	12/5/2011		FALSE
Pascack Valley Line	10.74	Malcolm Avenue	G		NJTransit ETT 601: November 6, 2011	12/5/2011		FALSE
Pascack Valley Line	12.27	Lodi Street	G		NJTransit ETT 601: November 6, 2011	12/5/2011		FALSE
Pascack Valley Line	12.59	Essex Street	G		NJTransit ETT 601: November 6, 2011	12/5/2011		FALSE
Pascack Valley Line		Atlantic Street	G		NJTransit ETT 601: November 6, 2011	12/5/2011		FALSE
Pascack Valley Line		Beech Street	G		NJTransit ETT 601: November 6, 2011	12/5/2011		FALSE
Pascack Valley Line	1	Central Avenue	G		NJTransit ETT 601: November 6, 2011	12/5/2011		FALSE
Pascack Valley Line		Berry Street	G		NJTransit ETT 601: November 6, 2011	12/5/2011		FALSE
Pascack Valley Line	1	Passaic Street	G		NJTransit ETT 601: November 6, 2011	12/5/2011		FALSE
Pascack Valley Line	1	Anderson Street	G		NJTransit ETT 601: November 6, 2011	12/5/2011		FALSE
Pascack Valley Line		Clinton Place	G		NJTransit ETT 601: November 6, 2011	12/5/2011		FALSE
Pascack Valley Line	1	Euclid Avenue	G	ļ	NJTransit ETT 601: November 6, 2011	12/5/2011		FALSE
Pascack Valley Line		Main Street	G		NJTransit ETT 601: November 6, 2011	12/5/2011		FALSE
Pascack Valley Line	1	Temple Avenue	G	ļ	NJTransit ETT 601: November 6, 2011	12/5/2011		FALSE
Pascack Valley Line	1	Grand Avenue	G		NJTransit ETT 601: November 6, 2011	12/5/2011		FALSE
Pascack Valley Line		Main Street	G	P	NJTransit ETT 601: November 6, 2011	12/5/2011		FALSE
Pascack Valley Line		P&P Plating	-	۲	NJTransit ETT 601: November 6, 2011	12/5/2011		FALSE
Pascack Valley Line		Riverside Way	G	-	NJTransit ETT 601: November 6, 2011	12/5/2011		FALSE
Pascack Valley Line		Riverside Road	G	-	NJTransit ETT 601: November 6, 2011	12/5/2011		FALSE
Pascack Valley Line		New Milford Avenue	G	1	NJTransit ETT 601: November 6, 2011	12/5/2011		FALSE
Pascack Valley Line		Oradell Avenue	G	P	NJTransit ETT 601: November 6, 2011	12/5/2011 12/5/2011		FALSE
Pascack Valley Line		Water Company	-	Р	NJTransit ETT 601: November 6, 2011			FALSE
Pascack Valley Line	_	Kinderkamack Road	G		NJTransit ETT 601: November 6, 2011	12/5/2011		FALSE
Pascack Valley Line	1	Linwood Avenue	G		NJTransit ETT 601: November 6, 2011	12/5/2011		FALSE
Pascack Valley Line	1	Lincoln Boulevard	G		NJTransit ETT 601: November 6, 2011	12/5/2011		FALSE
Pascack Valley Line		First Street	G		NJTransit ETT 601: November 6, 2011	12/5/2011		FALSE
Pascack Valley Line		Westwood Avenue	G G		NJTransit ETT 601: November 6, 2011	12/5/2011		FALSE
Pascack Valley Line	1	Irvington Street	G		NJTransit ETT 601: November 6, 2011	12/5/2011 12/5/2011		FALSE
Pascack Valley Line	1	Lake Street	G		NJTransit ETT 601: November 6, 2011	12/5/2011		FALSE
Pascack Valley Line	1	Industrial Road	G		NJTransit ETT 601: November 6, 2011			FALSE
Pascack Valley Line	1	Washington Avenue			NJTransit ETT 601: November 6, 2011	12/5/2011		FALSE
Pascack Valley Line		Hillsdale Avenue Park Avenue	G G		NJTransit ETT 601: November 6, 2011 NJTransit ETT 601: November 6, 2011	12/5/2011 12/5/2011		FALSE FALSE
Pascack Valley Line Third Branch		Private Xing	G		Conrail Philadelphia Division Track Chart 1999		2/9/2012	TRUE
Pascack Valley Line	1	Orchard Street	G		NJTransit ETT 601: November 6, 2011	12/5/2011	2/9/2012	FALSE
Pascack Valley Line		Parkview Drive	G		NJTransit ETT 601: November 6, 2011	12/5/2011		FALSE
Pascack Valley Line	+	Barone Drive	G	Р	NJTransit ETT 601: November 6, 2011	12/5/2011		FALSE
Pascack Valley Line		Woodcliff Avenue	G	г	NJTransit ETT 601: November 6, 2011	12/5/2011		FALSE
Pascack Valley Line		Park Avenue	G		NJTransit ETT 601: November 6, 2011	12/5/2011		FALSE
Pascack Valley Line		Madison Avenue	G		NJTransit ETT 601: November 6, 2011	12/5/2011		FALSE
Pascack Valley Line		Grand Avenue	G		NJTransit ETT 601: November 6, 2011	12/5/2011		FALSE
Pascack Valley Line	1	Kinderkamack Road	G		NJTransit ETT 601: November 6, 2011	12/5/2011		FALSE
Bergen County Line	_	Park Avenue	G		NJTransit ETT 601: November 6, 2011	12/2/2011		FALSE
Bergen County Line		Central Avenue	G		NJTransit ETT 601: November 6, 2011	12/2/2011		FALSE
Bergen County Line	1	Paterson Avenue	G		NJTransit ETT 601: November 6, 2011	12/2/2011		FALSE
Bergen County Line		Hobart Place	G		NJTransit ETT 601: November 6, 2011	12/2/2011		FALSE
Bergen County Line		Somerset Street	G		NJTransit ETT 601: November 6, 2011	12/2/2011		FALSE
Bergen County Line		Monroe Street	G		NJTransit ETT 601: November 6, 2011	12/2/2011		FALSE
Bergen County Line		Van Winkle Avenue	G		NJTransit ETT 601: November 6, 2011	12/2/2011		FALSE
Bergen County Line		Outwater Lane	G	1	NJTransit ETT 601: November 6, 2011	12/2/2011		FALSE
Bergen County Line		Midland Avenue	G		NJTransit ETT 601: November 6, 2011	12/2/2011		FALSE
Bergen County Line		Market Street	G		NJTransit ETT 601: November 6, 2011	12/2/2011		FALSE
Bergen County Line		Midland Avenue	G		NJTransit ETT 601: November 6, 2011	12/2/2011		FALSE
Bergen County Line		Morlot Avenue	G		NJTransit ETT 601: November 6, 2011	12/2/2011		FALSE
Bergen County Line		Berdan Avenue	G		NJTransit ETT 601: November 6, 2011	12/2/2011		FALSE
Bergen County Line		Fairlawn Avenue	G		NJTransit ETT 601: November 6, 2011	12/2/2011		FALSE
Bergen County Line	_	Harristown Road	G		NJTransit ETT 601: November 6, 2011	12/2/2011		FALSE
Bergen County Line		Roack Road	G		NJTransit ETT 601: November 6, 2011	12/2/2011		FALSE
Montclair-Boonton Line		Walnut Street	G		NJTransit ETT 601: November 6, 2011	12/1/2011		FALSE
Montclair-Boonton Line		Fullerton Street	G		NJTransit ETT 601: November 6, 2011	12/1/2011		FALSE
Montclair-Boonton Line		Bellevue Avenue	G		NJTransit ETT 601: November 6, 2011	12/1/2011		FALSE
Montclair-Boonton Line		Lorraine Avenue	G		NJTransit ETT 601: November 6, 2011	12/1/2011		FALSE
Montclair-Boonton Line		Jerome Place	G		NJTransit ETT 601: November 6, 2011	12/1/2011		FALSE
Montclair-Boonton Line	14.28	Laurel Place	G		NJTransit ETT 601: November 6, 2011	12/1/2011		FALSE
Montclair-Boonton Line	14.65	Hebron Road	G		NJTransit ETT 601: November 6, 2011	12/1/2011		FALSE
Montclair-Boonton Line	14.89	Normal Avenue	G		NJTransit ETT 601: November 6, 2011	12/1/2011		FALSE
Montclair-Boonton Line		Francisco Avenue	G		NJTransit ETT 601: November 6, 2011	12/1/2011		FALSE
Montclair-Boonton Line	18.01	E. Lindsley Street	G		NJTransit ETT 601: November 6, 2011	12/1/2011		FALSE
Montclair-Boonton Line		Stevens Avenue	G		NJTransit ETT 601: November 6, 2011	12/1/2011		FALSE
Montclair-Boonton Line	18.4	Center Avenue	G		NJTransit ETT 601: November 6, 2011	12/1/2011		FALSE
Montclair-Boonton Line	1	Montclair Avenue	G		NJTransit ETT 601: November 6, 2011	12/1/2011		FALSE

Line Name	MP	Cross_Street_Name	Control Type	Private	Source	Date Modified	Creation Date	Edited
Montclair-Boonton Line		Dewey Avenue	G	riivate	NJTransit ETT 601: November 6, 2011	12/1/2011	Date	FALSE
Montclair-Boonton Line		Main Street	G		NJTransit ETT 601: November 6, 2011	12/1/2011		FALSE
Main Line	1	Valley Brook Road	G		NJTransit ETT 601: November 6, 2011	12/2/2011		FALSE
Main Line	17.23	Fifth Avenue	G		NJTransit ETT 601: November 6, 2011	12/2/2011		FALSE
Main Line	19.48	Rock Road	G		NJTransit ETT 601: November 6, 2011	12/2/2011		FALSE
Main Line	22.14	Pedestrian Xing	G		NJTransit ETT 601: November 6, 2011	12/2/2011		FALSE
Main Line	22.21	Warren Ave	G		NJTransit ETT 601: November 6, 2011	12/2/2011		FALSE
Main Line	22.51	Hollywood Ave	G		NJTransit ETT 601: November 6, 2011	12/2/2011		FALSE
Main Line		Chestnut St	G		NJTransit ETT 601: November 6, 2011	12/2/2011		FALSE
Main Line		Main St	G		NJTransit ETT 601: November 6, 2011	12/2/2011		FALSE
Main Line		Central Ave	G		NJTransit ETT 601: November 6, 2011	12/2/2011		FALSE
Morristown Line	1	Convent Road	G		NJTransit ETT 501: April 3, 2010	10/19/2011		FALSE
Morristown Line	1	Kahn Road	G	Р	NJTransit ETT 501: April 3, 2010	10/19/2011		FALSE
Morristown Line		Powder Mill Road	G	ļ	NJTransit ETT 501: April 3, 2010	10/19/2011		FALSE
Morristown Line	1	Station Road	G	ļ	NJTransit ETT 501: April 3, 2010	10/19/2011		FALSE
Morristown Line		Lackawanna Avenue	G		NJTransit ETT 501: April 3, 2010	10/19/2011		FALSE
Morristown Line		Esting Lake Road	G		NJTransit ETT 501: April 3, 2010	10/19/2011		FALSE
Morristown Line		S. Morris Street	G		NJTransit ETT 501: April 3, 2010	10/19/2011		FALSE
Morristown Line	1	Orchard Street Main Street	G G	1	NJTransit ETT 501: April 3, 2010	10/19/2011 10/19/2011		FALSE
Morristown Line Morristown Line		Furnace Street	G	1	NJTransit ETT 501: April 3, 2010 NJTransit ETT 501: April 3, 2010	10/19/2011		FALSE
Morristown Line	1	Lovers Lane	G	1	NJTransit ETT 501: April 3, 2010 NJTransit ETT 501: April 3, 2010	10/19/2011		FALSE
Morristown Line		Clark Drive	G	-	NJTransit ETT 501: April 3, 2010	10/19/2011		FALSE
Morristown Line		Black Rock Road	G	<del>                                     </del>	NJTransit ETT 501: April 3, 2010	10/19/2011		FALSE
Morristown Line	1	Stanhope Waterloo Road	G		NJTransit ETT 501: April 3, 2010	10/19/2011		FALSE
Morristown Line		Waterloo Valley Road	G		NJTransit ETT 501: April 3, 2010	10/19/2011		FALSE
Morristown Line		Saxton Falls Sand and Gravel	G	Р	NJTransit ETT 501: April 3, 2010	10/19/2011		TRUE
Morristown Line		Willow Grove Avenue	G		NJTransit ETT 501: April 3, 2010	10/19/2011		FALSE
Morristown Line		High Street	G		NJTransit ETT 501: April 3, 2010	10/19/2011		FALSE
Morristown Line		Main Street	G		NJTransit ETT 501: April 3, 2010	10/19/2011		FALSE
Morristown Line		Beatty Street	G		NJTransit ETT 501: April 3, 2010	10/19/2011		FALSE
Princeton Branch		Ped Xing	G		NJTransit ETT 601: November 6, 2011	12/5/2011		FALSE
Princeton Branch	0.16	Parking Lot	G		NJTransit ETT 601: November 6, 2011	12/5/2011		FALSE
Princeton Branch	2.33	Faculty Road	G		NJTransit ETT 601: November 6, 2011	12/5/2011		FALSE
Raritan Valley Line	66.15	Farm Crossing		Р	NS Harrisburg Division Track Chart 2008	11/12/2011		FALSE
Raritan Valley Line	64.9	Church Street	G		NS Harrisburg Division Track Chart 2008	11/12/2011		FALSE
Raritan Valley Line	64.33	Farm Crossing		Р	NS Harrisburg Division Track Chart 2008	11/12/2011		FALSE
Raritan Valley Line	64.18	Farm Crossing		P	NS Harrisburg Division Track Chart 2008	11/12/2011		FALSE
Raritan Valley Line	64.05	Driveway		P	NS Harrisburg Division Track Chart 2008	11/12/2011		FALSE
Raritan Valley Line	63.26	Private		P	NS Harrisburg Division Track Chart 2008	11/12/2011		FALSE
Raritan Valley Line	62.86	Driveway		P	NS Harrisburg Division Track Chart 2008	11/12/2011		FALSE
Raritan Valley Line	62.72	Wecdco		Р	NS Harrisburg Division Track Chart 2008	11/12/2011		FALSE
Raritan Valley Line		Farm Crossing		Р	NS Harrisburg Division Track Chart 2008	11/12/2011		FALSE
Raritan Valley Line		Farm Crossing		Р	NS Harrisburg Division Track Chart 2008	11/12/2011		FALSE
Raritan Valley Line	1	Farm Crossing		Р	NS Harrisburg Division Track Chart 2008	11/12/2011		FALSE
Raritan Valley Line		Valley Station Road	F		NS Harrisburg Division Track Chart 2008	11/12/2011		FALSE
Raritan Valley Line		Patternburgh Road	F		NS Harrisburg Division Track Chart 2008	11/12/2011		FALSE
Raritan Valley Line		Driveway		P	NS Harrisburg Division Track Chart 2008	11/12/2011		FALSE
Raritan Valley Line		Driveway		P	NS Harrisburg Division Track Chart 2008	11/12/2011		FALSE
Raritan Valley Line		Driveway	-	Р	NS Harrisburg Division Track Chart 2008	11/12/2011		FALSE
Raritan Valley Line		Bells Crossing	F	P	NS Harrisburg Division Track Chart 2008	11/12/2011		FALSE
Raritan Valley Line		Private		P P	NJTransit ETT 601: November 6, 2011	11/12/2011		FALSE
Raritan Valley Line		Annandale Crossing	_	P	NJTransit ETT 601: November 6, 2011 NJTransit ETT 601: November 6, 2011	11/12/2011 11/12/2011		FALSE
Raritan Valley Line Raritan Valley Line		Central Ave Old Mountain Road	G G		NJTransit ETT 601: November 6, 2011 NJTransit ETT 601: November 6, 2011	11/12/2011		TRUE FALSE
Raritan Valley Line		Private	0	P	NJTransit ETT 601: November 6, 2011	11/12/2011	11/12/2011	TRUE
Raritan Valley Line		Flemington Road	G	<u>'</u>	NJTransit ETT 601: November 6, 2011	11/12/2011	11/12/2011	FALSE
Raritan Valley Line		School Road	G		NJTransit ETT 601: November 6, 2011	11/12/2011		FALSE
Raritan Valley Line		Coddington Road	G		NJTransit ETT 601: November 6, 2011	11/12/2011		FALSE
Raritan Valley Line		Ridge Road	G		NJTransit ETT 601: November 6, 2011	11/12/2011		FALSE
Raritan Valley Line		County Line Road	G		NJTransit ETT 601: November 6, 2011	11/12/2011		FALSE
Raritan Valley Line		Vollers		Р	NJTransit ETT 601: November 6, 2011	11/12/2011		FALSE
Montclair-Boonton Line		Fairfield Road	G		NJTransit ETT 601: November 6, 2011	12/1/2011		FALSE
Montclair-Boonton Line		Route 202	G		NJTransit ETT 601: November 6, 2011	12/1/2011		FALSE
Montclair-Boonton Line		Ryerson Road	G		NJTransit ETT 601: November 6, 2011	12/1/2011		FALSE
Montclair-Boonton Line		Beaverbrook Road	G		NJTransit ETT 601: November 6, 2011	12/1/2011		FALSE
Montclair-Boonton Line		Pedestrian	G		NJTransit ETT 601: November 6, 2011	12/1/2011		FALSE
Montclair-Boonton Line		Abbott Road	F		NJTransit ETT 601: November 6, 2011	12/1/2011		FALSE
Montclair-Boonton Line		Fulton Street	G		NJTransit ETT 601: November 6, 2011	12/1/2011		FALSE
Montclair-Boonton Line		Parking Lot	G		NJTransit ETT 601: November 6, 2011	12/1/2011		FALSE
Gladstone Line		Livingston & Central	G		NJTransit ETT 601: November 6, 2011	12/1/2011		FALSE
Gladstone Line		Foley Place	G		NJTransit ETT 601: November 6, 2011	12/1/2011		FALSE
Gladstone Line		Spring St. (Ped. Xing)	G		NJTransit ETT 601: November 6, 2011	12/1/2011		FALSE
Gladstone Line		Union Ave	G	t	NJTransit ETT 601: November 6, 2011	12/1/2011	1	FALSE

Line_Name	MP	Cross_Street_Name	Control Type	Private	Source	Date_Modified	Creation Date	Edited
Gladstone Line	-	Snyder Avenue	G		NJTransit ETT 601: November 6, 2011	12/1/2011		FALSE
Gladstone Line		Plainfeild Avenue	G		NJTransit ETT 601: November 6, 2011	12/1/2011		FALSE
Gladstone Line	27.09	Mountain Avenue	G		NJTransit ETT 601: November 6, 2011	12/1/2011		FALSE
Gladstone Line	27.68	Morristown Road	G		NJTransit ETT 601: November 6, 2011	12/1/2011		FALSE
Gladstone Line	28.54	Main Street	G		NJTransit ETT 601: November 6, 2011	12/1/2011		FALSE
Gladstone Line	29.75	Northfield Road	G		NJTransit ETT 601: November 6, 2011	12/1/2011		FALSE
Gladstone Line	30.04	Division Street	G		NJTransit ETT 601: November 6, 2011	12/1/2011		FALSE
Gladstone Line	30.11	Main Street	F		NJTransit ETT 601: November 6, 2011	12/1/2011		FALSE
Gladstone Line	30.5	Pond Hill Road	G		NJTransit ETT 601: November 6, 2011	12/1/2011		FALSE
Gladstone Line	32.39	Lake Road	G		NJTransit ETT 601: November 6, 2011	12/1/2011		FALSE
Gladstone Line	33.54	Ridge Road	G		NJTransit ETT 601: November 6, 2011	12/1/2011		FALSE
Gladstone Line	34.83	Depot Place	G		NJTransit ETT 601: November 6, 2011	12/1/2011		FALSE
Gladstone Line	35.3	Ferrantes		Р	NJTransit ETT 601: November 6, 2011	12/1/2011		FALSE
Gladstone Line	35.7	Meadowbrook Farms		Р	NJTransit ETT 601: November 6, 2011	12/1/2011		FALSE
Gladstone Line	36.1	Meadowbrook Farms		Р	NJTransit ETT 601: November 6, 2011	12/1/2011		FALSE
Gladstone Line	36.41	Meeker Road	G		NJTransit ETT 601: November 6, 2011	12/1/2011		FALSE
Gladstone Line	37.4	Whitenack Road	G		NJTransit ETT 601: November 6, 2011	12/1/2011		FALSE
Gladstone Line		Route 202	G		NJTransit ETT 601: November 6, 2011	12/1/2011		FALSE
Gladstone Line	_	Holland Ave	G	1	NJTransit ETT 601: November 6, 2011	12/1/2011		FALSE
Gladstone Line	-	Park Avenue	F		NJTransit ETT 601: November 6, 2011	12/1/2011		FALSE
Gladstone Line	_	Private	-	Р	NJTransit ETT 601: November 6, 2011	12/1/2011		FALSE
Raritan Valley Line	_	Readington Road	G	1	NJTransit ETT 601: November 6, 2011	11/12/2011		FALSE
Raritan Valley Line		Station Road	G		NJTransit ETT 601: November 6, 2011	11/12/2011		TRUE
Raritan Valley Line	-	Anderson Street	G	<b>-</b>	NJTransit ETT 601: November 6, 2011	11/12/2011		FALSE
· · · · · · · · · · · · · · · · · · ·		Thompson Street	G		NJTransit ETT 601: November 6, 2011	11/12/2011		FALSE
Raritan Valley Line Raritan Valley Line	-	Egan's Crossing	G	<del>                                     </del>	NJTransit ETT 601: November 6, 2011 NJTransit ETT 601: November 6, 2011	11/12/2011		FALSE
	-	0	G			11/12/2011		_
Raritan Valley Line	31.24	Polhemus Lane	G		NJTransit ETT 601: November 6, 2011			FALSE
Raritan Valley Line	-		_		NJTransit ETT 601: November 6, 2011	11/12/2011		TRUE
Raritan Valley Line		Lamonte Avenue	G		NJTransit ETT 601: November 6, 2011	11/12/2011		FALSE
Raritan Valley Line		Vosseler Avenue	G		NJTransit ETT 601: November 6, 2011	11/12/2011		FALSE
Raritan Valley Line	-	Cedar Avenue	G	<u> </u>	NJTransit ETT 601: November 6, 2011	11/12/2011		FALSE
Raritan Valley Line		Hy-Rail Set Off	_	Р	NJTransit ETT 601: November 6, 2011	11/12/2011		FALSE
N. Jersey Coast Ln (So.)		Augusta Street	G		NJTransit ETT 601: November 6, 2011	12/1/2011		TRUE
N. Jersey Coast Ln (So.)	-	John Street	G		NJTransit ETT 601: November 6, 2011	12/1/2011		TRUE
N. Jersey Coast Ln (So.)		Country Road	G		NJTransit ETT 601: November 6, 2011	12/1/2011		TRUE
N. Jersey Coast Ln (So.)		Cliffwood Avenue	G		NJTransit ETT 601: November 6, 2011	12/1/2011		TRUE
N. Jersey Coast Ln (So.)	6.61	Main Street	G		NJTransit ETT 601: November 6, 2011	12/1/2011		FALSE
N. Jersey Coast Ln (So.)	6.72	Atlantic Avenue	G		NJTransit ETT 601: November 6, 2011	12/1/2011		FALSE
N. Jersey Coast Ln (So.)	8.02	Beers Street	G		NJTransit ETT 601: November 6, 2011	12/1/2011		FALSE
N. Jersey Coast Ln (So.)	8.41	Holmdel Road	G		NJTransit ETT 601: November 6, 2011	12/1/2011		FALSE
N. Jersey Coast Ln (So.)	8.99	Bethany Road	G		NJTransit ETT 601: November 6, 2011	12/1/2011		FALSE
N. Jersey Coast Ln (So.)	10.25	Centerville Road	G		NJTransit ETT 601: November 6, 2011	12/1/2011		FALSE
N. Jersey Coast Ln (So.)	12.72	Church Street	G		NJTransit ETT 601: November 6, 2011	12/1/2011		FALSE
N. Jersey Coast Ln (So.)	14.38	Oak Hill Road	G		NJTransit ETT 601: November 6, 2011	12/1/2011		FALSE
N. Jersey Coast Ln (So.)	15.63	Navesink River Road	G		NJTransit ETT 601: November 6, 2011	12/1/2011		FALSE
N. Jersey Coast Ln (So.)	16.28	Shrewsbury Avenue	G		NJTransit ETT 601: November 6, 2011	12/1/2011		FALSE
N. Jersey Coast Ln (So.)	16.41	Bridge/Mountain Street	G		NJTransit ETT 601: November 6, 2011	12/1/2011		FALSE
N. Jersey Coast Ln (So.)	16.58	Chestnut Street	G		NJTransit ETT 601: November 6, 2011	12/1/2011		FALSE
N. Jersey Coast Ln (So.)	17.01	West Bergen Place	G		NJTransit ETT 601: November 6, 2011	12/1/2011		FALSE
N. Jersey Coast Ln (So.)	17.36	Broad Street (Route 35)	G		NJTransit ETT 601: November 6, 2011	12/1/2011		FALSE
N. Jersey Coast Ln (So.)	17.64	White Road	G		NJTransit ETT 601: November 6, 2011	12/1/2011		FALSE
N. Jersey Coast Ln (So.)		Sycamore Avenue	G		NJTransit ETT 601: November 6, 2011	12/1/2011		FALSE
N. Jersey Coast Ln (So.)	_	Oceanport Avenue	G		NJTransit ETT 601: November 6, 2011	12/1/2011		FALSE
N. Jersey Coast Ln (So.)		Silverside Avenue	G		NJTransit ETT 601: November 6, 2011	12/1/2011		FALSE
N. Jersey Coast Ln (So.)	_	Leonard Avenue	G		NJTransit ETT 601: November 6, 2011	12/1/2011		FALSE
N. Jersey Coast Ln (Mid)	_	Port Au-Peck Avenue	G		NJTransit ETT 601: November 6, 2011	12/1/2011		FALSE
N. Jersey Coast Ln (Mid)	-	Racetrack	G	Р	NJTransit ETT 601: November 6, 2011	12/1/2011		FALSE
N. Jersey Coast Ln (Mid)		Branchport Avenue	G	i	NJTransit ETT 601: November 6, 2011	12/1/2011		FALSE
N. Jersey Coast Ln (Mid)		Joline Avenue	G		NJTransit ETT 601: November 6, 2011	12/1/2011		FALSE
N. Jersey Coast Ln (Mid)		Broadway	G	<del>                                     </del>	NJTransit ETT 601: November 6, 2011	12/1/2011		FALSE
N. Jersey Coast Ln (Mid)		Chelsea/5th Avenue	G	<del>                                     </del>	NJTransit ETT 601: November 6, 2011	12/1/2011		FALSE
N. Jersey Coast Ln (So.)		Westwood Avenue	G	1	NJTransit ETT 601: November 6, 2011	12/1/2011		FALSE
N. Jersey Coast Ln (So.)	-	Ped Xing	G	<del>                                     </del>	NJTransit ETT 601: November 6, 2011	12/1/2011		FALSE
N. Jersey Coast Ln (So.)		Beth Avenue	G	<b>-</b>	NJTransit ETT 601: November 6, 2011	12/1/2011		FALSE
			G	1		12/1/2011		
N. Jersey Coast Ln (So.)		West End Avenue		-	NJTransit ETT 601: November 6, 2011			FALSE
N. Jersey Coast Ln (So.)		Brighton Avenue	G	-	NJTransit ETT 601: November 6, 2011	12/1/2011		FALSE
N. Jersey Coast Ln (So.)		Cedar Avenue	G	1	NJTransit ETT 601: November 6, 2011	12/1/2011		FALSE
N. Jersey Coast Ln (So.)		Roosevelt Avenue	G	1	NJTransit ETT 601: November 6, 2011	12/1/2011		FALSE
N. Jersey Coast Ln (So.)		Grant Avenue	G	<u> </u>	NJTransit ETT 601: November 6, 2011	12/1/2011		FALSE
N. Jersey Coast Ln (So.)		Sherman Avenue	G		NJTransit ETT 601: November 6, 2011	12/1/2011		FALSE
N. Jersey Coast Ln (So.)		Roseld Avenue	G		NJTransit ETT 601: November 6, 2011	12/1/2011		FALSE
N. Jersey Coast Ln (So.)		Dummond Avenue	G		NJTransit ETT 601: November 6, 2011	12/1/2011		FALSE
N. Jersey Coast Ln (So.)		Spier Avenue	G		NJTransit ETT 601: November 6, 2011	12/1/2011		FALSE
N. Jersey Coast Ln (So.)	36.33	Corlies Avenue	G	1	NJTransit ETT 601: November 6, 2011	12/1/2011	i	FALSE

Marrian (Cost Lin (So.)   27.25   Solit America   G   Mill America (Solit Lin (Sol.)   27.35   Solit America   G   Mill America (Solit Lin (Sol.)   27.35   Solit America   G   Mill A									
Section Cost Lin (Sel)	Line Name	MD	Cross Street Name		Drivata	Course	Data Madified		Editod
Statemy Constal Doi:   1277   2014 Acres   6   National State   1277   2014	-				Private	i	_	Date	
Marriery Cost In (Sol.   27.25   Solit Avenue   G		-				,	<del></del>		FALSE
Marener Costs Lin (So.)   2.7.4   6 feb) American   G   Millerson (Eff SQL) November 6, 2011   177/7071   174.		1				,			FALSE
Network Cost Lin (So.)		27.35	Sunset Avenue	G		NJTransit ETT 601: November 6, 2011			FALSE
Materian   Continue   Continue	N. Jersey Coast Ln (So.)	27.44	Fifth Avenue	G		NJTransit ETT 601: November 6, 2011	12/1/2011		FALSE
Marting Coast Los   150   27.47   Second Avenue   0   Millerant ET 1601, November 6, 2011   127,7031   F455   Marting Coast Los   150   27.58   Sebary Avenue   0   Millerant ET 1601, November 6, 2011   127,7031   F455   Marting Coast Los   150   27.59   Sebary Avenue   0   Millerant ET 1601, November 6, 2011   127,7031   F455   Millerant ET 1601, November 6, 2011   Millerant ET 1601,	N. Jersey Coast Ln (So.)	27.51	Fourth Avenue	G		NJTransit ETT 601: November 6, 2011	12/1/2011		FALSE
Marener (Cost LL (SG)	N. Jersey Coast Ln (So.)	27.59	Third Avenue	_		NJTransit ETT 601: November 6, 2011			FALSE
Marriery Coast In (So.)   27.80   Ashtary Annean   G   Marriery FT 6011   Neverther 6, 2011   12/1/2011   FASS   Marriery Coast In (So.)   27.96   Symmetrified Neverule   G   Marriery Coast In (So.)   27.96   Symmetrified Neverule   G   Marriery Coast In (So.)   27.96   Symmetrified Neverule   G   Marriery Coast In (So.)   28.00   Daniel Neverule   G   Marriery Coast In (So.)   28.01   12/1/2011   FASS   Neverule   G   Marriery Coast In (So.)   28.02   Dake Neverule   G   Marriery Coast In (So.)   29.02   Dake Neverule   G   Marriery Coast In (So.)   29.02   Dake Neverule   G   Marriery Coast In (So.)   29.03   Dake Neverule   G   M						i			FALSE
Numery Cost Let (So.)   27.95   Morring Accounts   S.		1							
Name			· · · · · · · · · · · · · · · · · · ·			,			
Mileser (Coast Let (So.)   28.03   Bangs Amenie   C									
Nicercy Coast Lin (So.)   28.25 (Lake Avenue   G   NiFransi ETT 601: November 6, 2011   12/1/2011   FASS   Nicercy Coast Lin (So.)   28.67 (Lilli Avenue   G   NiFransi ETT 601: November 6, 2011   12/1/2011   FASS   Nicercy Coast Lin (So.)   2905 (Entree Avenue   G   NiFransi ETT 601: November 6, 2011   12/1/2011   FASS   Nicercy Coast Lin (So.)   2905 (Entree Avenue   G   NiFransi ETT 601: November 6, 2011   12/1/2011   FASS   Nicercy Coast Lin (So.)   2905 (Entree Avenue   G   NiFransi ETT 601: November 6, 2011   12/1/2011   FASS   Nicercy Coast Lin (So.)   2925 (Coast Lin									
Numbers   Cost to 150.  28.53   Cordies Avenue/Notice 35   0   Numbers   Cost to 150.  28.67   Ill Avenue   0   Numbers   Cost to 150.  28.67   Ill Avenue   0   Numbers   Cost to 150.  20.1   12/1/2011   FASS   Numbers   Cost to 150.  29.01   Lareine Avenue   0   Numbers   Cost to 150.  29.01   12/1/2011   FASS   Numbers   Cost to 150.  29.01   Lareine Avenue   0   Numbers   Cost to 150.  29.01   12/1/2011   FASS   Numbers   Cost to 150.  29.01   Lareine Avenue   0   Numbers   Cost to 150.  29.01   12/1/2011   FASS   Numbers   Cost to 150.  29.01   Lareine Avenue   0   Numbers   Cost to 150.  29.01   12/1/2011   FASS   Numbers   Cost to 150.  29.01   Lareine Avenue   0   Numbers   Cost to 150.  29.01   12/1/2011   FASS   Numbers   Cost to 150.  20.01   Lareine Avenue   0   Numbers   Cost to 150.  20.01   12/1/2011   FASS   Numbers   Cost to 150.  20.01   Lareine Avenue   0   Numbers   Cost to 150.  20.01   12/1/2011   FASS   Numbers   Cost to 150.  20.01   Lareine Avenue   0   Numbers   Cost to 150.  20.01   Lareine Avenu			-	_		,			
Number   Coast Lin (So.)   201   1217/1001   7435   7436		-							FALSE
Numery Coast Int (So.)   220   Lavene Avenue   C   Numery Coast Int (So.)   220   Enrich Avenue   G   Numery Coast Int (So.)   221   271/2011   FASS   Numery Coast Int (So.)   29.32   Enrich Avenue   G   Numery Coast Int (So.)   30.52   Seventh Avenue   G   Numery Coast Int (So.)   30.52   Seventh Avenue   G   Numery Coast Int (So.)   30.52   Seventh Avenue   G   Numery Coast Int (So.)   30.76   Test (Numery Coast Int (So.)   30.77   Test (So.)   30.77		-	·						FALSE
N. Jersey Cost Int (So.)   29.22   Fourth Avenue   G   N. Transit ETT 60.11   1271/2011   FASS   N. Jersey Cost Int (So.)   29.35   Severeth Avenue   G   N. Transit ETT 60.11 November 6, 2011   1271/2011   FASS   N. Jersey Cost Int (So.)   30.55   Severeth Avenue   G   N. Transit ETT 60.11 November 6, 2011   1271/2011   FASS   N. Jersey Cost Int (So.)   30.67   Tenth Avenue   G   N. Transit ETT 60.11 November 6, 2011   1271/2011   FASS   N. Jersey Cost Int (So.)   30.99   39th Avenue   G   N. Transit ETT 60.11 November 6, 2011   1271/2011   FASS   N. Jersey Cost Int (So.)   30.99   39th Avenue   G   N. Transit ETT 60.11 November 6, 2011   1771/2011   FASS   N. Jersey Cost Int (So.)   30.99   39th Avenue   G   N. Transit ETT 60.11 November 6, 2011   1771/2011   FASS   N. Jersey Cost Int (So.)   30.99   39th Avenue   G   N. Transit ETT 60.11 November 6, 2011   1771/2011   FASS   N. Jersey Cost Int (So.)   30.39   39th Avenue   G   N. Transit ETT 60.11 November 6, 2011   1771/2011   FASS   N. Jersey Cost Int (So.)   30.39   39th Avenue   G   N. Transit ETT 60.11 November 6, 2011   1771/2011   FASS   N. Jersey Cost Int (So.)   31.22   37th Avenue   G   N. Transit ETT 60.11 November 6, 2011   1771/2011   FASS   N. Jersey Cost Int (So.)   31.22   37th Avenue   G   N. Transit ETT 60.11 November 6, 2011   1771/2011   FASS   N. Jersey Cost Int (So.)   31.22   37th Avenue   G   N. Transit ETT 60.11 November 6, 2011   1771/2011   FASS   N. Jersey Cost Int (So.)   31.22   01.00 transit Social									FALSE
Number   Coast Int   So.   30.5   Septer   Avenue   G   Number   Coast Int   So.   30.5   Eight Avenue   G   Number   Eight   Coast Int   So.   30.5   Eight Avenue   G   Number   Eight   Coast Int   So.   30.5   Eight Avenue   G   Number   Eight   Coast Int   So.   30.5   Eight   Eight   Eight   Coast Int   So.   30.5   Eight	N. Jersey Coast Ln (So.)	29.08	Brinley Avenue	G		NJTransit ETT 601: November 6, 2011	12/1/2011		FALSE
Number   Coast In (So.)   30.52   Seventh Avenue   G   NuTransit ETT 60.1 November 6, 2011   17/1/7011   FASS   Number   Coast In (So.)   30.74   Iroth Avenue   G   NuTransit ETT 60.1 November 6, 2011   17/1/7011   FASS   Number   Coast In (So.)   30.86   Izon Avenue   G   NuTransit ETT 60.1 November 6, 2011   17/1/7011   FASS   Number   Coast In (So.)   30.96   IZON Avenue   G   NuTransit ETT 60.1 November 6, 2011   17/1/7011   FASS   Number   Coast In (So.)   30.96   IZON Avenue   G   NuTransit ETT 60.1 November 6, 2011   17/1/7011   FASS   Number   Coast In (So.)   30.91   IZON Avenue   G   NuTransit ETT 60.1 November 6, 2011   17/1/7011   FASS   Number   Coast In (So.)   31.91   IZON Avenue   G   NuTransit ETT 60.1 November 6, 2011   17/1/7011   FASS   Number   Coast In (So.)   31.91   IZON Avenue   G   NuTransit ETT 60.1 November 6, 2011   17/1/7011   FASS   Number   Coast In (So.)   31.91   IZON Avenue   G   NuTransit ETT 60.1 November 6, 2011   17/1/7011   FASS   Number   Coast In (So.)   32.22   Ludlow Avenue   G   NuTransit ETT 60.1 November 6, 2011   17/1/7011   FASS   Number   Coast In (So.)   32.23   Ludlow Avenue   G   NuTransit ETT 60.1 November 6, 2011   17/1/7011   FASS   Number   Coast In (So.)   32.23   Ludlow Avenue   G   NuTransit ETT 60.1 November 6, 2011   17/1/7011   FASS   Number   Coast In (So.)   32.23   Ludlow Avenue   G   NuTransit ETT 60.1 November 6, 2011   17/1/7011   FASS   Number   Coast In (So.)   32.24   Ludlow Avenue   G   NuTransit ETT 60.1 November 6, 2011   17/1/7011   FASS   Number   Coast In (So.)   32.25   Ludlow Avenue   G   NuTransit ETT 60.1 November 6, 2011   17/1/7011   FASS   Number   Coast In (So.)   32.25   Variant November G   Coast In (So.)	N. Jersey Coast Ln (So.)	29.22	Fourth Avenue	G		NJTransit ETT 601: November 6, 2011	12/1/2011		FALSE
N.     Servey Coast Lin (So.)   30.6   Egith Avenue   G   NUTransit ETT GOI. November 6, 2011   12/1/2011   FASS   N.   Jervey Coast Lin (So.)   30.88   12th Avenue   G   NUTransit ETT GOI. November 6, 2011   12/1/2011   FASS   N.   Jervey Coast Lin (So.)   30.88   12th Avenue   G   NUTransit ETT GOI. November 6, 2011   12/1/2011   FASS   N.   Jervey Coast Lin (So.)   31.08   13th Avenue   G   NUTransit ETT GOI. November 6, 2011   12/1/2011   FASS   N.   Jervey Coast Lin (So.)   31.08   13th Avenue   G   NUTransit ETT GOI. November 6, 2011   12/1/2011   FASS   N.   Jervey Coast Lin (So.)   31.45   13th Avenue   G   NUTransit ETT GOI. November 6, 2011   12/1/2011   FASS   N.   Jervey Coast Lin (So.)   31.45   13th Avenue   G   NUTransit ETT GOI. November 6, 2011   12/1/2011   FASS   N.   Jervey Coast Lin (So.)   31.45   13th Avenue   G   NUTransit ETT GOI. November 6, 2011   12/1/2011   FASS   N.   Jervey Coast Lin (So.)   32.13   Church Street   G   NUTransit ETT GOI. November 6, 2011   12/1/2011   FASS   N.   Jervey Coast Lin (So.)   32.13   Church Street   G   NUTransit ETT GOI. November 6, 2011   12/1/2011   FASS   N.   Jervey Coast Lin (So.)   32.14   Clair Avenue   G   NUTransit ETT GOI. November 6, 2011   12/1/2011   FASS   N.   Jervey Coast Lin (So.)   32.12   Clair Avenue   G   NUTransit ETT GOI. November 6, 2011   12/1/2011   FASS   N.   Jervey Coast Lin (So.)   32.72   Warren Avenue   G   NUTransit ETT GOI. November 6, 2011   12/1/2011   FASS   N.   Jervey Coast Lin (So.)   32.72   Warren Avenue   G   NUTransit ETT GOI. November 6, 2011   12/1/2011   FASS   N.   Jervey Coast Lin (So.)   33.42   Shore November G   G   NUTransit ETT GOI. November 6, 2011   12/1/2011   FASS   N.   Jervey Coast Lin (So.)   33.43   Shore November G   G   NUTransit ETT GOI. November 6, 2011   12/1/2011   FASS   N.   Jervey Coast Lin (So.)   33.43   Shore November G   G   NUTransit ETT GOI. November 6, 2011   12/1/2011   FASS   N.   Jervey Coast Lin (So.)   33.43   Shore November G   G   NUTransit ETT GOI. November 6, 2011	N. Jersey Coast Ln (So.)	29.35	Evergreen Avenue	G		NJTransit ETT 601: November 6, 2011	12/1/2011		FALSE
N.   Network Coast Lin (So.)   30.74   Tenth Avenue   G		1				i			FALSE
N. Jersey Coast In (So.)   30.88   12th Avenue   G   NUTransit ETT (G1. November 6, 2011   12/1/2011   FALS   N. Jersey Coast In (So.)   31.88   16th Avenue   G   NUTransit ETT (G1. November 6, 2011   12/1/2011   FALS   N. Jersey Coast In (So.)   31.85   16th Avenue   G   NUTransit ETT (G1. November 6, 2011   12/1/2011   FALS   N. Jersey Coast In (So.)   31.45   18th Avenue   G   NUTransit ETT (G1. November 6, 2011   12/1/2011   FALS   N. Jersey Coast In (So.)   31.45   18th Avenue   G   NUTransit ETT (G1. November 6, 2011   12/1/2011   FALS   N. Jersey Coast In (So.)   32.15   Church Street   G   NUTransit ETT (G1. November 6, 2011   12/1/2011   FALS   N. Jersey Coast In (So.)   32.25   Ludriow Avenue   G   NUTransit ETT (G1. November 6, 2011   12/1/2011   FALS   N. Jersey Coast In (So.)   32.24   Clair Avenue   G   NUTransit ETT (G1. November 6, 2011   12/1/2011   FALS   N. Jersey Coast In (So.)   32.24   Clair Avenue   G   NUTransit ETT (G1. November 6, 2011   12/1/2011   FALS   N. Jersey Coast In (So.)   32.27   Marren Avenue   G   NUTransit ETT (G1. November 6, 2011   12/1/2011   FALS   N. Jersey Coast In (So.)   32.27   Marren Avenue   G   NUTransit ETT (G1. November 6, 2011   12/1/2011   FALS   N. Jersey Coast In (So.)   33.42   Shore Noveme   G   NUTransit ETT (G1. November 6, 2011   12/1/2011   FALS   N. Jersey Coast In (So.)   33.42   Shore Noveme   G   NUTransit ETT (G1. November 6, 2011   12/1/2011   FALS   N. Jersey Coast In (So.)   33.42   Shore Noveme   G   NUTransit ETT (G1. November 6, 2011   12/1/2011   FALS   N. Jersey Coast In (So.)   34.25   Warren Avenue   G   NUTransit ETT (G1. November 6, 2011   12/1/2011   FALS   N. Jersey Coast In (So.)   34.26   Warren Avenue   G   NUTransit ETT (G1. November 6, 2011   12/1/2011   FALS   N. Jersey Coast In (So.)   34.26   Warren Avenue   G   NUTransit ETT (G1. November 6, 2011   12/1/2011   FALS   N. Jersey Coast In (So.)   34.26   Warren Avenue   G   NUTransit ETT (G1. November 6, 2011   12/1/2011   FALS   N. Jersey Coast In (So.)   34.27   Warren			-						FALSE
N.     N.   N.     N.					<u> </u>	,		<u> </u>	FALSE
N_JERSEY_COAST_LIN_SO_)						i			
N_Lersy Coast Ln (So.)   3.1.22   37th Avenue   G   N_Larant ETT 601: November 6, 2011   12/1/2011   FASS   38th Avenue   G   N_Larant ETT 601: November 6, 2011   12/1/2011   FASS   N_Lersy Coast Ln (So.)   3.1.55   Wall Road   G   N_Larant ETT 601: November 6, 2011   12/1/2011   FASS   N_Lersy Coast Ln (So.)   3.2.5   Coast N_Lersy Coast Ln (So.)   3.2.7   Coast N_Lersy Coast Ln (So.)   3.2.7   Coast N_Lersy Coast Ln (So.)   3.2.7   Waren Avenue   G   N_Larant ETT 601: November 6, 2011   12/1/2011   FASS   N_Lersy Coast Ln (So.)   3.2.7   Waren Avenue   G   N_Larant ETT 601: November 6, 2011   12/1/2011   FASS   N_Lersy Coast Ln (So.)   3.2.5   Waren Avenue   G   N_Larant ETT 601: November 6, 2011   12/1/2011   FASS   N_Lersy Coast Ln (So.)   3.2.5   N_Lersy Coast Ln (So.)   3.2.6   Wallengton Avenue   G   N_Larant ETT 601: November 6, 2011   12/1/2011   FASS   N_Lersy Coast Ln (So.)   3.2.6   Wallengton Avenue   G   N_Larant ETT 601: November 6, 2011   12/1/2011   FASS   N_Lersy Coast Ln (So.)   3.2.6   Wallengton Avenue   G   N_Larant ETT 601: November 6, 2011   12/1/2011   FASS   N_Lersy Coast Ln (So.)   3.4.6   Wallengton Avenue   G   N_Larant ETT 601: November 6, 2011   12/1/2011   FASS   N_Lersy Coast Ln (So.)   3.4.6   Wallengton Avenue   G   N_Larant ETT 601: November 6, 2011   12/1/2011   FASS   N_Lersy Coast Ln (So.)   3.4.6   Wallengton Avenue   G   N_Larant ETT 601: November 6, 2011   12/1/2011   FASS   N_Lersy Coast Ln (So.)   3.4.6   Wallengton Avenue   G   N_Larant ETT 601: November 6, 2011   12/1/2011   FASS   N_Lersy Coast Ln (So.)   3.2.6   Wallengton Avenue   G   N_Larant ETT 601: November 6, 2011   12/1/2011   FASS   N_Lers						,		-	
N_Lersey Coast Ln (So.)   31.45   38th Avenue   G   N_LTransl ETT 601: November 6, 2011   12/1/2011   FASS   N_Lersey Coast Ln (So.)   32.13   Church Street   G   N_LTransl ETT 601: November 6, 2011   12/1/2011   FASS   N_Lersey Coast Ln (So.)   32.25   Loddow Avenue   G   N_LTransl ETT 601: November 6, 2011   12/1/2011   FASS   N_Lersey Coast Ln (So.)   32.24   Digition Avenue   G   N_LTransl ETT 601: November 6, 2011   12/1/2011   FASS   N_Lersey Coast Ln (So.)   32.27   Variety Avenue   G   N_LTransl ETT 601: November 6, 2011   12/1/2011   FASS   N_Lersey Coast Ln (So.)   32.27   Variety Avenue   G   N_LTransl ETT 601: November 6, 2011   12/1/2011   FASS   N_Lersey Coast Ln (So.)   32.27   Variety Avenue   G   N_LTransl ETT 601: November 6, 2011   12/1/2011   FASS   N_Lersey Coast Ln (So.)   32.27   Variety Avenue   G   N_LTransl ETT 601: November 6, 2011   12/1/2011   FASS   N_Lersey Coast Ln (So.)   33.29   Ocean Avenue   G   N_LTransl ETT 601: November 6, 2011   12/1/2011   FASS   N_Lersey Coast Ln (So.)   33.24   Store Road   G   N_LTransl ETT 601: November 6, 2011   12/1/2011   FASS   N_Lersey Coast Ln (So.)   33.25   Store Road   G   N_LTransl ETT 601: November 6, 2011   12/1/2011   FASS   N_Lersey Coast Ln (So.)   33.25   Store Road   G   N_LTransl ETT 601: November 6, 2011   12/1/2011   FASS   N_Lersey Coast Ln (So.)   33.25   Store Road   G   N_LTransl ETT 601: November 6, 2011   12/1/2011   FASS   N_Lersey Coast Ln (So.)   34.62   Storekton Lake Boulevard   G   N_LTransl ETT 601: November 6, 2011   12/1/2011   FASS   N_Lersey Coast Ln (So.)   34.25   Main Street   G   N_LTransl ETT 601: November 6, 2011   12/1/2011   FASS   N_Lersey Coast Ln (So.)   35.51   Fisk Avenue   G   N_LTransl ETT 601: November 6, 2011   12/1/2011   FASS   N_Lersey Coast Ln (So.)   36.48   Roadway   G   N_LTransl ETT 601: November 6, 2011   12/1/2011   FASS   N_Lersey Coast Ln (So.)   36.49   Arroad Avenue   G   N_LTransl ETT 601: November 6, 2011   12/1/2011   FASS   N_Lersey Coast Ln (So.)   37.31   November 6, 2011   1							<del></del>		
N.     N.   N.     N.		-							
Nersey Coast Ln (So.)   32.25   Ludrow Avenue   G   NJTransit ETT 601: November 6, 2011   12/1/2011   FASS						,			FALSE
Netroy(Cost Ln (So.)   32.4 Gir Avenue   G   NITransit ETT 601: November 6, 2011   12/1/2011   FASS   N. Jersey Cost Ln (So.)   32.72   Warren Avenue   G   NITransit ETT 601: November 6, 2011   12/1/2011   FASS   N. Jersey Cost Ln (So.)   33.29   Ozean Avenue   G   NITransit ETT 601: November 6, 2011   12/1/2011   FASS   N. Jersey Cost Ln (So.)   33.29   Ozean Avenue   G   NITransit ETT 601: November 6, 2011   12/1/2011   FASS   N. Jersey Cost Ln (So.)   33.29   Shore Root G   NITransit ETT 601: November 6, 2011   12/1/2011   FASS   N. Jersey Cost Ln (So.)   33.67   Beacon Boulevard   G   NITransit ETT 601: November 6, 2011   12/1/2011   FASS   N. Jersey Cost Ln (So.)   34.62   Washington Avenue   G   NITransit ETT 601: November 6, 2011   12/1/2011   FASS   N. Jersey Cost Ln (So.)   34.62   Stockton Lake Boulevard   G   NITransit ETT 601: November 6, 2011   12/1/2011   FASS   N. Jersey Cost Ln (So.)   34.62   Stockton Lake Boulevard   G   NITransit ETT 601: November 6, 2011   12/1/2011   FASS   N. Jersey Cost Ln (So.)   34.62   Stockton Lake Boulevard   G   NITransit ETT 601: November 6, 2011   12/1/2011   FASS   N. Jersey Cost Ln (So.)   35.51   Fisk Avenue   G   NITransit ETT 601: November 6, 2011   12/1/2011   FASS   N. Jersey Cost Ln (So.)   35.51   Fisk Avenue   G   NITransit ETT 601: November 6, 2011   12/1/2011   FASS   N. Jersey Cost Ln (So.)   36.41   Broadway   G   NITransit ETT 601: November 6, 2011   12/1/2011   FASS   N. Jersey Cost Ln (So.)   36.41   Broadway   G   NITransit ETT 601: November 6, 2011   12/1/2011   FASS   N. Jersey Cost Ln (So.)   37.19   Forman Avenue   G   NITransit ETT 601: November 6, 2011   12/1/2011   FASS   N. Jersey Cost Ln (So.)   37.31   New Jersey Avenue   G   NITransit ETT 601: November 6, 2011   12/1/2011   FASS   N. Jersey Cost Ln (So.)   37.34   Washington Avenue   G   NITransit ETT 601: November 6, 2011   12/1/2011   FASS   N. Jersey Cost Ln (So.)   37.34   Washington Avenue   G   NITransit ETT 601: November 6, 2011   12/1/2011   FASS   N. Jersey Cost Ln (So.)   3						,			FALSE
N.     S.       S.     S.     S.     S.     S.     S.     S.     S.     S.						i	12/1/2011		FALSE
N_EFSEY_COAST_LIN_SO.  33.27   Warren Avenue   G   NITransit ETT 601: November 6, 2011   12/1/2011   FASS   N_EFSEY_COAST_LIN_SO.  33.42   Shore Road   G   NITransit ETT 601: November 6, 2011   12/1/2011   FASS   N_EFSEY_COAST_LIN_SO.  33.42   Shore Road   G   NITransit ETT 601: November 6, 2011   12/1/2011   FASS   N_EFSEY_COAST_LIN_SO.  33.67   Beacon Boulevard   G   NITransit ETT 601: November 6, 2011   12/1/2011   FASS   N_EFSEY_COAST_LIN_SO.  33.67   Beacon Boulevard   G   NITransit ETT 601: November 6, 2011   12/1/2011   FASS   N_EFSEY_COAST_LIN_SO.  34.62   Stockton Lake Boulevard   G   NITransit ETT 601: November 6, 2011   12/1/2011   FASS   N_EFSEY_COAST_LIN_SO.  34.62   Stockton Lake Boulevard   G   NITransit ETT 601: November 6, 2011   12/1/2011   FASS   N_EFSEY_COAST_LIN_SO.  35.51   Fisk Avenue   G   NITransit ETT 601: November 6, 2011   12/1/2011   FASS   N_EFSEY_COAST_LIN_SO.  35.51   Fisk Avenue   G   NITransit ETT 601: November 6, 2011   12/1/2011   FASS   N_EFSEY_COAST_LIN_SO.  36.41   Broadway   G   NITransit ETT 601: November 6, 2011   12/1/2011   FASS   N_EFSEY_COAST_LIN_SO.  36.41   Broadway   G   NITransit ETT 601: November 6, 2011   12/1/2011   FASS   N_EFSEY_COAST_LIN_SO.  37.21   FASS   M_EFSEY_COAST_LIN_SO.  37.21   FASS   M_EFSEY_COAST_LIN_SO.  37.21   FASS   M_EFSEY_COAST_LIN_SO.  37.22   Alfantic Avenue   G   NITransit ETT 601: November 6, 2011   12/1/2011   FASS   N_EFSEY_COAST_LIN_SO.  37.23   Alfantic Avenue   G   NITransit ETT 601: November 6, 2011   12/1/2011   FASS   N_EFSEY_COAST_LIN_SO.  37.24   Washington Avenue   G   NITransit ETT 601: November 6, 2011   12/1/2011   FASS   N_EFSEY_COAST_LIN_SO.  37.33   New Jersey_Avenue   G   NITransit ETT 601: November 6, 2011   12/1/2011   FASS   N_EFSEY_COAST_LIN_SO.  37.34   Washington Avenue   G   NITransit ETT 601: November 6, 2011   12/1/2011   FASS   N_EFSEY_COAST_LIN_SO.  37.34   Washington Avenue   G   NITransit ETT 601: November 6, 2011   12/1/2011   FASS   N_EFSEY_COAST_LIN_SO.  37.34   Washington Avenue   G   NITransit ETT	N. Jersey Coast Ln (So.)	32.4	Clair Avenue	G		NJTransit ETT 601: November 6, 2011	12/1/2011		FALSE
Nersey Coast In (So.)   33.29   Ocean Avenue   G   NITransit ETT 601: November 6, 2011   12/1/2011   FASS	N. Jersey Coast Ln (So.)	32.47	Brighton Avenue	G		NJTransit ETT 601: November 6, 2011	12/1/2011		FALSE
N. Jersey Coast In (So.)   33.42   Shore Road   G   NJTransit ETT 601: November 6, 2011   12/1/2011   FALSI   N. Jersey Coast In (So.)   34.62   Shore Road   G   NJTransit ETT 601: November 6, 2011   12/1/2011   FALSI   N. Jersey Coast In (So.)   34.62   Shore Road   G   NJTransit ETT 601: November 6, 2011   12/1/2011   FALSI   N. Jersey Coast In (So.)   34.62   Shore Road   G   NJTransit ETT 601: November 6, 2011   12/1/2011   FALSI   N. Jersey Coast In (So.)   34.62   Shore Road   G   NJTransit ETT 601: November 6, 2011   12/1/2011   FALSI   N. Jersey Coast In (So.)   34.62   Shore Road   G   NJTransit ETT 601: November 6, 2011   12/1/2011   FALSI   N. Jersey Coast In (So.)   35.51   Fisk Avenue   G   NJTransit ETT 601: November 6, 2011   12/1/2011   FALSI   N. Jersey Coast In (So.)   35.51   Fisk Avenue   G   NJTransit ETT 601: November 6, 2011   12/1/2011   FALSI   N. Jersey Coast In (So.)   36.41   Broadway   G   NJTransit ETT 601: November 6, 2011   12/1/2011   FALSI   N. Jersey Coast In (So.)   36.43   Broadway   G   NJTransit ETT 601: November 6, 2011   12/1/2011   FALSI   N. Jersey Coast In (So.)   37.19   Forman Avenue   G   NJTransit ETT 601: November 6, 2011   12/1/2011   FALSI   N. Jersey Coast In (So.)   37.25   Atlantic Avenue   G   NJTransit ETT 601: November 6, 2011   12/1/2011   FALSI   N. Jersey Coast In (So.)   37.31   New Jersey Avenue   G   NJTransit ETT 601: November 6, 2011   12/1/2011   FALSI   N. Jersey Coast In (So.)   37.33   New Jersey Avenue   G   NJTransit ETT 601: November 6, 2011   12/1/2011   FALSI   N. Jersey Coast In (So.)   37.33   New Jersey Avenue   G   NJTransit ETT 601: November 6, 2011   12/1/2011   FALSI   N. Jersey Coast In (So.)   37.39   Oran Avenue   G   NJTransit ETT 601: November 6, 2011   12/1/2011   FALSI   N. Jersey Coast In (So.)   37.39   Oran Avenue   G   NJTransit ETT 601: November 6, 2011   12/1/2011   FALSI   N. Jersey Coast In (So.)   37.30   November 6, 2011   12/1/2011   FALSI   N. Jersey Coast In (So.)   37.30   November 6, 2011   12/1/2011   FALSI	N. Jersey Coast Ln (So.)	32.72	Warren Avenue	G		NJTransit ETT 601: November 6, 2011			FALSE
N.						i			FALSE
N. Jersey Coast Ln (So.)   34.62   Stockton Lake Boulevard   G   N. Jersey Coast Ln (So.)   34.62   Stockton Lake Boulevard   G   N. Jersey Coast Ln (So.)   34.52   Min Street   G   N. Jersey Coast Ln (So.)   34.52   Min Street   G   N. Jersey Coast Ln (So.)   35.51   Fisk Avenue   G   N. Jersey Coast Ln (So.)   35.51   Fisk Avenue   G   N. Jersey Coast Ln (So.)   35.51   Fisk Avenue   G   N. Jersey Coast Ln (So.)   35.51   Fisk Avenue   G   N. Jersey Coast Ln (So.)   35.87   Green Avenue   G   N. Jersey Coast Ln (So.)   35.88   Green Avenue   G   N. Jersey Coast Ln (So.)   36.41   Broadway   G   N. Jersey Coast Ln (So.)   36.99   Arnold Avenue   G   N. Jersey Coast Ln (So.)   37.19   Forman Avenue   G   N. Jersey Coast Ln (So.)   37.19   Forman Avenue   G   N. Jersey Coast Ln (So.)   37.19   Forman Avenue   G   N. Jersey Coast Ln (So.)   37.25   Atlantic Avenue   G   N. Jersey Coast Ln (So.)   37.31   New Jersey Avenue   G   N. Jersey Coast Ln (So.)   37.31   New Jersey Avenue   G   N. Jersey Coast Ln (So.)   37.49   Washington Avenue   G   N. Jersey Coast Ln (So.)   37.49   Washington Avenue   G   N. Jersey Coast Ln (So.)   37.49   Washington Avenue   G   N. Jersey Coast Ln (So.)   37.49   Washington Avenue   G   N. Jersey Coast Ln (So.)   37.49   Washington Avenue   G   N. Jersey Coast Ln (So.)   37.49   Washington Avenue   G   N. Jersey Coast Ln (So.)   37.40   Washington Avenue   G   N. Jersey Coast Ln (So.)   37.40   Washington Avenue   G   N. Jersey Coast Ln (So.)   37.40   Washington Avenue   G   N. Jersey Coast Ln (So.)   37.40   Washington Avenue   G   N. Jersey Coast Ln (So.)   37.40   Washington Avenue   G   N. Jersey Coast Ln (So.)   37.40   Washington Avenue   G   N. Jersey Coast Ln (So.)   37.40   Washington Avenue   G   N. Jersey Coast Ln (So.)   37.40   Washington Avenue   G   N. Jersey Coast Ln						i			FALSE
N. Jersey Coast Ln (So.)   34.62   Stockton Lake Boulevard   G   N. Jiransit ETT 601: November 6, 2011   12/1/2011   FALSI		1							
N_Jersey Coast Ln (So.)   34.92   Main Street   G   NJTransit ETT 601: November 6, 2011   12/1/2011   FALSI   N_Jersey Coast Ln (So.)   35.51   Fisk Avenue   G   NJTransit ETT 601: November 6, 2011   12/1/2011   TALSI   N_Jersey Coast Ln (So.)   35.87   Green Avenue   G   NJTransit ETT 601: November 6, 2011   12/1/2011   TALSI   N_Jersey Coast Ln (So.)   36.41   Broadway   G   NJTransit ETT 601: November 6, 2011   12/1/2011   TALSI   N_Jersey Coast Ln (So.)   36.99   Anold Avenue   G   NJTransit ETT 601: November 6, 2011   12/1/2011   FALSI   N_Jersey Coast Ln (So.)   37.91   Forman Avenue   G   NJTransit ETT 601: November 6, 2011   12/1/2011   TALSI   N_Jersey Coast Ln (So.)   37.93   Talsin Cavenue   G   NJTransit ETT 601: November 6, 2011   12/1/2011   TALSI   N_Jersey Coast Ln (So.)   37.31   New Jersey Avenue   G   NJTransit ETT 601: November 6, 2011   12/1/2011   TALSI   N_Jersey Coast Ln (So.)   37.31   New Jersey Avenue   G   NJTransit ETT 601: November 6, 2011   12/1/2011   TALSI   N_Jersey Coast Ln (So.)   37.39   Oscan House Rose/Route 35   G   NJTransit ETT 601: November 6, 2011   12/1/2011   TALSI   N_Jersey Coast Ln (So.)   37.83   Oscan House Rose/Route 35   G   NJTransit ETT 601: November 6, 2011   12/1/2011   TALSI   N_Jersey Coast Ln (So.)   39.03   Osborne Avenue   G   NJTransit ETT 601: November 6, 2011   12/1/2011   TALSI   N_Jersey Coast Ln (So.)   39.03   Osborne Avenue   G   NJTransit ETT 601: November 6, 2011   12/1/2011   TALSI   N_Jersey Coast Ln (So.)   39.03   Osborne Avenue   G   NJTransit ETT 501: November 6, 2011   12/1/2011   TALSI   N_Jersey Coast Ln (So.)   39.03   Osborne Avenue   G   NJTransit ETT 501: November 6, 2011   12/1/2011   TALSI   N_Jersey Coast Ln (So.)   39.03   Osborne Avenue   G   NJTransit ETT 501: April 3, 2010   10/19/2011   10/19/2011   TALSI   N_Jersey Coast Ln (So.)   39.03   Osborne Avenue   G   NJTransit ETT 501: April 3, 2010   10/19/2011   10/19/2011   TALSI   N_Jersey Coast Ln (So.)   N_Jersey Coast Ln (So.)   N_Jersey Coast Ln (So.)   N_Jersey Coa			-						
N_Jersey Coast Ln (So.)   35.51   Fisk Avenue   G   NJTransit ETT 601: November 6, 2011   12/1/2011   FALSI   N_Jersey Coast Ln (So.)   35.87   Green Avenue   G   NJTransit ETT 601: November 6, 2011   12/1/2011   FALSI   N_Jersey Coast Ln (So.)   36.49   Broadway   G   NJTransit ETT 601: November 6, 2011   12/1/2011   FALSI   N_Jersey Coast Ln (So.)   36.99   Arnold Avenue   G   NJTransit ETT 601: November 6, 2011   12/1/2011   FALSI   N_Jersey Coast Ln (So.)   37.19   Forman Avenue   G   NJTransit ETT 601: November 6, 2011   12/1/2011   FALSI   N_Jersey Coast Ln (So.)   37.25   Atlantic Avenue   G   NJTransit ETT 601: November 6, 2011   12/1/2011   FALSI   N_Jersey Coast Ln (So.)   37.23   Atlantic Avenue   G   NJTransit ETT 601: November 6, 2011   12/1/2011   FALSI   N_Jersey Coast Ln (So.)   37.31   New Jersey Avenue   G   NJTransit ETT 601: November 6, 2011   12/1/2011   FALSI   N_Jersey Coast Ln (So.)   37.39   Washington Avenue   G   NJTransit ETT 601: November 6, 2011   12/1/2011   FALSI   N_Jersey Coast Ln (So.)   37.89   Sobre Avenue   G   NJTransit ETT 601: November 6, 2011   12/1/2011   FALSI   N_Jersey Coast Ln (So.)   37.83   Ocean House Rose/Route 35   G   NJTransit ETT 601: November 6, 2011   12/1/2011   FALSI   N_Jersey Coast Ln (So.)   37.83   Ocean House Rose/Route 35   G   NJTransit ETT 601: November 6, 2011   12/1/2011   FALSI   N_Jersey Coast Ln (So.)   37.83   Ocean House Rose/Route 35   G   NJTransit ETT 601: November 6, 2011   12/1/2011   FALSI   N_Jersey Coast Ln (So.)   37.83   Ocean House Rose/Route 35   G   NJTransit ETT 601: November 6, 2011   12/1/2011   FALSI   N_Jersey Coast Ln (So.)   37.83   Ocean House Rose/Route 35   G   NJTransit ETT 601: April 3, 2010   10/19/2011   10/19/2011   TRUE   N_Jersey Coast Ln (So.)   37.83   Ocean House Rose/Route 35   G   NJTransit ETT 601: April 3, 2010   10/19/2011   10/19/2011   TRUE   N_Jersey Coast Ln (So.)   37.83   N_Jersey Coast Ln (So.)   37.83   N_Jersey Coast Ln (So.)   N_Jersey Coast Ln (So.)   N_Jersey Coast Ln (So.)   N_Jersey Co		+							_
N. Jersey Coast Ln (So.)   35.87   Green Avenue   G   N. Transit ETT 601: November 6, 2011   12/1/2011   FALSI   N. Jersey Coast Ln (So.)   36.49   Arnold Avenue   G   N. Transit ETT 601: November 6, 2011   12/1/2011   FALSI   N. Jersey Coast Ln (So.)   37.19   Forman Avenue   G   N. Transit ETT 601: November 6, 2011   12/1/2011   FALSI   N. Jersey Coast Ln (So.)   37.19   Forman Avenue   G   N. Transit ETT 601: November 6, 2011   12/1/2011   FALSI   N. Jersey Coast Ln (So.)   37.25   Atlantic Avenue   G   N. Transit ETT 601: November 6, 2011   12/1/2011   FALSI   N. Jersey Coast Ln (So.)   37.31   New Jersey Avenue   G   N. Transit ETT 601: November 6, 2011   12/1/2011   FALSI   N. Jersey Coast Ln (So.)   37.31   New Jersey Avenue   G   N. Transit ETT 601: November 6, 2011   12/1/2011   FALSI   N. Jersey Coast Ln (So.)   37.30   Osaborne Avenue   G   N. Transit ETT 601: November 6, 2011   12/1/2011   FALSI   N. Jersey Coast Ln (So.)   37.83   Ocan House Rose/Route 35   G   N. Transit ETT 601: November 6, 2011   12/1/2011   FALSI   N. Jersey Coast Ln (So.)   39.03   Osborne Avenue   G   N. Transit ETT 601: November 6, 2011   12/1/2011   FALSI   N. Jersey Coast Ln (So.)   39.03   Osborne Avenue   G   N. Transit ETT 601: November 6, 2011   12/1/2011   FALSI   N. Jersey Coast Ln (So.)   39.03   Osborne Avenue   G   N. Transit ETT 601: November 6, 2011   12/1/2011   FALSI   N. Jersey Coast Ln (So.)   39.03   Osborne Avenue   G   N. Transit ETT 501: April 3, 2010   10/19/2011   10/19/2011   TRUE   November 6, 2011   12/1/2011   10/19/2011   TRUE   November 6, 2011   12/1/2011   TRUE   November 6, 2011   12/1/2011   TRUE   November 6, 2012   12/1/2011   10/19/2011   TRUE   November 6, 2011   12/19/2011   10/19/2011   TRUE   November 6, 2011   November 6, 2011   10/19/2011   10/19/2011   TRUE   November 6, 2011   November 6, 2011   November 6, 2011   November 6, 201						,			
N. Jersey Coast Ln (So.)   36.41   Broadway   G   NJTransit ETT 601: November 6, 2011   12/1/2011   FALSI   N. Jersey Coast Ln (So.)   36.59   Arnold Avenue   G   NJTransit ETT 601: November 6, 2011   12/1/2011   FALSI   N. Jersey Coast Ln (So.)   37.19   Famma Avenue   G   NJTransit ETT 601: November 6, 2011   12/1/2011   FALSI   N. Jersey Coast Ln (So.)   37.25   Atlantic Avenue   G   NJTransit ETT 601: November 6, 2011   12/1/2011   FALSI   N. Jersey Coast Ln (So.)   37.31   New Jersey Avenue   G   NJTransit ETT 601: November 6, 2011   12/1/2011   FALSI   N. Jersey Coast Ln (So.)   37.49   Washington Avenue   G   NJTransit ETT 601: November 6, 2011   12/1/2011   FALSI   N. Jersey Coast Ln (So.)   37.49   Washington Avenue   G   NJTransit ETT 601: November 6, 2011   12/1/2011   FALSI   N. Jersey Coast Ln (So.)   37.83   Ocean House Rose/Route 35   G   NJTransit ETT 601: November 6, 2011   12/1/2011   FALSI   N. Jersey Coast Ln (So.)   39.03   Osborne Avenue   G   NJTransit ETT 601: November 6, 2011   12/1/2011   FALSI   Morristown Line   28.2   Private Road   P   NJTransit ETT 501: April 3, 2010   10/19/2011   10/19/2011   TRUE   November 6, 2011   12/1/2011   FALSI   N. Jersey Coast Ln (So.)   39.03   Osborne Avenue   G   NJTransit ETT 501: April 3, 2010   10/19/2011   10/19/2011   TRUE   November 6, 2011   10/19/2011   10/19/2011   TRUE   November 6, 2011   10/19/2011   10/19/2011   TRUE   November 6, 2011   10/19/2011   10/19/2011   10/19/2011   TRUE   November 6, 2011   10/19/2011						,			
N. Jersey Coast Ln (So.)   36,99 Arnold Avenue   G   NJTransit ETT 601: November 6, 2011   12/1/2011   FALSI N. Jersey Coast Ln (So.)   37.19 Forman Avenue   G   NJTransit ETT 601: November 6, 2011   12/1/2011   FALSI N. Jersey Coast Ln (So.)   37.31 New Jersey Avenue   G   NJTransit ETT 601: November 6, 2011   12/1/2011   FALSI N. Jersey Coast Ln (So.)   37.31 New Jersey Avenue   G   NJTransit ETT 601: November 6, 2011   12/1/2011   FALSI N. Jersey Coast Ln (So.)   37.49 Washington Avenue   G   NJTransit ETT 601: November 6, 2011   12/1/2011   FALSI N. Jersey Coast Ln (So.)   37.83 Ocean House Rose/Route 35   G   NJTransit ETT 601: November 6, 2011   12/1/2011   FALSI N. Jersey Coast Ln (So.)   39.03 Osborne Avenue   G   NJTransit ETT 601: November 6, 2011   12/1/2011   FALSI N. Jersey Coast Ln (So.)   39.03 Osborne Avenue   G   NJTransit ETT 601: November 6, 2011   12/1/2011   TAUS Morristown Line   38.1 Pedestrian   G   NJTransit ETT 601: November 6, 2011   10/19/2011   10/19/2011   TRUE Morristown Line   38.1 Pedestrian   G   NJTransit ETT 501: April 3, 2010   10/19/2011   10/19/2011   TRUE Morristown Line   57.3 Private   P   NJTransit ETT 501: April 3, 2010   10/19/2011   10/19/2011   TRUE Holph Line   20.05 Rahway Ave   Conrail Philadelphia Division Track Chart 1999   10/21/2011   TRUE Lehigh Line   20.19 Private   P   Conrail Philadelphia Division Track Chart 1999   10/21/2011   TRUE Lehigh Line   22.44 Private   P   Conrail Philadelphia Division Track Chart 1999   10/21/2011   10/21/2011   TRUE Lehigh Line   23.69 Tingley Road   Conrail Philadelphia Division Track Chart 1999   10/21/2011   10/21/2011   TRUE Lehigh Line   23.69 Tingley Road   Conrail Philadelphia Division Track Chart 1999   10/21/2011   10/21/2011   TRUE Lehigh Line   23.69 Tingley Road   Conrail Philadelphia Division Track Chart 1999   10/21/2011   10/21/2011   TRUE Lehigh Line   27.99 New Brunswick Ave   Conrail Philadelphia Division Track Chart 1999   10/21/2011   10/21/2011   TRUE Lehigh Line   27.49 New Brunswick Ave   Conrail Ph						,			FALSE
N. Jersey Coast Ln (So.)   37.19   Forman Avenue   G   NJTransit ETT 601: November 6, 2011   12/1/2011   FALSI   N. Jersey Coast Ln (So.)   37.25   Atlantic Avenue   G   NJTransit ETT 601: November 6, 2011   12/1/2011   FALSI   N. Jersey Coast Ln (So.)   37.31   New Jersey Avenue   G   NJTransit ETT 601: November 6, 2011   12/1/2011   FALSI   N. Jersey Coast Ln (So.)   37.49   Washington Avenue   G   NJTransit ETT 601: November 6, 2011   12/1/2011   FALSI   N. Jersey Coast Ln (So.)   37.83   Ocean House Rose/Route 35   G   NJTransit ETT 601: November 6, 2011   12/1/2011   FALSI   N. Jersey Coast Ln (So.)   39.03   Osborne Avenue   G   NJTransit ETT 601: November 6, 2011   12/1/2011   FALSI   N. Jersey Coast Ln (So.)   39.03   Osborne Avenue   G   NJTransit ETT 601: November 6, 2011   12/1/2011   TALSI   Norristown Line   28.2   Private Road   P   NJTransit ETT 601: April 3, 2010   10/19/2011   10/19/2011   TRUE   Norristown Line   38.1   Pedestrian   G   NJTransit ETT 501: April 3, 2010   10/19/2011   10/19/2011   TRUE   Norristown Line   57.3   Private   P   NJTransit ETT 501: April 3, 2010   10/19/2011   10/19/2011   TRUE   Lehigh Line   20.05   Rahway Ave   Cornail Philadelphia Division Track Chart 1999   10/21/2011   10/21/2011   TRUE   Lehigh Line   20.19   Private   P   Cornail Philadelphia Division Track Chart 1999   10/21/2011   10/21/2011   TRUE   Lehigh Line   22.44   Private   P   Cornail Philadelphia Division Track Chart 1999   10/21/2011   10/21/2011   TRUE   Lehigh Line   23.81   Iman Avenue   Cornail Philadelphia Division Track Chart 1999   10/21/2011   10/21/2011   TRUE   Lehigh Line   23.38   Iman Avenue   Cornail Philadelphia Division Track Chart 1999   10/21/2011   10/21/2011   TRUE   Lehigh Line   27.49   Cornail Philadelphia Division Track Chart 1999   10/21/2011   10/21/2011   TRUE   Lehigh Line   29.01   New Market Road   Cornail Philadelphia Division Track Chart 1999   10/21/2011   10/21/2011   TRUE   Lehigh Line   29.01   New Market Road   Cornail Philadelphia Division Track Chart 199						i			FALSE
N. Jersey Coast Ln (So.)   37.31   New Jersey Avenue   G   NJTransit ETT 601: November 6, 2011   12/1/2011   FALSI   N. Jersey Coast Ln (So.)   37.49   Washington Avenue   G   NJTransit ETT 601: November 6, 2011   12/1/2011   FALSI   N. Jersey Coast Ln (So.)   37.83   Ocean House Rose/Route 35   G   NJTransit ETT 601: November 6, 2011   12/1/2011   FALSI   N. Jersey Coast Ln (So.)   39.03   Osborne Avenue   G   NJTransit ETT 601: November 6, 2011   12/1/2011   FALSI   November 6, 2011   12/1/2011   FALSI   November 6, 2011   12/1/2011   FALSI   November 6, 2011   12/1/2011   TALSI   November 6, 2011   12/1/2011   TALSI   November 6, 2011   12/1/2011   TALSI   November 6, 2011   10/19/2011   10/19/2011   TALSI   TAL		37.19	Forman Avenue	G		NJTransit ETT 601: November 6, 2011	12/1/2011		FALSE
N. Jersey Coast Ln (So.)   37.49   Washington Avenue   G   NJTransit ETT 601: November 6, 2011   12/1/2011   FALSI   N. Jersey Coast Ln (So.)   37.83   Ocean House Rose/Route 35   G   NJTransit ETT 601: November 6, 2011   12/1/2011   FALSI   N. Jersey Coast Ln (So.)   39.03   Ocean House Rose/Route 35   G   NJTransit ETT 601: November 6, 2011   12/1/2011   FALSI   FALSI   N. Jersey Coast Ln (So.)   39.03   Ocean House Rose/Route 35   G   NJTransit ETT 601: November 6, 2011   12/1/2011   12/1/2011   FALSI   Morristown Line   28.2   Private Road   P   NJTransit ETT 501: April 3, 2010   10/19/2011   10/19/2011   TRUE   Morristown Line   38.1   Pedestrian   G   NJTransit ETT 501: April 3, 2010   10/19/2011   10/19/2011   TRUE   Lehigh Line   20.05   Rahway Ave   Conrail Philadelphia Division Track Chart 1999   10/21/2011   10/21/2011   TRUE   Lehigh Line   20.05   Rahway Ave   Conrail Philadelphia Division Track Chart 1999   10/21/2011   10/21/2011   TRUE   Lehigh Line   22.44   Private   P   Conrail Philadelphia Division Track Chart 1999   10/21/2011   10/21/2011   TRUE   Lehigh Line   23.69   Tingley Road   Conrail Philadelphia Division Track Chart 1999   10/21/2011   10/21/2011   TRUE   Lehigh Line   23.18   Inman Avenue   Conrail Philadelphia Division Track Chart 1999   10/21/2011   10/21/2011   TRUE   Lehigh Line   26.32   Front Street   Conrail Philadelphia Division Track Chart 1999   10/21/2011   10/21/2011   TRUE   Lehigh Line   27.43   Clinton Street   Conrail Philadelphia Division Track Chart 1999   10/21/2011   10/21/2011   TRUE   Lehigh Line   27.49   New Brunswick Ave   Conrail Philadelphia Division Track Chart 1999   10/21/2011   10/21/2011   TRUE   Lehigh Line   29.01   New Market Road   Conrail Philadelphia Division Track Chart 1999   10/21/2011   10/21/2011   TRUE   Lehigh Line   29.01   New Market Road   Conrail Philadelphia Division Track Chart 1999   10/21/2011   10/21/2011   TRUE   Lehigh Line   31.41   Cedar Ave   Conrail Philadelphia Division Track Chart 1999   10/21/2011   10/21/2011   TRU	N. Jersey Coast Ln (So.)	37.25	Atlantic Avenue	G		NJTransit ETT 601: November 6, 2011	12/1/2011		FALSE
N. Jersey Coast Ln (So.)   37.83   Ocean House Rose/Route 35   G   NJTransit ETT 601: November 6, 2011   12/1/2011   12/1/2011   FALSI   N. Jersey Coast Ln (So.)   39.03   Osborne Avenue   G   NJTransit ETT 601: November 6, 2011   12/1/2011   12/1/2011   TRUE   Norristown Line   28.2   Private Road   P   NJTransit ETT 501: April 3, 2010   10/19/2011   10/19/2011   TRUE   Norristown Line   38.1   Pedestrian   G   NJTransit ETT 501: April 3, 2010   10/19/2011   10/19/2011   TRUE   Norristown Line   57.3   Private   P   NJTransit ETT 501: April 3, 2010   10/19/2011   10/19/2011   TRUE   Lehigh Line   20.05   Rahway Ave   Conrail Philadelphia Division Track Chart 1999   10/21/2011   10/21/2011   TRUE   Lehigh Line   20.19   Private   P   Conrail Philadelphia Division Track Chart 1999   10/21/2011   10/21/2011   TRUE   Lehigh Line   22.44   Private   P   Conrail Philadelphia Division Track Chart 1999   10/21/2011   10/21/2011   TRUE   Lehigh Line   23.69   Tingley Road   Conrail Philadelphia Division Track Chart 1999   10/21/2011   10/21/2011   TRUE   Lehigh Line   23.89   Tingley Road   Conrail Philadelphia Division Track Chart 1999   10/21/2011   10/21/2011   TRUE   Lehigh Line   26.32   Front Street   Conrail Philadelphia Division Track Chart 1999   10/21/2011   10/21/2011   TRUE   Lehigh Line   27.43   Clinton Street   Conrail Philadelphia Division Track Chart 1999   10/21/2011   10/21/2011   TRUE   Lehigh Line   27.96   New Brunswick Ave   Conrail Philadelphia Division Track Chart 1999   10/21/2011   10/21/2011   TRUE   Lehigh Line   29.14   Prospect Ave   Conrail Philadelphia Division Track Chart 1999   10/21/2011   10/21/2011   TRUE   Lehigh Line   29.14   Prospect Ave   Conrail Philadelphia Division Track Chart 1999   10/21/2011   10/21/2011   TRUE   Lehigh Line   33.06   South Ave   Conrail Philadelphia Division Track Chart 1999   10/21/2011   10/21/2011   TRUE   Lehigh Line   33.41   Cedar Ave   Conrail Philadelphia Division Track Chart 1999   10/21/2011   10/21/2011   TRUE   Lehigh Line   33.42   Privat	N. Jersey Coast Ln (So.)	37.31	New Jersey Avenue	G		NJTransit ETT 601: November 6, 2011	12/1/2011		FALSE
N. Jersey Coast Ln (So.)   39.03   Osborne Avenue   G   NJTransit ETT 601: November 6, 2011   12/1/2011   12/1/2011   FALSI   Morristown Line   28.2   Private Road   P   NJTransit ETT 501: April 3, 2010   10/19/2011   10/19/2011   TRUE   Morristown Line   38.1   Pedestrian   G   NJTransit ETT 501: April 3, 2010   10/19/2011   10/19/2011   TRUE   Morristown Line   57.3   Private   P   NJTransit ETT 501: April 3, 2010   10/19/2011   10/19/2011   TRUE   Lehigh Line   20.05   Rahway Ave   Conrail Philadelphia Division Track Chart 1999   10/21/2011   10/21/2011   TRUE   Lehigh Line   20.19   Private   P   Conrail Philadelphia Division Track Chart 1999   10/21/2011   10/21/2011   TRUE   Lehigh Line   22.44   Private   P   Conrail Philadelphia Division Track Chart 1999   10/21/2011   10/21/2011   TRUE   Lehigh Line   23.69   Tingley Road   Conrail Philadelphia Division Track Chart 1999   10/21/2011   10/21/2011   TRUE   Lehigh Line   23.18   Inman Avenue   Conrail Philadelphia Division Track Chart 1999   10/21/2011   10/21/2011   TRUE   Lehigh Line   23.18   Inman Avenue   Conrail Philadelphia Division Track Chart 1999   10/21/2011   10/21/2011   TRUE   Lehigh Line   25.23   Front Street   Conrail Philadelphia Division Track Chart 1999   10/21/2011   10/21/2011   TRUE   Lehigh Line   27.43   Clinton Street   Conrail Philadelphia Division Track Chart 1999   10/21/2011   10/21/2011   TRUE   Lehigh Line   27.96   New Brunswick Ave   Conrail Philadelphia Division Track Chart 1999   10/21/2011   10/21/2011   TRUE   Lehigh Line   29.01   New Market Road   Conrail Philadelphia Division Track Chart 1999   10/21/2011   10/21/2011   TRUE   Lehigh Line   29.14   Prospect Ave   Conrail Philadelphia Division Track Chart 1999   10/21/2011   10/21/2011   TRUE   Lehigh Line   30.06   South Ave   Conrail Philadelphia Division Track Chart 1999   10/21/2011   10/21/2011   TRUE   Lehigh Line   34.36   Private   P   Conrail Philadelphia Division Track Chart 1999   10/21/2011   10/21/2011   TRUE   Lehigh Line   34.36   Private   P   Conr		37.49	Washington Avenue			NJTransit ETT 601: November 6, 2011			FALSE
Morristown Line   28.2   Private Road   P   NJTransit ETT 501: April 3, 2010   10/19/2011   10/19/2011   17RUE			·						FALSE
Morristown Line   38.1   Pedestrian   G   N.   Transit ETT 501: April 3, 2010   10/19/2011   10/19/2011   TRUE				G	_				FALSE
Morristown Line					Р				
Lehigh Line         20.05         Rahway Ave         Conrail Philadelphia Division Track Chart 1999         10/21/2011         10/21/2011         TRUE           Lehigh Line         20.19         Private         P         Conrail Philadelphia Division Track Chart 1999         10/21/2011         10/21/2011         TRUE           Lehigh Line         22.44         Private         P         Conrail Philadelphia Division Track Chart 1999         10/21/2011         10/21/2011         TRUE           Lehigh Line         23.69         Tingley Road         Conrail Philadelphia Division Track Chart 1999         10/21/2011         10/21/2011         TRUE           Lehigh Line         23.18         Imman Avenue         Conrail Philadelphia Division Track Chart 1999         10/21/2011         10/21/2011         TRUE           Lehigh Line         26.32         Front Street         Conrail Philadelphia Division Track Chart 1999         10/21/2011         10/21/2011         TRUE           Lehigh Line         27.43         Clinton Street         Conrail Philadelphia Division Track Chart 1999         10/21/2011         10/21/2011         TRUE           Lehigh Line         27.96         New Market Road         Conrail Philadelphia Division Track Chart 1999         10/21/2011         10/21/2011         TRUE           Lehigh Line         29.14				G	D				
Lehigh Line         20.19 Private         P Conrail Philadelphia Division Track Chart 1999         10/21/2011         10/21/2011         TRUE           Lehigh Line         22.44 Private         P Conrail Philadelphia Division Track Chart 1999         10/21/2011         10/21/2011         TRUE           Lehigh Line         23.69 Tingley Road         Conrail Philadelphia Division Track Chart 1999         10/21/2011         10/21/2011         TRUE           Lehigh Line         23.18 Ilman Avenue         Conrail Philadelphia Division Track Chart 1999         10/21/2011         10/21/2011         TRUE           Lehigh Line         26.32 Front Street         Conrail Philadelphia Division Track Chart 1999         10/21/2011         10/21/2011         TRUE           Lehigh Line         27.43 Clinton Street         Conrail Philadelphia Division Track Chart 1999         10/21/2011         10/21/2011         TRUE           Lehigh Line         27.96 New Brunswick Ave         Conrail Philadelphia Division Track Chart 1999         10/21/2011         10/21/2011         TRUE           Lehigh Line         29.01 New Market Road         Conrail Philadelphia Division Track Chart 1999         10/21/2011         10/21/2011         TRUE           Lehigh Line         29.14 Prospect Ave         Conrail Philadelphia Division Track Chart 1999         10/21/2011         10/21/2011         TRUE <t< td=""><td></td><td></td><td></td><td>1</td><td>P</td><td></td><td></td><td></td><td></td></t<>				1	P				
Lehigh Line         22.44         Private         P         Conrail Philadelphia Division Track Chart 1999         10/21/2011         10/21/2011         TRUE           Lehigh Line         23.69 Tingley Road         Conrail Philadelphia Division Track Chart 1999         10/21/2011         10/21/2011         TRUE           Lehigh Line         23.18 Imman Avenue         Conrail Philadelphia Division Track Chart 1999         10/21/2011         10/21/2011         TRUE           Lehigh Line         26.32 Front Street         Conrail Philadelphia Division Track Chart 1999         10/21/2011         10/21/2011         TRUE           Lehigh Line         27.43 Clinton Street         Conrail Philadelphia Division Track Chart 1999         10/21/2011         10/21/2011         TRUE           Lehigh Line         27.96 New Brunswick Ave         Conrail Philadelphia Division Track Chart 1999         10/21/2011         10/21/2011         TRUE           Lehigh Line         29.01 New Market Road         Conrail Philadelphia Division Track Chart 1999         10/21/2011         10/21/2011         TRUE           Lehigh Line         29.14 Prospect Ave         Conrail Philadelphia Division Track Chart 1999         10/21/2011         10/21/2011         TRUE           Lehigh Line         31.41 Cedar Ave         Conrail Philadelphia Division Track Chart 1999         10/21/2011         10/21/2011	•	-	•		D				
Lehigh Line         23.69         Tingley Road         Conrail Philadelphia Division Track Chart 1999         10/21/2011         10/21/2011         TRUE           Lehigh Line         23.18         Inman Avenue         Conrail Philadelphia Division Track Chart 1999         10/21/2011         10/21/2011         TRUE           Lehigh Line         26.32         Front Street         Conrail Philadelphia Division Track Chart 1999         10/21/2011         10/21/2011         TRUE           Lehigh Line         27.43         Clinton Street         Conrail Philadelphia Division Track Chart 1999         10/21/2011         10/21/2011         TRUE           Lehigh Line         27.90         New Brunswick Ave         Conrail Philadelphia Division Track Chart 1999         10/21/2011         10/21/2011         TRUE           Lehigh Line         29.01         New Market Road         Conrail Philadelphia Division Track Chart 1999         10/21/2011         10/21/2011         TRUE           Lehigh Line         29.14         Prospect Ave         Conrail Philadelphia Division Track Chart 1999         10/21/2011         10/21/2011         TRUE           Lehigh Line         31.41         Cedar Ave         Conrail Philadelphia Division Track Chart 1999         10/21/2011         10/21/2011         TRUE           Lehigh Line         34.36         Private									
Lehigh Line         23.18 Inman Avenue         Conrail Philadelphia Division Track Chart 1999         10/21/2011         10/21/2011         TRUE           Lehigh Line         26.32 Front Street         Conrail Philadelphia Division Track Chart 1999         10/21/2011         10/21/2011         TRUE           Lehigh Line         27.43 Clinton Street         Conrail Philadelphia Division Track Chart 1999         10/21/2011         10/21/2011         TRUE           Lehigh Line         27.96 New Brunswick Ave         Conrail Philadelphia Division Track Chart 1999         10/21/2011         10/21/2011         TRUE           Lehigh Line         29.01 New Market Road         Conrail Philadelphia Division Track Chart 1999         10/21/2011         10/21/2011         TRUE           Lehigh Line         29.14 Prospect Ave         Conrail Philadelphia Division Track Chart 1999         10/21/2011         10/21/2011         TRUE           Lehigh Line         31.41 Cedar Ave         Conrail Philadelphia Division Track Chart 1999         10/21/2011         10/21/2011         TRUE           Lehigh Line         34.36 Private         P Conrail Philadelphia Division Track Chart 1999         10/21/2011         10/21/2011         TRUE           Lehigh Line         35.12 Private         P Conrail Philadelphia Division Track Chart 1999         10/21/2011         10/21/2011         TRUE									TRUE
Lehigh Line         26.32 Front Street         Conrail Philadelphia Division Track Chart 1999         10/21/2011 10/21/2011 TRUE           Lehigh Line         27.43 Clinton Street         Conrail Philadelphia Division Track Chart 1999         10/21/2011 10/21/2011 TRUE           Lehigh Line         27.96 New Brunswick Ave         Conrail Philadelphia Division Track Chart 1999         10/21/2011 10/21/2011 TRUE           Lehigh Line         29.01 New Market Road         Conrail Philadelphia Division Track Chart 1999         10/21/2011 10/21/2011 TRUE           Lehigh Line         29.14 Prospect Ave         Conrail Philadelphia Division Track Chart 1999         10/21/2011 10/21/2011 TRUE           Lehigh Line         30.06 South Ave         Conrail Philadelphia Division Track Chart 1999         10/21/2011 10/21/2011 TRUE           Lehigh Line         31.41 Cedar Ave         Conrail Philadelphia Division Track Chart 1999         10/21/2011 10/21/2011 TRUE           Lehigh Line         34.36 Private         P Conrail Philadelphia Division Track Chart 1999         10/21/2011 10/21/2011 TRUE           Lehigh Line         35.12 Private         P Conrail Philadelphia Division Track Chart 1999         10/21/2011 10/21/2011 TRUE           Lehigh Line         37.03 13th Street         P Conrail Philadelphia Division Track Chart 1999         10/21/2011 10/25/2011 TRUE           Lehigh Line         39.48 Roycefield Road         NS Harrisburg Division Track Chart 2	•	-	0 /						TRUE
Lehigh Line         27.96         New Brunswick Ave         Conrail Philadelphia Division Track Chart 1999         10/21/2011         10/21/2011         TRUE           Lehigh Line         29.01         New Market Road         Conrail Philadelphia Division Track Chart 1999         10/21/2011         10/21/2011         TRUE           Lehigh Line         29.14         Prospect Ave         Conrail Philadelphia Division Track Chart 1999         10/21/2011         10/21/2011         TRUE           Lehigh Line         31.41         Cedar Ave         Conrail Philadelphia Division Track Chart 1999         10/21/2011         10/21/2011         TRUE           Lehigh Line         34.36         Private         P Conrail Philadelphia Division Track Chart 1999         10/21/2011         10/21/2011         TRUE           Lehigh Line         35.12         Private         P Conrail Philadelphia Division Track Chart 1999         10/21/2011         10/21/2011         TRUE           Lehigh Line         35.13         Private         P Conrail Philadelphia Division Track Chart 1999         10/21/2011         10/21/2011         TRUE           Lehigh Line         37.03         13th Street         P Conrail Philadelphia Division Track Chart 2008         10/25/2011         10/25/2011         TRUE           Lehigh Line         39.48         Roycefield Road         <						i			TRUE
Lehigh Line         29.01         New Market Road         Conrail Philadelphia Division Track Chart 1999         10/21/2011         10/21/2011         TRUE           Lehigh Line         29.14         Prospect Ave         Conrail Philadelphia Division Track Chart 1999         10/21/2011         10/21/2011         TRUE           Lehigh Line         30.06         South Ave         Conrail Philadelphia Division Track Chart 1999         10/21/2011         10/21/2011         TRUE           Lehigh Line         31.41         Cedar Ave         Conrail Philadelphia Division Track Chart 1999         10/21/2011         10/21/2011         TRUE           Lehigh Line         34.36         Private         P Conrail Philadelphia Division Track Chart 1999         10/21/2011         10/21/2011         TRUE           Lehigh Line         35.12         Private         P Conrail Philadelphia Division Track Chart 1999         10/21/2011         10/21/2011         TRUE           Lehigh Line         37.03         13th Street         P Conrail Philadelphia Division Track Chart 1999         10/21/2011         10/25/2011         TRUE           Lehigh Line         37.03         13th Street         NS Harrisburg Division Track Chart 2008         10/25/2011         10/25/2011         TRUE           Lehigh Line         39.79         Valley Rd         NS Harrisburg Di	Lehigh Line	27.43	Clinton Street			Conrail Philadelphia Division Track Chart 1999	10/21/2011	10/21/2011	TRUE
Lehigh Line         29.14 Prospect Ave         Conrail Philadelphia Division Track Chart 1999         10/21/2011 10/21/2011 TRUE           Lehigh Line         30.06 South Ave         Conrail Philadelphia Division Track Chart 1999         10/21/2011 10/21/2011 TRUE           Lehigh Line         31.41 Cedar Ave         Conrail Philadelphia Division Track Chart 1999         10/21/2011 10/21/2011 TRUE           Lehigh Line         34.36 Private         P Conrail Philadelphia Division Track Chart 1999         10/21/2011 10/21/2011 TRUE           Lehigh Line         35.12 Private         P Conrail Philadelphia Division Track Chart 1999         10/21/2011 10/21/2011 TRUE           Lehigh Line         37.03 13th Street         P Conrail Philadelphia Division Track Chart 2008         10/25/2011 10/25/2011 TRUE           Lehigh Line         39.48 Roycefield Road         NS Harrisburg Division Track Chart 2008         10/25/2011 10/25/2011 TRUE           Lehigh Line         39.79 Valley Rd         NS Harrisburg Division Track Chart 2008         10/25/2011 10/25/2011 TRUE           Lehigh Line         40.5 Auten Rd         NS Harrisburg Division Track Chart 2008         10/25/2011 10/25/2011 TRUE           Lehigh Line         41.35 Beekmans Ln         NS Harrisburg Division Track Chart 2008         10/25/2011 10/25/2011 TRUE           Lehigh Line         45.1 Stala Farm         P NS Harrisburg Division Track Chart 2008         10/25/2011 10/25/2011 TRUE<	Lehigh Line	27.96	New Brunswick Ave			Conrail Philadelphia Division Track Chart 1999	10/21/2011	10/21/2011	TRUE
Lehigh Line         30.06         South Ave         Conrail Philadelphia Division Track Chart 1999         10/21/2011         10/21/2011         TRUE           Lehigh Line         31.41         Cedar Ave         Conrail Philadelphia Division Track Chart 1999         10/21/2011         10/21/2011         TRUE           Lehigh Line         34.36         Private         P Conrail Philadelphia Division Track Chart 1999         10/21/2011         10/21/2011         TRUE           Lehigh Line         35.12         Private         P Conrail Philadelphia Division Track Chart 1999         10/21/2011         10/21/2011         TRUE           Lehigh Line         37.03         13th Street         NS Harrisburg Division Track Chart 2008         10/25/2011         10/25/2011         TRUE           Lehigh Line         39.48         Roycefield Road         NS Harrisburg Division Track Chart 2008         10/25/2011         10/25/2011         TRUE           Lehigh Line         39.79         Valley Rd         NS Harrisburg Division Track Chart 2008         10/25/2011         10/25/2011         TRUE           Lehigh Line         40.5         Auten Rd         NS Harrisburg Division Track Chart 2008         10/25/2011         10/25/2011         TRUE           Lehigh Line         41.35         Beekmans Ln         NS Harrisburg Division Track Chart 2008	Lehigh Line	29.01	New Market Road			Conrail Philadelphia Division Track Chart 1999	10/21/2011	10/21/2011	TRUE
Lehigh Line         31.41         Cedar Ave         Conrail Philadelphia Division Track Chart 1999         10/21/2011         10/21/2011         TRUE           Lehigh Line         34.36         Private         P         Conrail Philadelphia Division Track Chart 1999         10/21/2011         10/21/2011         TRUE           Lehigh Line         35.12         Private         P         Conrail Philadelphia Division Track Chart 1999         10/21/2011         10/21/2011         TRUE           Lehigh Line         37.03         13th Street         NS Harrisburg Division Track Chart 2008         10/25/2011         10/25/2011         TRUE           Lehigh Line         39.48         Roycefield Road         NS Harrisburg Division Track Chart 2008         10/25/2011         10/25/2011         TRUE           Lehigh Line         39.79         Valley Rd         NS Harrisburg Division Track Chart 2008         10/25/2011         10/25/2011         TRUE           Lehigh Line         40.5         Auten Rd         NS Harrisburg Division Track Chart 2008         10/25/2011         10/25/2011         10/25/2011         TRUE           Lehigh Line         41.35         Beekmans Ln         NS Harrisburg Division Track Chart 2008         10/25/2011         10/25/2011         10/25/2011         10/25/2011         10/25/2011         10/25/2011         <	•								TRUE
Lehigh Line         34.36 Private         P Conrail Philadelphia Division Track Chart 1999         10/21/2011 10/21/2011 TRUE           Lehigh Line         35.12 Private         P Conrail Philadelphia Division Track Chart 1999         10/21/2011 10/21/2011 TRUE           Lehigh Line         37.03 13th Street         NS Harrisburg Division Track Chart 2008         10/25/2011 10/25/2011 TRUE           Lehigh Line         39.48 Roycefield Road         NS Harrisburg Division Track Chart 2008         10/25/2011 10/25/2011 TRUE           Lehigh Line         39.79 Valley Rd         NS Harrisburg Division Track Chart 2008         10/25/2011 10/25/2011 TRUE           Lehigh Line         40.5 Auten Rd         NS Harrisburg Division Track Chart 2008         10/25/2011 10/25/2011 TRUE           Lehigh Line         41.35 Beekmans Ln         NS Harrisburg Division Track Chart 2008         10/25/2011 10/25/2011 TRUE           Lehigh Line         45.1 Stala Farm         P NS Harrisburg Division Track Chart 2008         10/25/2011 10/25/2011 TRUE				1					TRUE
Lehigh Line         35.12         Private         P         Conrail Philadelphia Division Track Chart 1999         10/21/2011         10/21/2011         TRUE           Lehigh Line         37.03         13th Street         NS Harrisburg Division Track Chart 2008         10/25/2011         10/25/2011         TRUE           Lehigh Line         39.48         Roycefield Road         NS Harrisburg Division Track Chart 2008         10/25/2011         10/25/2011         TRUE           Lehigh Line         39.79         Valley Rd         NS Harrisburg Division Track Chart 2008         10/25/2011         10/25/2011         TRUE           Lehigh Line         40.5         Auten Rd         NS Harrisburg Division Track Chart 2008         10/25/2011         10/25/2011         TRUE           Lehigh Line         41.35         Beekmans Ln         NS Harrisburg Division Track Chart 2008         10/25/2011         10/25/2011         TRUE           Lehigh Line         45.1         Stala Farm         P         NS Harrisburg Division Track Chart 2008         10/25/2011         10/25/2011         TRUE				1	<u> </u>				TRUE
Lehigh Line       37.03 13th Street       NS Harrisburg Division Track Chart 2008       10/25/2011 10/25/2011 TRUE         Lehigh Line       39.48 Roycefield Road       NS Harrisburg Division Track Chart 2008       10/25/2011 10/25/2011 TRUE         Lehigh Line       39.79 Valley Rd       NS Harrisburg Division Track Chart 2008       10/25/2011 10/25/2011 TRUE         Lehigh Line       40.5 Auten Rd       NS Harrisburg Division Track Chart 2008       10/25/2011 10/25/2011 TRUE         Lehigh Line       41.35 Beekmans Ln       NS Harrisburg Division Track Chart 2008       10/25/2011 10/25/2011 TRUE         Lehigh Line       45.1 Stala Farm       P NS Harrisburg Division Track Chart 2008       10/25/2011 10/25/2011 TRUE	•			<del>                                     </del>					TRUE
Lehigh Line     39.48 Roycefield Road     NS Harrisburg Division Track Chart 2008     10/25/2011     10/25/2011     TRUE       Lehigh Line     39.79 Valley Rd     NS Harrisburg Division Track Chart 2008     10/25/2011     10/25/2011     TRUE       Lehigh Line     40.5 Auten Rd     NS Harrisburg Division Track Chart 2008     10/25/2011     10/25/2011     TRUE       Lehigh Line     41.35 Beekmans Ln     NS Harrisburg Division Track Chart 2008     10/25/2011     10/25/2011     TRUE       Lehigh Line     45.1 Stala Farm     P     NS Harrisburg Division Track Chart 2008     10/25/2011     10/25/2011     TRUE		-		<u> </u>	Р				TRUE
Lehigh Line         39.79         Valley Rd         NS Harrisburg Division Track Chart 2008         10/25/2011         10/25/2011         TRUE           Lehigh Line         40.5         Auten Rd         NS Harrisburg Division Track Chart 2008         10/25/2011         10/25/2011         TRUE           Lehigh Line         41.35         Beekmans Ln         NS Harrisburg Division Track Chart 2008         10/25/2011         10/25/2011         TRUE           Lehigh Line         45.1         Stala Farm         P         NS Harrisburg Division Track Chart 2008         10/25/2011         10/25/2011         TRUE				1	-	-			TRUE
Lehigh Line         40.5         Auten Rd         NS Harrisburg Division Track Chart 2008         10/25/2011         10/25/2011         TRUE           Lehigh Line         41.35         Beekmans Ln         NS Harrisburg Division Track Chart 2008         10/25/2011         10/25/2011         TRUE           Lehigh Line         45.1         Stala Farm         P         NS Harrisburg Division Track Chart 2008         10/25/2011         10/25/2011         TRUE				1	-				
Lehigh Line         41.35 Beekmans Ln         NS Harrisburg Division Track Chart 2008         10/25/2011 10/25/2011         TRUE           Lehigh Line         45.1 Stala Farm         P         NS Harrisburg Division Track Chart 2008         10/25/2011 10/25/2011         10/25/2011 TRUE		-	,	1	-				
Lehigh Line         45.1 Stala Farm         P         NS Harrisburg Division Track Chart 2008         10/25/2011         10/25/2011         TRUE	•			+					
	•			1	P	-			
HENRICHNE I 45 /ATTEMPT KOAO I I INN HARRICOURT DIWIGION TRACK COSET JOHN I 107/57/03/11/10/35/3041 F. TOLIC	Lehigh Line			<del>                                     </del>	ľ	NS Harrisburg Division Track Chart 2008			TRUE

			Control				Creation	
Line Name	MP	Cross Street Name	Туре	Private	Source	Date_Modified	Date	Edited
Lehigh Line		Main St	,,,		NS Harrisburg Division Track Chart 2008		10/25/2011	TRUE
Lehigh Line		Rockafellows Mills Rd			NS Harrisburg Division Track Chart 2008	10/25/2011	10/25/2011	TRUE
Lehigh Line		Private		P	NS Harrisburg Division Track Chart 2008		10/25/2011	TRUE
Lehigh Line		Stanton Station Rd			NS Harrisburg Division Track Chart 2008		10/25/2011	TRUE
Lehigh Line	_	Kiceniuk Rd		_	NS Harrisburg Division Track Chart 2008		10/25/2011	TRUE
Lehigh Line		Private		Р	NS Harrisburg Division Track Chart 2008		10/25/2011	TRUE
Lehigh Line		Hamden Rd Landsdown Rd			NS Harrisburg Division Track Chart 2008		10/25/2011	TRUE
Lehigh Line Lehigh Line		Route 137			NS Harrisburg Division Track Chart 2008  NS Harrisburg Division Track Chart 2008		10/25/2011	TRUE TRUE
Lehigh Line		Perryville Rd			NS Harrisburg Division Track Chart 2008		10/25/2011	TRUE
Lehigh Line		Private		Р	NS Harrisburg Division Track Chart 2008		10/25/2011	TRUE
Lehigh Line	_	Still Valley Road			NS Harrisburg Division Track Chart 2008		10/25/2011	TRUE
National Docks Secondary	3.27	Chapel Ave			Conrail Philadelphia Division Track Chart 1999	10/25/2011	10/25/2011	TRUE
Amboy Secondary	3.62	Cheesequake			Conrail Philadelphia Division Track Chart 1999	10/26/2011	10/26/2011	TRUE
Amboy Secondary	5.12	Browns Hill			Conrail Philadelphia Division Track Chart 1999	10/26/2011	10/26/2011	TRUE
Amboy Secondary		Matawan Rd			Conrail Philadelphia Division Track Chart 1999		10/26/2011	TRUE
Amboy Secondary		Bloomfield			Conrail Philadelphia Division Track Chart 1999		10/26/2011	TRUE
Amboy Secondary		Main St			Conrail Philadelphia Division Track Chart 1999		10/26/2011	TRUE
Amboy Secondary		Vilets Lane			Conrail Philadelphia Division Track Chart 1999		10/26/2011	TRUE
Amboy Secondary		Snowhill Road Private	+	P	Conrail Philadelphia Division Track Chart 1999		10/26/2011	TRUE
Amboy Secondary Amboy Secondary	_	Private Private	1	P	Conrail Philadelphia Division Track Chart 1999 Conrail Philadelphia Division Track Chart 1999		10/26/2011	TRUE TRUE
Washington Secondary		Airport Rd	1	ľ –	NS Harrisburg Division Track Chart 1999		2/9/2012	TRUE
Washington Secondary		Hazen Rd	1		NS Harrisburg Division Track Chart 2008		2/9/2012	TRUE
Washington Secondary		Blav Rd			NS Harrisburg Division Track Chart 2008		2/9/2012	TRUE
Washington Secondary		Thomas Rd			NS Harrisburg Division Track Chart 2008		2/9/2012	TRUE
Washington Secondary	66.95	Railroad Ave			NS Harrisburg Division Track Chart 2008	2/9/2012	2/9/2012	TRUE
Washington Secondary	67.26	Broad St			NS Harrisburg Division Track Chart 2008	2/9/2012	2/9/2012	TRUE
Washington Secondary	67.69	Lincoln Ave			NS Harrisburg Division Track Chart 2008	2/9/2012	2/9/2012	TRUE
Washington Secondary		Mill Pond Rd			NS Harrisburg Division Track Chart 2008		2/9/2012	TRUE
Washington Secondary		Mineral Spg Rd			NS Harrisburg Division Track Chart 2008		2/9/2012	TRUE
Washington Secondary		Baylors Xing			NS Harrisburg Division Track Chart 2008		2/9/2012	TRUE
Washington Secondary		Broadway			NS Harrisburg Division Track Chart 2008		2/9/2012	TRUE
Washington Secondary Washington Secondary		Private Xing Private Xing			NS Harrisburg Division Track Chart 2008  NS Harrisburg Division Track Chart 2008		2/9/2012 2/9/2012	TRUE
Washington Secondary		Private Xing			NS Harrisburg Division Track Chart 2008		2/9/2012	TRUE
Washington Secondary		Scot Mt Rd			NS Harrisburg Division Track Chart 2008		2/9/2012	TRUE
Washington Secondary		Warren St			NS Harrisburg Division Track Chart 2008		2/9/2012	TRUE
Washington Secondary		Strykers Rd			NS Harrisburg Division Track Chart 2008		2/9/2012	TRUE
Washington Secondary		Hensfoot Rd			NS Harrisburg Division Track Chart 2008		2/9/2012	TRUE
Washington Secondary	78.91	Roseberry Ave			NS Harrisburg Division Track Chart 2008	2/9/2012	2/9/2012	TRUE
Portland Secondary	0.54	Union Square			NS Harrisburg Division Track Chart 2008	2/9/2012	2/9/2012	TRUE
Portland Secondary	1.54	JT Baker Chemical			NS Harrisburg Division Track Chart 2008		2/9/2012	TRUE
Portland Secondary		Private Xing			NS Harrisburg Division Track Chart 2008		2/9/2012	TRUE
Portland Secondary		Harmony St			NS Harrisburg Division Track Chart 2008		2/9/2012	TRUE
Portland Secondary		Water Co			NS Harrisburg Division Track Chart 2008		2/9/2012	TRUE
Portland Secondary River Line		Harmony Terr			NS Harrisburg Division Track Chart 2008		2/9/2012	TRUE
Northern Branch		St. Paul's Saint Paul Avenue		-	Conrail Philadelphia Division Track Chart 1999 Extrapolated from GIS		2/15/2012 02/16/2012	TRUE
Port Reading Secondary		Bakelite Rd			Conrail Philadelphia Division Track Chart 1999		10/27/2011	TRUE
Port Reading Secondary		Private		Р	Conrail Philadelphia Division Track Chart 1999		10/27/2011	TRUE
Port Reading Secondary		Washington Ave			Conrail Philadelphia Division Track Chart 1999		10/27/2011	TRUE
Port Reading Secondary		New Brunswick Ave			Conrail Philadelphia Division Track Chart 1999		10/27/2011	TRUE
Port Reading Secondary		South Clinton Ave			Conrail Philadelphia Division Track Chart 1999		10/27/2011	TRUE
Port Reading Secondary		Helen St			Conrail Philadelphia Division Track Chart 1999	10/27/2011	10/27/2011	TRUE
Port Reading Secondary	6.89	South Ave			Conrail Philadelphia Division Track Chart 1999		10/27/2011	TRUE
Port Reading Secondary	7.36	Talmadge Rd			Conrail Philadelphia Division Track Chart 1999		10/27/2011	TRUE
Port Reading Secondary		Private		Р	Conrail Philadelphia Division Track Chart 1999		10/27/2011	TRUE
Port Reading Secondary		Private	1	Р	Conrail Philadelphia Division Track Chart 1999		10/27/2011	TRUE
Port Reading Secondary	_	St George			Conrail Philadelphia Division Track Chart 1999		10/27/2011	TRUE
Port Reading Secondary		Rahway Ave			Conrail Philadelphia Division Track Chart 1999		10/27/2011	TRUE
Port Reading Secondary Southern Secondary	15.71	West Bergen Pl	+	<del>                                     </del>	Conrail Philadelphia Division Track Chart 1999 Conrail Philadelphia Division Track Chart 1999		10/27/2011	TRUE
Southern Secondary		Newman Springs Rd	1	<del>                                     </del>	Conrail Philadelphia Division Track Chart 1999  Conrail Philadelphia Division Track Chart 1999		10/27/2011	TRUE
Southern Secondary		Patterson Ave	1		Conrail Philadelphia Division Track Chart 1999  Conrail Philadelphia Division Track Chart 1999		10/27/2011	TRUE
Southern Secondary		Sycamore Ave			Conrail Philadelphia Division Track Chart 1999		10/27/2011	TRUE
Southern Secondary		Lewis Ave	1		Conrail Philadelphia Division Track Chart 1999		10/27/2011	TRUE
Southern Secondary		Hope Rd			Conrail Philadelphia Division Track Chart 1999		10/27/2011	TRUE
Southern Secondary		Pinebrook Rd			Conrail Philadelphia Division Track Chart 1999		10/27/2011	TRUE
Southern Secondary	43.26	Wayside Rd			Conrail Philadelphia Division Track Chart 1999		10/27/2011	TRUE
Southern Secondary	_	Hamilton Rd			Conrail Philadelphia Division Track Chart 1999		10/27/2011	TRUE
Southern Secondary		Asbury Rd			Conrail Philadelphia Division Track Chart 1999		10/27/2011	TRUE
Southern Secondary		Megill Rd			Conrail Philadelphia Division Track Chart 1999		10/27/2011	TRUE
Southern Secondary	49.5	Private		P	Conrail Philadelphia Division Track Chart 1999	10/27/2011	10/27/2011	TRUE

## **Grade Crossings**

			Control				Creation	
Line_Name	MP	Cross_Street_Name	Туре	Private	Source	Date_Modified	Date	Edited
Southern Secondary		Main St			Conrail Philadelphia Division Track Chart 1999		10/27/2011	TRUE
Southern Secondary		Central Ave			Conrail Philadelphia Division Track Chart 1999		10/27/2011	TRUE
Southern Secondary		Marl Rd			Conrail Philadelphia Division Track Chart 1999		10/27/2011	TRUE
Southern Secondary		Route 524			Conrail Philadelphia Division Track Chart 1999		10/27/2011	TRUE
Southern Secondary Southern Secondary		Maxim Rd Victory Rd			Conrail Philadelphia Division Track Chart 1999 Conrail Philadelphia Division Track Chart 1999		10/27/2011	TRUE
Southern Secondary	1	Oak Glen Rd			Conrail Philadelphia Division Track Chart 1999		10/27/2011	TRUE
Southern Secondary		Lanes Mill			Conrail Philadelphia Division Track Chart 1999		10/27/2011	TRUE
Southern Secondary		Alexander Av			Conrail Philadelphia Division Track Chart 1999		10/27/2011	TRUE
Southern Secondary		Squankum Rd			Conrail Philadelphia Division Track Chart 1999	10/27/2011	10/27/2011	TRUE
Southern Secondary		County Line Rd			Conrail Philadelphia Division Track Chart 1999		10/27/2011	TRUE
Southern Secondary	57.65	Seventh St			Conrail Philadelphia Division Track Chart 1999	10/27/2011	10/27/2011	TRUE
Southern Secondary	57.9	Fourth St			Conrail Philadelphia Division Track Chart 1999	10/27/2011	10/27/2011	TRUE
Southern Secondary	58.06	Second St			Conrail Philadelphia Division Track Chart 1999	10/27/2011	10/27/2011	TRUE
Southern Secondary	58.24	Main St			Conrail Philadelphia Division Track Chart 1999		10/27/2011	TRUE
Southern Secondary	58.9	Route 9			Conrail Philadelphia Division Track Chart 1999		10/27/2011	TRUE
Southern Secondary		James St			Conrail Philadelphia Division Track Chart 1999		10/27/2011	TRUE
Southern Secondary		Cross St			Conrail Philadelphia Division Track Chart 1999		10/27/2011	TRUE
Southern Secondary	1	Toms River Rd			Conrail Philadelphia Division Track Chart 1999		10/27/2011	TRUE
Southern Secondary		Private		Р	Conrail Philadelphia Division Track Chart 1999		10/27/2011	TRUE
Southern Secondary	1	Private	-	Р	Conrail Philadelphia Division Track Chart 1999		10/27/2011	TRUE
Southern Secondary		County Rd	-	-	Conrail Philadelphia Division Track Chart 1999		10/27/2011	TRUE
West Trenton Line		Sunnymead Rd	-	-	CSX Albany Division ETT #6: October 15, 2010 CSX Albany Division ETT #6: October 15, 2010		11/10/2011 11/10/2011	TRUE
West Trenton Line West Trenton Line		Route 601 Blawenburg Rd		-	CSX Albany Division ETT #6: October 15, 2010		11/10/2011	TRUE TRUE
West Trenton Line	1	Hollow Rd			CSX Albany Division ETT #6. October 15, 2010		11/10/2011	TRUE
West Trenton Line		Spring Hill Rd			CSX Albany Division ETT #6: October 15, 2010		11/10/2011	TRUE
West Trenton Line		Province Line Rd			CSX Albany Division ETT #6: October 15, 2010		11/10/2011	TRUE
West Trenton Line		Louellen Ave			CSX Albany Division ETT #6: October 15, 2010		11/10/2011	TRUE
West Trenton Line	1	Private		Р	CSX Albany Division ETT #6: October 15, 2010		11/10/2011	TRUE
Waterfront Connection								
(Reverse Kearny)	0.1	Point No Point Rd		Р	NJTransit ETT 601: November 6, 2011	11/14/2011	11/14/2011	TRUE
Center Street Branch		5th St		Ĺ	Conrail Philadelphia Division Track Chart 1999	11/14/2011	11/14/2011	TRUE
Center Street Branch		4th St			Conrail Philadelphia Division Track Chart 1999		11/14/2011	TRUE
Center Street Branch		3rd St			Conrail Philadelphia Division Track Chart 1999		11/14/2011	TRUE
Center Street Branch	0.09	1st St			Conrail Philadelphia Division Track Chart 1999	11/14/2011	11/14/2011	TRUE
Bloodgood Industrial	0.46	Raritan Rd			Conrail Philadelphia Division Track Chart 1999	11/14/2011	11/14/2011	TRUE
Orange Branch	8.6	Highland Ave			Conrail Philadelphia Division Track Chart 1999	11/14/2011	11/14/2011	TRUE
Orange Branch	9.37	Franklin Ave			Conrail Philadelphia Division Track Chart 1999	11/14/2011	11/14/2011	TRUE
Orange Branch	9.46	Belmont Ave			Conrail Philadelphia Division Track Chart 1999	11/14/2011	11/14/2011	TRUE
Orange Branch		Bloomfield Ave			Conrail Philadelphia Division Track Chart 1999		11/14/2011	TRUE
Sayreville Secondary	+	Washington Rd			Conrail Philadelphia Division Track Chart 1999		11/14/2011	TRUE
Sayreville Secondary		Jernee Mill		ļ	Conrail Philadelphia Division Track Chart 1999		11/14/2011	TRUE
Sayreville Secondary		Whitehead Av			Conrail Philadelphia Division Track Chart 1999		11/14/2011	TRUE
Sayreville Secondary		Willet Ave			Conrail Philadelphia Division Track Chart 1999		11/14/2011	TRUE
Sayreville Secondary		Harts Ln		ļ	Conrail Philadelphia Division Track Chart 1999		11/14/2011	TRUE
Sayreville Secondary		Violet Ter			Conrail Philadelphia Division Track Chart 1999		11/14/2011	TRUE
Sayreville Secondary		Washington Ave	-	-	Conrail Philadelphia Division Track Chart 1999 CSX Albany Division ETT #6: October 15, 2010		11/14/2011 11/14/2011	TRUE
River Line River Line		69th St Bergen Tpk	+	1	CSX Albany Division ETT #6: October 15, 2010 CSX Albany Division ETT #6: October 15, 2010		11/14/2011	TRUE
River Line		Mt Vernon St		-	CSX Albany Division ETT #6: October 15, 2010		11/14/2011	TRUE
River Line		Ft Lee Rd			CSX Albany Division ETT #6: October 15, 2010		11/14/2011	TRUE
River Line		New Bridge Rd			CSX Albany Division ETT #6: October 15, 2010		11/14/2011	TRUE
River Line		Clinton Ave			CSX Albany Division ETT #6: October 15, 2010		11/14/2011	TRUE
River Line		Main St			CSX Albany Division ETT #6: October 15, 2010		11/14/2011	TRUE
River Line		Church St			CSX Albany Division ETT #6: October 15, 2010	11/14/2011	11/14/2011	TRUE
River Line	12.2	Central Ave			CSX Albany Division ETT #6: October 15, 2010		11/14/2011	TRUE
River Line	12.5	Columbia Ave			CSX Albany Division ETT #6: October 15, 2010		11/14/2011	TRUE
River Line		Madison Ave			CSX Albany Division ETT #6: October 15, 2010		11/14/2011	TRUE
River Line		New Milford Ave			CSX Albany Division ETT #6: October 15, 2010		11/14/2011	TRUE
River Line		Haworth Ave			CSX Albany Division ETT #6: October 15, 2010		11/14/2011	TRUE
River Line		Durie Ave		1	CSX Albany Division ETT #6: October 15, 2010		11/14/2011	TRUE
River Line		Old Hook Rd	_	1	CSX Albany Division ETT #6: October 15, 2010		11/14/2011	TRUE
River Line		LaRoche Ave		1	CSX Albany Division ETT #6: October 15, 2010		11/14/2011	TRUE
River Line		Harriot Ave	_	<u> </u>	CSX Albany Division ETT #6: October 15, 2010		11/14/2011	TRUE
River Line		Lafayette Ave	-	1	CSX Albany Division ETT #6: October 15, 2010		11/14/2011	TRUE
River Line		Blanche Ave	-	1	CSX Albany Division ETT #6: October 15, 2010		11/14/2011	TRUE
River Line		Broadway Clinton Avo	-	-	CSX Albany Division ETT #6: October 15, 2010		11/14/2011	TRUE
River Line Gladstone Line		Clinton Ave East Pedestrian	G	1	CSX Albany Division ETT #6: October 15, 2010 NJTransit ETT 601: November 6, 2011		11/14/2011 12/1/2011	TRUE
Gladstone Line		West Pedestrian	G	1	NJTransit ETT 601: November 6, 2011  NJTransit ETT 601: November 6, 2011		12/1/2011	TRUE
I GIOGOSTOTIC LITTE	31./		-	<b></b>				TRUE
	22.0	I Pedestrian			INITransit FTT 601: November 6, 2011	17/1/7011		
Montclair-Boonton Line Bergen County Line		Pedestrian Upper Hack Private			NJTransit ETT 601: November 6, 2011 NJTransit ETT 601: November 6, 2011	12/1/2011 12/2/2011	12/1/2011	TRUE

## **Grade Crossings**

Line_Name	MP	Cross_Street_Name	Control Type	Private	Source	Date_Modified	Creation Date	Edited
Main Line	17.7	Pedestrian	F		NJTransit ETT 601: November 6, 2011	12/2/2011	12/2/2011	TRUE
N. Jersey Coast Ln (So.)	8.6	Hazlet Ave	G		NJTransit ETT 601: November 6, 2011	12/1/2011	12/1/2011	TRUE
N. Jersey Coast Ln (So.)	24.55	Pedestrian	F		NJTransit ETT 601: November 6, 2011		12/1/2011	TRUE
N. Jersey Coast Ln (So.)	_	Monmouth Ave	F		NJTransit ETT 601: November 6, 2011	12/1/2011	, , -	TRUE
Avenue "A" Run Track		West Fifth St			Conrail Philadelphia Division Track Chart 1999		2/9/2012	TRUE
Avenue "A" Run Track		Private Xing			Conrail Philadelphia Division Track Chart 1999		2/9/2012	TRUE
Avenue "A" Run Track		Private Xing			Conrail Philadelphia Division Track Chart 1999	_	2/9/2012	TRUE
Bay Shore Industrial		Doremus Ave	-		Conrail Philadelphia Division Track Chart 1999 Conrail Philadelphia Division Track Chart 1999		2/9/2012	TRUE
Bay Shore Industrial Bay Shore Industrial		Private Xing Private Xing	-		Conrail Philadelphia Division Track Chart 1999  Conrail Philadelphia Division Track Chart 1999		2/9/2012 2/9/2012	TRUE
Bay Shore Industrial		Private Xing	_		Conrail Philadelphia Division Track Chart 1999	_	2/9/2012	TRUE
Bay Shore Industrial		Wilson Ave			Conrail Philadelphia Division Track Chart 1999		2/9/2012	TRUE
Bay Shore Industrial		Private Xing			Conrail Philadelphia Division Track Chart 1999	_	2/9/2012	TRUE
Bayway Industrial Track		Bayway Ave			Conrail Philadelphia Division Track Chart 1999	_	2/9/2012	TRUE
Bayway Industrial Track		S. Front Ave			Conrail Philadelphia Division Track Chart 1999		2/9/2012	TRUE
Bayway Industrial Track		S. Front St			Conrail Philadelphia Division Track Chart 1999		2/9/2012	TRUE
Bayway Industrial Track		S. Front St			Conrail Philadelphia Division Track Chart 1999		2/9/2012	TRUE
Bonhamtown Industrial		US-1			Conrail Philadelphia Division Track Chart 1999		2/9/2012	TRUE
Bonhamtown Industrial	1.7	Woodbridge Ave			Conrail Philadelphia Division Track Chart 1999		2/9/2012	TRUE
Bonhamtown Industrial	2.2	Private Xing			Conrail Philadelphia Division Track Chart 1999	2/9/2012	2/9/2012	TRUE
Bonhamtown Industrial	2.5	Fieldcrest A			Conrail Philadelphia Division Track Chart 1999	2/9/2012	2/9/2012	TRUE
Bonhamtown Industrial		High St			Conrail Philadelphia Division Track Chart 1999		2/9/2012	TRUE
Carteret Branch	0.9	Dump Rd			Conrail Philadelphia Division Track Chart 1999	2/9/2012	2/9/2012	TRUE
Central District Branch	0.12	York St			Conrail Philadelphia Division Track Chart 1999	_	2/9/2012	TRUE
Central District Branch	0.87	Fairmount Ave			Conrail Philadelphia Division Track Chart 1999	2/9/2012	2/9/2012	TRUE
Central District Branch	0.97	Woodruff Lane			Conrail Philadelphia Division Track Chart 1999	2/9/2012	2/9/2012	TRUE
Freehold Secondary	_	Gatzmer Ave			Conrail Philadelphia Division Track Chart 1999		2/9/2012	TRUE
Freehold Secondary		Church St			Conrail Philadelphia Division Track Chart 1999		2/9/2012	TRUE
Freehold Secondary		Bucklew Ave			Conrail Philadelphia Division Track Chart 1999		2/9/2012	TRUE
Freehold Secondary		Hoffman Ave			Conrail Philadelphia Division Track Chart 1999		2/9/2012	TRUE
Freehold Secondary		Plerines Rd			Conrail Philadelphia Division Track Chart 1999		2/9/2012	TRUE
Freehold Secondary		Private Xing			Conrail Philadelphia Division Track Chart 1999	_	2/9/2012	TRUE
Freehold Secondary		Augusta St			Conrail Philadelphia Division Track Chart 1999		2/9/2012	TRUE
Freehold Secondary		Tracy Station			Conrail Philadelphia Division Track Chart 1999		2/9/2012	TRUE
Freehold Secondary		Sooden St			Conrail Philadelphia Division Track Chart 1999		2/9/2012	TRUE
Freehold Secondary Freehold Secondary		Mt Venn Ave High Bridge Rd			Conrail Philadelphia Division Track Chart 1999 Conrail Philadelphia Division Track Chart 1999	_	2/9/2012 2/9/2012	TRUE
Freehold Secondary		Main St	+		Conrail Philadelphia Division Track Chart 1999	_	2/9/2012	TRUE
Freehold Secondary		Fennet Rd			Conrail Philadelphia Division Track Chart 1999	_	2/9/2012	TRUE
Freehold Secondary		Private Xing			Conrail Philadelphia Division Track Chart 1999		2/9/2012	TRUE
Freehold Secondary		Private Xing			Conrail Philadelphia Division Track Chart 1999		2/9/2012	TRUE
Freehold Secondary		Private Xing			Conrail Philadelphia Division Track Chart 1999		2/9/2012	TRUE
Freehold Secondary		Private Xing			Conrail Philadelphia Division Track Chart 1999		2/9/2012	TRUE
Freehold Secondary		Bowne Ave			Conrail Philadelphia Division Track Chart 1999		2/9/2012	TRUE
Freehold Secondary	16.94	Monmouth Ave			Conrail Philadelphia Division Track Chart 1999	2/9/2012	2/9/2012	TRUE
Freehold Secondary	17.15	Broad St			Conrail Philadelphia Division Track Chart 1999	2/9/2012	2/9/2012	TRUE
Freehold Secondary	17.27	Main/Hrckmr			Conrail Philadelphia Division Track Chart 1999	2/9/2012	2/9/2012	TRUE
Freehold Secondary	17.36	South St			Conrail Philadelphia Division Track Chart 1999	2/9/2012	2/9/2012	TRUE
Freehold Secondary	17.48	Hudson St			Conrail Philadelphia Division Track Chart 1999		2/9/2012	TRUE
Freehold Secondary	18.09	Private Xing			Conrail Philadelphia Division Track Chart 1999	2/9/2012	2/9/2012	TRUE
Freehold Secondary		Private Xing			Conrail Philadelphia Division Track Chart 1999	_	2/9/2012	TRUE
Freehold Secondary	_	Halls Mills			Conrail Philadelphia Division Track Chart 1999		2/9/2012	TRUE
Freehold Secondary		Private Xing			Conrail Philadelphia Division Track Chart 1999		2/9/2012	TRUE
Freehold Secondary	_	Private Xing			Conrail Philadelphia Division Track Chart 1999		2/9/2012	TRUE
Freehold Secondary		Howell Rd			Conrail Philadelphia Division Track Chart 1999		2/9/2012	TRUE
Freehold Secondary		Fairfield Rd			Conrail Philadelphia Division Track Chart 1999	_	2/9/2012	TRUE
Freehold Secondary	_	Private Xing		1	Conrail Philadelphia Division Track Chart 1999	_	2/9/2012	TRUE
Freehold Secondary		Private Xing		<del>                                     </del>	Conrail Philadelphia Division Track Chart 1999		2/9/2012	TRUE
Freehold Secondary	_	Rt 524		<del>                                     </del>	Conrail Philadelphia Division Track Chart 1999		2/9/2012	TRUE
Freehold Secondary Hightstown Industrial		Southard Ave Crnbry-Union	+	1	Conrail Philadelphia Division Track Chart 1999 Conrail Philadelphia Division Track Chart 1999	_	2/9/2012 2/9/2012	TRUE
Hightstown Industrial		Prspct Plns		<del>                                     </del>	Conrail Philadelphia Division Track Chart 1999  Conrail Philadelphia Division Track Chart 1999	_	2/9/2012	TRUE
Hightstown Industrial		Ind Pk Rd		<del>                                     </del>	Conrail Philadelphia Division Track Chart 1999  Conrail Philadelphia Division Track Chart 1999	_	2/9/2012	TRUE
Hightstown Industrial		Applegarth Rd			Conrail Philadelphia Division Track Chart 1999  Conrail Philadelphia Division Track Chart 1999	_	2/9/2012	TRUE
Hightstown Industrial		Forsgate Dr		1	Conrail Philadelphia Division Track Chart 1999  Conrail Philadelphia Division Track Chart 1999		2/9/2012	TRUE
Irvington Industrial		Private Xing			Conrail Philadelphia Division Track Chart 1999  Conrail Philadelphia Division Track Chart 1999	_	2/9/2012	TRUE
Irvington Industrial		Hillside Rea		<del> </del>	Conrail Philadelphia Division Track Chart 1999		2/9/2012	TRUE
Irvington Industrial	_	Hillside Ave			Conrail Philadelphia Division Track Chart 1999		2/9/2012	TRUE
Irvington Industrial		Chestnut Ave		1	Conrail Philadelphia Division Track Chart 1999		2/9/2012	TRUE
Irvington Industrial		Paine-Winans			Conrail Philadelphia Division Track Chart 1999		2/9/2012	TRUE
Irvington Industrial	_	Chancellor Ave		1	Conrail Philadelphia Division Track Chart 1999		2/9/2012	TRUE
Irvington Industrial		Lyons Ave			Conrail Philadelphia Division Track Chart 1999	_	2/9/2012	TRUE
Linden Branch		Lower Rd		1	Conrail Philadelphia Division Track Chart 1999		2/9/2012	TRUE
	_	Crnbry-Half		1	Conrail Philadelphia Division Track Chart 1999	2/9/2012		TRUE

## **Grade Crossings**

						1	I	
			Control				Creation	
Line_Name	MP	Cross_Street_Name	Туре	Private	Source	Date_Modified	Date	Edited
Amboy Secondary		Private		P	Conrail Philadelphia Division Track Chart 1999	10/26/2011	10/26/2011	TRUE
Amboy Secondary	10.28	Clearwater			Conrail Philadelphia Division Track Chart 1999	10/26/2011	10/26/2011	TRUE
Amboy Secondary	10.52	Private		P	Conrail Philadelphia Division Track Chart 1999	10/26/2011	10/26/2011	TRUE
Amboy Secondary	11.01	Lake Ave			Conrail Philadelphia Division Track Chart 1999	10/26/2011	10/26/2011	TRUE
Amboy Secondary	11.1	Private		P	Conrail Philadelphia Division Track Chart 1999	10/26/2011	10/26/2011	TRUE
Amboy Secondary	11.21	High Street			Conrail Philadelphia Division Track Chart 1999	10/26/2011	10/26/2011	TRUE
Amboy Secondary	11.52	Maple Street			Conrail Philadelphia Division Track Chart 1999	10/26/2011	10/26/2011	TRUE
Amboy Secondary	11.63	Brookside Pl			Conrail Philadelphia Division Track Chart 1999	10/26/2011	10/26/2011	TRUE
Amboy Secondary	11.74	Willow St			Conrail Philadelphia Division Track Chart 1999	10/26/2011	10/26/2011	TRUE
Amboy Secondary	13.3	Private		Р	Conrail Philadelphia Division Track Chart 1999	10/26/2011	10/26/2011	TRUE
Amboy Secondary	14.75	Private		Р	Conrail Philadelphia Division Track Chart 1999	10/26/2011	10/26/2011	TRUE
Amboy Secondary	14.95	Cranbury So			Conrail Philadelphia Division Track Chart 1999	10/26/2011	10/26/2011	TRUE
Amboy Secondary	16	Herrod Blvd			Conrail Philadelphia Division Track Chart 1999	10/26/2011	10/26/2011	TRUE
Amboy Secondary	16.3	Stults Road			Conrail Philadelphia Division Track Chart 1999	10/26/2011	10/26/2011	TRUE
Amboy Secondary	16.8	Georges Rd			Conrail Philadelphia Division Track Chart 1999	10/26/2011	10/26/2011	TRUE
Amboy Secondary	16.95	Haypress Rd			Conrail Philadelphia Division Track Chart 1999	10/26/2011	10/26/2011	TRUE
Amboy Secondary	17.65	Culver Rd			Conrail Philadelphia Division Track Chart 1999	10/26/2011	10/26/2011	TRUE
Amboy Secondary	17.95	Private		Р	Conrail Philadelphia Division Track Chart 1999	10/26/2011	10/26/2011	TRUE
Amboy Secondary	18.5	Private		Р	Conrail Philadelphia Division Track Chart 1999	10/26/2011	10/26/2011	TRUE
Amboy Secondary	18.75	Private		P	Conrail Philadelphia Division Track Chart 1999	10/26/2011	10/26/2011	TRUE
Chemical Coast Secondary	11.4	Railroad Ave			Conrail Philadelphia Division Track Chart 1999	10/26/2011	10/26/2011	TRUE
Chemical Coast Secondary	16.76	Port Reading			Conrail Philadelphia Division Track Chart 1999	10/26/2011	10/26/2011	TRUE
Chemical Coast Secondary	17.17	School St			Conrail Philadelphia Division Track Chart 1999	10/26/2011	10/26/2011	TRUE
Chemical Coast Secondary	18	Woodbridge Ave			Conrail Philadelphia Division Track Chart 1999	10/26/2011	10/26/2011	TRUE
Chemical Coast Secondary	19.09	Woodbridge Ave			Conrail Philadelphia Division Track Chart 1999	10/26/2011	10/26/2011	TRUE
Port Reading Secondary	0.47	Main St			Conrail Philadelphia Division Track Chart 1999	10/27/2011	10/27/2011	TRUE

# Height Limits

			Height		Date		
Line Name	From MP	То МР	Limit	Edited	Modified	Source	Creation Date
Chemical Coast Secondary	1.4	11.9	20'2"	TRUE	10/26/2011	Conrail ETT 9: June 20, 2011	
Morristown Line	0	29.8	15'5"	TRUE	10/19/2011	NJTransit ETT 501: April 3, 2010	10/19/2011
Morristown Line	29.8	36.3	15'6"	TRUE	10/19/2011	NJTransit ETT 501: April 3, 2010	10/19/2011
Morristown Line	36.3	38.1	18'6"	TRUE	10/19/2011	NJTransit ETT 501: April 3, 2010	10/19/2011
Morristown Line	38.1	39.4	16'8"	TRUE		NJTransit ETT 501: April 3, 2010	10/19/2011
Morristown Line	39.4	58	16'6"	TRUE	10/19/2011	NJTransit ETT 501: April 3, 2010	10/19/2011
Lehigh Line	9	35.8	20'2"	TRUE	10/21/2011	Conrail ETT 9: June 20, 2011	10/21/2011
Lehigh Line	35.8	76.65	20'3"	TRUE	10/25/2011	NS Harrisburg ETT 1: August 4, 2008	10/25/2011
Passaic & Harsimus Branch	0	1.6	17'8"	TRUE	10/21/2011	Conrail ETT 9: June 20, 2011	10/21/2011
Passaic & Harsimus Branch	1.6	7.7	20'2"	TRUE	10/21/2011	Conrail ETT 9: June 20, 2011	10/21/2011
National Docks Secondary	0	7.2	20'2"	TRUE	10/25/2011	Conrail ETT 9: June 20, 2011	10/25/2011
Port Reading Secondary	0	16	20'2"	TRUE	10/27/2011	Conrail ETT 9: June 20, 2011	10/27/2011
West Trenton Line	31.207	57.731	20'2"	TRUE	11/10/2011	CSX Albany Division ETT #6: October 15, 2010	11/10/2011
River Line	1.8	18.8	20'2"	TRUE	11/14/2011	CSX Albany Division ETT #6: October 15, 2010	11/14/2011
Raritan Valley Line	14.717	66.6	17'0"	TRUE	11/12/2011	NJTransit ETT 601: November 6, 2011	11/12/2011
Gladstone Line	20.1	42.2	15'5"	TRUE	12/1/2011	NJTransit ETT 601: November 6, 2011	12/1/2011
Montclair Line	9	12.9	15'5"	TRUE	12/1/2011	NJTransit ETT 601: November 6, 2011	12/1/2011
Montclair-Boonton Line	11.7	33.9	17'10"	TRUE	12/1/2011	NJTransit ETT 601: November 6, 2011	12/1/2011
Bergen County Line	5.4	19	22'3"	TRUE	12/2/2011	NJTransit ETT 601: November 6, 2011	12/2/2011
Main Line	2.2	7.1	16'6"	TRUE	12/2/2011	NJTransit ETT 601: November 6, 2011	12/1/2011
Main Line	7.1	8	15'6"	TRUE	12/2/2011	NJTransit ETT 601: November 6, 2011	12/2/2011
Main Line	8	20	17'3"	TRUE	12/2/2011	NJTransit ETT 601: November 6, 2011	12/2/2011
Main Line	20	31.3	20'3"	TRUE	12/2/2011	NJTransit ETT 601: November 6, 2011	12/2/2011
N. Jersey Coast Ln (No.)	0	6.7	16'6"	TRUE	12/1/2011	NJTransit ETT 601: November 6, 2011	12/1/2011
N. Jersey Coast Ln (Mid)	20.1	22	16'3"	TRUE	12/1/2011	NJTransit ETT 601: November 6, 2011	12/1/2011
N. Jersey Coast Ln (So.)	0	2	15'8"	TRUE	12/1/2011	NJTransit ETT 601: November 6, 2011	12/1/2011
N. Jersey Coast Ln (So.)	2	15.9	17'0"	TRUE	12/1/2011	NJTransit ETT 601: November 6, 2011	12/1/2011
N. Jersey Coast Ln (So.)	15.9	38.1	16'8"	TRUE	12/1/2011	NJTransit ETT 601: November 6, 2011	12/1/2011
Pascack Valley Line	7.7	30.7	17'0"	TRUE	12/5/2011	NJTransit ETT 601: November 6, 2011	12/5/2011
Pascack Valley Line	30.7	31.3	16'0"	TRUE	12/5/2011	NJTransit ETT 601: November 6, 2011	12/5/2011
Northern Branch	1.6	6	20'2''	TRUE	2/16/2012	Conrail ETT 9: June 20,2011	2/16/2012
Washington Secondary	58	80.2	16"6	TRUE	3/1/2012	NS Harrisburg ETT 1: August 4, 2008	

## Number of Tracks

			Number	Date			
Line Name	From MP	То МР	of Tracks	Modified	Source	<b>Creation Date</b>	Edited
Pascack Valley Line	7.7	8.9	2	12/5/2011	NJTransit ETT 601: November 6, 2011		TRUE
Bergen County Line	3.09	19	2		NJTransit ETT 601: November 6, 2011		FALSE
Montclair-Boonton Line	12	15.8	2		NJTransit ETT 601: November 6, 2011		TRUE
Gladstone Line	20	42	1		NJTransit ETT 601: November 6, 2011		FALSE
Main Line	2	4.3	4		NJTransit ETT 601: November 6, 2011		TRUE
Main Line	4.3	5.38	1		NJTransit ETT 601: November 6, 2011		TRUE
Main Line	5.38	20.26	2		NJTransit ETT 601: November 6, 2011		TRUE
Main Line	20.26	23.5	3		NJTransit ETT 601: November 6, 2011		FALSE
Main Line Montclair Line	23.5 8.97	31.31 12.73	2		NJTransit ETT 601: November 6, 2011		FALSE TRUE
Morristown Line	0.97	2.17	4		NJTransit ETT 501: April 3, 2010 NJTransit ETT 501: April 3, 2010		FALSE
Morristown Line	2.17	7.19	3		NJTransit ETT 501: April 3, 2010		TRUE
Morristown Line	7.19	7.72	2		NJTransit ETT 501: April 3, 2010		FALSE
Morristown Line	7.72	16.87	3		NJTransit ETT 501: April 3, 2010		FALSE
Morristown Line	16.87	46	2		NJTransit ETT 501: April 3, 2010		FALSE
Morristown Line	46	58	1		NJTransit ETT 501: April 3, 2010		FALSE
Raritan Valley Line	15	37.1	2		NJTransit ETT 601: November 6, 2011		FALSE
Raritan Valley Line	37.1	45.2	1		NJTransit ETT 601: November 6, 2011		TRUE
Raritan Valley Line	49.6	52.07	2		NJTransit ETT 601: November 6, 2011		FALSE
Raritan Valley Line	52.07	67	1	11/12/2011	NJTransit ETT 601: November 6, 2011		FALSE
N. Jersey Coast Ln (No.)	0	1.1	2	11/12/2011	NJTransit ETT 601: November 6, 2011		FALSE
N. Jersey Coast Ln (No.)	1.1	2	3		NJTransit ETT 601: November 6, 2011		FALSE
N. Jersey Coast Ln (Mid)	2	36.09	2	11/12/2011	NJTransit ETT 601: November 6, 2011		FALSE
N. Jersey Coast Ln (So.)	36.09	36.25	1		NJTransit ETT 601: November 6, 2011		FALSE
N. Jersey Coast Ln (So.)	36.25	39	2		NJTransit ETT 601: November 6, 2011		FALSE
Montclair-Boonton Line	15.8	22	1		NJTransit ETT 601: November 6, 2011	12/1/2011	TRUE
Northeast Corridor Line	1.2	4	2		Amtrak Northeast Corridor ETT 4: November 7, 2011		TRUE
Northeast Corridor Line	4	4.7	3		Amtrak Northeast Corridor ETT 4: November 7, 2011		TRUE
Northeast Corridor Line	4.7	6	4		Amtrak Northeast Corridor ETT 4: November 7, 2011		TRUE
Northeast Corridor Line	6	7.2 16	2		Amtrak Northeast Corridor ETT 4: November 7, 2011 Conrail ETT 9: June 20, 2011		TRUE FALSE
Port Reading Secondary Portland Secondary	0	22	1		NS Harrisburg ETT 1: August 4, 2008		FALSE
Freehold Secondary	5.6	24.6	1		Conrail ETT 9: June 20, 2011	2/9/2012	TRUE
Lehigh Line	9	35.8	2		Conrail ETT 9: June 20, 2011	10/21/2011	TRUE
Lehigh Line	35.8	38.2	2		NS Harrisburg ETT 1: August 4, 2008	10/25/2011	TRUE
Lehigh Line	38.2	51	1		NS Harrisburg ETT 1: August 4, 2008	10/25/2011	TRUE
Lehigh Line	51	53.6	2	10/25/2011	NS Harrisburg ETT 1: August 4, 2008	10/25/2011	TRUE
Lehigh Line	62.3	64	2	10/25/2011	NS Harrisburg ETT 1: August 4, 2008	10/25/2011	TRUE
Lehigh Line	64	64.5	1	10/25/2011	NS Harrisburg ETT 1: August 4, 2008	10/25/2011	TRUE
Lehigh Line	64.5	67.1	2	10/25/2011	NS Harrisburg ETT 1: August 4, 2008	10/25/2011	TRUE
Lehigh Line	67.1	76.6	1	10/25/2011	NS Harrisburg ETT 1: August 4, 2008	10/25/2011	TRUE
Passaic & Harsimus Branch	0	0.8	2	10/21/2011	Conrail ETT 9: June 20, 2011	10/21/2011	TRUE
Passaic & Harsimus Branch	0.8	1.6	1		Conrail ETT 9: June 20, 2011	10/21/2011	TRUE
Passaic & Harsimus Branch	1.6	7.7	2		Conrail ETT 9: June 20, 2011	10/21/2011	TRUE
National Docks Secondary	0	5.8	1		Conrail ETT 9: June 20, 2011	10/25/2011	TRUE
National Docks Secondary	5.8	7.2	2		Conrail ETT 9: June 20, 2011	10/25/2011	TRUE
Amboy Secondary	0.2	5.9	1		Conrail ETT 9: June 20, 2011	10/26/2011	TRUE
Amboy Secondary	5.9	7.2	2		Consoli ETT 9: June 20, 2011	10/26/2011	TRUE
Amboy Secondary	7.2	19			Conrail ETT 9: June 20, 2011	10/26/2011	TRUE
Chemical Coast Secondary Chemical Coast Secondary	1.4 4.4	4.4 6.2	3		Conrail ETT 9: June 20, 2011 Conrail ETT 9: June 20, 2011	10/26/2011 10/26/2011	TRUE TRUE
Chemical Coast Secondary	6.2	8	3		Conrail ETT 9: June 20, 2011	10/26/2011	TRUE
Chemical Coast Secondary	8	9	2		Conrail ETT 9: June 20, 2011	10/26/2011	TRUE
Chemical Coast Secondary	9	13.1	1		Conrail ETT 9: June 20, 2011	10/26/2011	TRUE
Chemical Coast Secondary	13.1	14.1	2		Conrail ETT 9: June 20, 2011	10/26/2011	TRUE
Chemical Coast Secondary	14.1	14.8	1		Conrail ETT 9: June 20, 2011	10/26/2011	TRUE
Southern Secondary	38.3	65.9	1		Conrail ETT 9: June 20, 2011	10/27/2011	TRUE
West Trenton Line	31.207	35.7	2		CSX Albany Division ETT #6: October 15, 2010	11/10/2011	TRUE
West Trenton Line	35.7	57.731	1		CSX Albany Division ETT #6: October 15, 2010	11/10/2011	TRUE
Lehigh Line	53.6	62.3	1	10/25/2011	NS Harrisburg ETT 1: August 4, 2008	10/25/2011	TRUE
Waterfront Connection (Reverse				11/11/2011			
Kearny)	0	0.8	1	11/14/2011	NJTransit ETT 601: November 6, 2011	11/14/2011	TRUE
	0	9.812	1	11/14/2011	Conrail Philadelphia Division Track Chart 1999	11/14/2011	TRUE
Sayreville Secondary				T	CCV Alleger Division ETT IIC October 45, 2040	/ /	TRUE
	1.8	10.8	2	11/14/2011	CSX Albany Division ETT #6: October 15, 2010	11/14/2011	IKUE
Sayreville Secondary		10.8 18.8	1		CSX Albany Division ETT #6: October 15, 2010 CSX Albany Division ETT #6: October 15, 2010	11/14/2011	TRUE
Sayreville Secondary River Line	1.8	18.8 8.5	1 3	11/14/2011			1
Sayreville Secondary River Line River Line	1.8 10.8	18.8	1 3	11/14/2011 11/14/2011 11/14/2011	CSX Albany Division ETT #6: October 15, 2010	11/14/2011	TRUE

## Number of Tracks

			Number	Date			
Line Name	From MP	То МР	of Tracks	Modified	Source	Creation Date	Edited
Northeast Corridor Line	10.5	12.3	6	11/14/2011	Amtrak Northeast Corridor ETT 4: November 7, 2011	11/14/2011	TRUE
Northeast Corridor Line	12.3	14.7	4	11/14/2011	Amtrak Northeast Corridor ETT 4: November 7, 2011	11/14/2011	TRUE
Northeast Corridor Line	14.7	19.7	6	11/14/2011	Amtrak Northeast Corridor ETT 4: November 7, 2011	11/14/2011	TRUE
Northeast Corridor Line	19.7	55.7	4	11/14/2011	Amtrak Northeast Corridor ETT 4: November 7, 2011	11/14/2011	TRUE
Northeast Corridor Line	55.7	56.7	6	11/14/2011	Amtrak Northeast Corridor ETT 4: November 7, 2011	11/14/2011	TRUE
Northeast Corridor Line	56.7	57.7	4	11/14/2011	Amtrak Northeast Corridor ETT 4: November 7, 2011	11/14/2011	TRUE
Raritan Valley Line	45.2	45.8	2	11/12/2011	NJTransit ETT 601: November 6, 2011	11/12/2011	TRUE
Raritan Valley Line	45.8	66.6	1	11/12/2011	NJTransit ETT 601: November 6, 2011	11/12/2011	TRUE
Montclair-Boonton Line	22	23.3	2	12/1/2011	NJTransit ETT 601: November 6, 2011	12/1/2011	TRUE
Montclair-Boonton Line	23.3	33.9	1	12/1/2011	NJTransit ETT 601: November 6, 2011	12/1/2011	TRUE
Pascack Valley Line	8.9	10.7	1	12/5/2011	NJTransit ETT 601: November 6, 2011	12/5/2011	TRUE
Pascack Valley Line	10.7	11.3	2	12/5/2011	NJTransit ETT 601: November 6, 2011	12/5/2011	TRUE
Pascack Valley Line	11.3	14.3	1	12/5/2011	NJTransit ETT 601: November 6, 2011	12/5/2011	TRUE
Pascack Valley Line	14.3	14.7	2	12/5/2011	NJTransit ETT 601: November 6, 2011	12/5/2011	TRUE
Pascack Valley Line	14.7	25.2	1	12/5/2011	NJTransit ETT 601: November 6, 2011	12/5/2011	TRUE
Third Branch	0	1.3	1	2/9/2012	Conrail Philadelphia Division Track Chart 1999	2/9/2012	TRUE
Avenue "A" Run Track	0	0.8	1	2/9/2012	Conrail Philadelphia Division Track Chart 1999	2/9/2012	TRUE
Bay Shore Industrial	0	1.1	1	2/9/2012	Conrail Philadelphia Division Track Chart 1999	2/9/2012	TRUE
Bayway Industrial 1 Track	10.5	11.3	1	2/9/2012	Conrail Philadelphia Division Track Chart 1999	2/9/2012	TRUE
Bayway Industrial Track	0.709	2.27	1	2/9/2012	Conrail Philadelphia Division Track Chart 1999	2/9/2012	TRUE
Bonhamtown Industrial	0	2.7	1	2/9/2012	Conrail Philadelphia Division Track Chart 1999	2/9/2012	TRUE
Carlton Hill	8.8	10.2	1	2/9/2012	NS Harrisburg ETT 1: August 4, 2008	2/9/2012	TRUE
Carteret Branch	0	1.3	1	2/9/2012	Conrail Philadelphia Division Track Chart 1999	2/9/2012	TRUE
Hightstown Industrial	0.2	5.4	1	2/9/2012	Conrail Philadelphia Division Track Chart 1999	2/9/2012	TRUE
Irvington Industrial	12.7	15.5	1	2/9/2012	Conrail Philadelphia Division Track Chart 1999	2/9/2012	TRUE
Washington Secondary	58	80.3	1	2/9/2012	NS Harrisburg Division Track Chart 2008	2/9/2012	TRUE
Northern Branch	6	5.4	1	2/16/2012	Conrail ETT 9: June 20, 2011	2/16/2012	TRUE
Northern Branch	5.4	1.6	2	2/16/2012	Conrail ETT 9: June 20, 2011	2/16/2012	TRUE

### Other Features

					Date		Creation
Line Name	MP	Feature Name	Description	Edited	Modified	Source	Date
Bergen County Line		Laurel	Interlocking	TRUE	12/2/2011	NJTransit ETT 601: November 6, 2011	
Bergen County Line	5.4		Interlocking - moveable bridge	FALSE	12/2/2011		
Bergen County Line		Pascack Jct	Interlocking - Pascack Valley Line	FALSE	12/2/2011	NJTransit ETT 601: November 6, 2011	
Bergen County Line	9.8	West BJ	Control Point	FALSE FALSE	12/2/2011 12/2/2011	NJTransit ETT 601: November 6, 2011 NJTransit ETT 601: November 6, 2011	
Bergen County Line Bergen County Line		Ridgewood Jct	Interlocking - NYS&W Interlocking - Main Line	FALSE	12/2/2011	NJTransit ETT 601: November 6, 2011	
Montclair Line		Roseville Ave	Interlocking	FALSE	12/1/2011	NJTransit ETT 601: November 6, 2011	
Montclair Line		Ampere	Interlocking	TRUE	12/1/2011	NJTransit ETT 601: November 6, 2011	
River Line	1.3	1 North Bergen Yard	Control Point	FALSE	11/22/2011	CSX Albany Division ETT #6: October 15, 2010	
River Line		CP-3	Interlocking	TRUE	11/22/2011	CSX Albany Division ETT #6: October 15, 2010	
River Line		CP-5	Interlocking	TRUE	11/22/2011	,	
River Line		CP-7	Interlocking	TRUE	11/22/2011	CSX Albany Division ETT #6: October 15, 2010	
River Line River Line		CP-10 NJ-NY State Line	Interlocking Roundany Line	TRUE FALSE	11/22/2011	CSX Albany Division ETT #6: October 15, 2010 CSX Albany Division ETT #6: October 15, 2010	
Gladstone Line		Summit	Boundary Line Interlocking - Morristown Line	FALSE	12/1/2011	NJTransit ETT 601: November 6, 2011	
Gladstone Line		West Summit	Control Point	FALSE	12/1/2011	NJTransit ETT 601: November 6, 2011	
Gladstone Line		Murray Hill	Interlocking - siding	TRUE	12/1/2011	NJTransit ETT 601: November 6, 2011	
Gladstone Line	28.5	Stirling	Interlocking - siding	FALSE	12/1/2011	NJTransit ETT 601: November 6, 2011	
Gladstone Line		Lyons' Siding	1100 ft	FALSE	12/1/2011	NJTransit ETT 601: November 6, 2011	
Gladstone Line		Bernardsville	Interlocking - siding	FALSE	12/1/2011	NJTransit ETT 601: November 6, 2011	
Gladstone Line		East Gladstone	Control Point	FALSE	12/1/2011	NJTransit ETT 601: November 6, 2011	
Main Line Main Line		West End Laurel	Interlocking Interlocking - BC	FALSE TRUE	12/2/2011 12/2/2011	NJTransit ETT 601: November 6, 2011 NJTransit ETT 601: November 6, 2011	+
Main Line		West Secaucus	Interlocking - BC Interlocking - Moveable Bridge	TRUE	12/2/2011	NJTransit ETT 601: November 6, 2011 NJTransit ETT 601: November 6, 2011	+
Main Line		Paterson Jct	Interlocking	TRUE	12/2/2011	NJTransit ETT 601: November 6, 2011	1
Main Line		Suscon	Interlocking - NYS&W	TRUE	12/2/2011	NJTransit ETT 601: November 6, 2011	
Main Line	23.6		Interlocking	FALSE	12/2/2011	NJTransit ETT 601: November 6, 2011	
Main Line		SF	Interlocking - Suffern	FALSE	12/2/2011		
Main Line		Camerons	Control Point	FALSE	12/2/2011	NJTransit ETT 601: November 6, 2011	+
Montclair-Boonton Line		Denville	Interlocking	FALSE	12/1/2011	NJTransit ETT 601: November 6, 2011	
Montclair-Boonton Line Montclair-Boonton Line		Lincoln Park Notch	Interlocking Interlocking	FALSE FALSE	12/1/2011 12/1/2011	NJTransit ETT 601: November 6, 2011 NJTransit ETT 601: November 6, 2011	1
Montclair-Boonton Line		Clove	Control Point	TRUE	12/1/2011	NJTransit ETT 601: November 6, 2011	
Montclair-Boonton Line		Cedar	Interlocking	TRUE	12/1/2011	NJTransit ETT 601: November 6, 2011	
Morristown Line		Terminal	Interlocking	FALSE	11/22/2011	NJTransit ETT 601: November 6, 2011	
Morristown Line	0.7	East End	Interlocking	FALSE	11/22/2011	NJTransit ETT 601: November 6, 2011	
Morristown Line		West End	Interlocking	FALSE	11/22/2011	NJTransit ETT 601: November 6, 2011	
Morristown Line		Lower Hack	Interlocking	FALSE	11/22/2011	NJTransit ETT 601: November 6, 2011	
Morristown Line		Broad Millburn	Interlocking	FALSE	11/22/2011	NJTransit ETT 601: November 6, 2011	
Morristown Line Morristown Line		Summit	Interlocking Interlocking	FALSE FALSE	11/22/2011	NJTransit ETT 601: November 6, 2011 NJTransit ETT 601: November 6, 2011	
Morristown Line		Dover	Interlocking	FALSE	11/22/2011	NJTransit ETT 601: November 6, 2011	
Morristown Line		Wharton	Control Point	FALSE	11/22/2011	NJTransit ETT 601: November 6, 2011	
Morristown Line	39.7	D&R Jct	Junction	FALSE	11/22/2011	NJTransit ETT 601: November 6, 2011	
Morristown Line	41.4	Chester Branch	Junction	FALSE	11/22/2011	NJTransit ETT 601: November 6, 2011	
Morristown Line		Morris	Junction	FALSE	11/22/2011	NJTransit ETT 601: November 6, 2011	
Morristown Line		UN	Control Point	FALSE	11/22/2011	NJTransit ETT 601: November 6, 2011	
Morristown Line Morristown Line		Roxbury Olive	Yard Junction Control Point	FALSE FALSE	11/22/2011 11/22/2011	NJTransit ETT 601: November 6, 2011 NJTransit ETT 601: November 6, 2011	
Morristown Line		Cook	Control Point	FALSE	11/22/2011	NJTransit ETT 601: November 6, 2011	
Morristown Line		BILL	CR - NS Division Post	FALSE	11/22/2011	NJTransit ETT 601: November 6, 2011	
N. Jersey Coast Ln (So.)		Bayhead Crossover	Hand Crossover	FALSE	12/1/2011	NJTransit ETT 601: November 6, 2011	
N. Jersey Coast Ln (So.)	2	Rare	Interlocking	TRUE	12/1/2011	NJTransit ETT 601: November 6, 2011	
N. Jersey Coast Ln (So.)		Essay	Interlocking	TRUE	12/1/2011		
N. Jersey Coast Ln (So.)		Church	Interlocking	TRUE	12/1/2011	NJTransit ETT 601: November 6, 2011	_
N. Jersey Coast Ln (So.)		East Matawan	Interlocking	TRUE		NJTransit ETT 601: November 6, 2011	+
N. Jersey Coast Ln (So.) Northeast Corridor Line	7.8 0.2	Lloyd Δ	Interlocking Interlocking	TRUE FALSE		NJTransit ETT 601: November 6, 2011 Amtrak Northeast Corridor ETT 4: November 7, 2011	+
Northeast Corridor Line		NJ-NY State Line	Boundary	FALSE		Amtrak Northeast Corridor ETT 4: November 7, 2011 Amtrak Northeast Corridor ETT 4: November 7, 2011	+
Northeast Corridor Line		MID	Control Point	FALSE		Amtrak Northeast Corridor ETT 4: November 7, 2011	1
Northeast Corridor Line		Bergen	Interlocking	FALSE		Amtrak Northeast Corridor ETT 4: November 7, 2011	
Northeast Corridor Line	4	Allied	Interlcoking	FALSE	11/21/2011	Amtrak Northeast Corridor ETT 4: November 7, 2011	
Northeast Corridor Line		Erie	Interlocking	FALSE		Amtrak Northeast Corridor ETT 4: November 7, 2011	
Northeast Corridor Line		Lack	Interkocking	FALSE		Amtrak Northeast Corridor ETT 4: November 7, 2011	-
Northeast Corridor Line Northeast Corridor Line		Portal Swift	Interlocking	FALSE	11/21/2011	Amtrak Northeast Corridor ETT 4: November 7, 2011	+
Northeast Corridor Line Northeast Corridor Line		Swift Hudson	Interlocking Interlocking - IS	FALSE FALSE		Amtrak Northeast Corridor ETT 4: November 7, 2011 Amtrak Northeast Corridor ETT 4: November 7, 2011	+
Northeast Corridor Line		REA	Interlocking - IS	TRUE		Amtrak Northeast Corridor ETT 4: November 7, 2011	+
Northeast Corridor Line		Harrison	PS PS	FALSE	11/21/2011		<u> </u>
Northeast Corridor Line		Cliff	Interlocking	FALSE		Amtrak Northeast Corridor ETT 4: November 7, 2011	
Northeast Corridor Line		Hunter	Interlocking - IS	FALSE		Amtrak Northeast Corridor ETT 4: November 7, 2011	
Northeast Corridor Line		Haynes	Interlocking	FALSE		Amtrak Northeast Corridor ETT 4: November 7, 2011	
Northeast Corridor Line		Lane	Interlocking	FALSE			+
Northeast Corridor Line		Elmora	Interlocking IS	FALSE FALSE	11/21/2011	Amtrak Northeast Corridor ETT 4: November 7, 2011  Amtrak Northeast Corridor ETT 4: November 7, 2011	+
Northeast Corridor Line Northeast Corridor Line		Union Iselin	Interlocking - IS Interlocking	FALSE	11/21/2011		+
Northeast Corridor Line		Menlo	Interlocking	FALSE		Amtrak Northeast Corridor ETT 4: November 7, 2011  Amtrak Northeast Corridor ETT 4: November 7, 2011	+
Northeast Corridor Line		Lincoln	Interlocking	FALSE		Amtrak Northeast Corridor ETT 4: November 7, 2011	
Northeast Corridor Line		Edison	Interlocking	FALSE	11/21/2011	Amtrak Northeast Corridor ETT 4: November 7, 2011	
Northeast Corridor Line		County	Interlocking	FALSE		Amtrak Northeast Corridor ETT 4: November 7, 2011	
Northeast Corridor Line		Midway	Interlocking	FALSE	11/21/2011	,	
Northeast Corridor Line		Ham	Interlocking	FALSE		Amtrak Northeast Corridor ETT 4: November 7, 2011	
	56.4	Fair	Interlocking	FALSE	11/21/2011	Amtrak Northeast Corridor ETT 4: November 7, 2011	
Northeast Corridor Line Northeast Corridor Line		NJ-PA State Line	Boundary	FALSE	11/21/2011	Amtrak Northeast Corridor ETT 4: November 7, 2011	

#### Other Features

					Date		Creation
Line Name	MP	Feature Name	Description	Edited	Modified	Source	Date
Port Reading Secondary	0.4	Bound Brook	HCD-E	FALSE			
Port Reading Secondary	14.8	DX	Interlocking	FALSE			
Port Reading Secondary		Port Reading	HCD-W	FALSE			
Raritan Valley Line		Division Post	Central Industrial Track - NS	FALSE		NJTransit ETT 601: November 6, 2011	
Raritan Valley Line		End of Station Track	End	FALSE	11/12/2011	,	
Raritan Valley Line	52.1	Arch	Interlocking	FALSE	11/12/2011	,	
Raritan Valley Line		Clinton	Interlocking	FALSE	11/12/2011	NJTransit ETT 601: November 6, 2011	
Raritan Valley Line		Brad	Interlocking	FALSE	11/12/2011	NJTransit ETT 601: November 6, 2011	
Raritan Valley Line		Boyd	Interlocking Interlocking - CR Lehigh Line	FALSE	11/12/2011 11/12/2011	NJTransit ETT 601: November 6, 2011	
Raritan Valley Line Raritan Valley Line		Brook Plain	Control Point	FALSE FALSE	11/12/2011	NJTransit ETT 601: November 6, 2011 NJTransit ETT 601: November 6, 2011	
Raritan Valley Line		Grant Ave	Rock Industrial Track	FALSE	11/12/2011	NJTransit ETT 601: November 6, 2011	+
Raritan Valley Line	22.8	Queen	Interlocking	FALSE	11/12/2011	NJTransit ETT 601: November 6, 2011	
Raritan Valley Line	19.3	Scotch	Control Point	FALSE	11/12/2011	NJTransit ETT 601: November 6, 2011	
Raritan Valley Line	18.2	Clark	Interlocking - Garwood Industrial Track	FALSE	11/12/2011	NJTransit ETT 601: November 6, 2011	
Raritan Valley Line	15	Aldene	Interlocking - CR Lehigh Line	TRUE	11/12/2011	NJTransit ETT 601: November 6, 2011	
Raritan Valley Line	45.2	Tunk	Interlocking	TRUE	11/12/2011	NJTransit ETT 601: November 6, 2011	
Raritan Valley Line	45.8	Cush	Interlocking	TRUE	11/12/2011	NJTransit ETT 601: November 6, 2011	
Morristown Line	3.9	Sanfords	Interlocking	TRUE	11/22/2011	NJTransit ETT 601: November 6, 2011	11/22/2011
Morristown Line	4.3	Meadows	Interlocking	TRUE	11/22/2011	NJTransit ETT 601: November 6, 2011	11/22/2011
Morristown Line		Kearny Jct	Interlocking	TRUE	11/22/2011	NJTransit ETT 601: November 6, 2011	11/22/2011
Morristown Line		Harrison	Interlocking	TRUE	11/22/2011	NJTransit ETT 601: November 6, 2011	11/22/2011
Morristown Line		Roseville Avenue	Interlocking	TRUE	11/22/2011	NJTransit ETT 601: November 6, 2011	11/22/2011
Morristown Line	9.5	Green	Interlocking	TRUE	11/22/2011	NJTransit ETT 601: November 6, 2011	11/22/2011
Morristown Line		Baker	Interlocking	TRUE	11/22/2011	NJTransit ETT 601: November 6, 2011	11/22/2011
West Trenton Line		Port Reading Jct	Interlocking	TRUE	11/22/2011	CSX Albany Division ETT #6: October 15, 2010	11/22/2011
West Trenton Line		CP Wing	Interlocking	TRUE	11/22/2011	CSX Albany Division ETT #6: October 15, 2010	11/22/2011
West Trenton Line		CP Trent	Interlocking	TRUE	11/22/2011		11/22/2011
West Trenton Line	31.38 8.5	NJ/PA State Line	Boundary Line	TRUE	11/22/2011 11/21/2011	CSX Albany Division ETT #6: October 15, 2010	11/22/2011
Northeast Corridor Line		Dock Merck	Interlocking	TRUE	11/21/2011	Amtrak Northeast Corridor ETT 4: November 7, 2011 Amtrak Northeast Corridor ETT 4: November 7, 2011	11/21/2011
Northeast Corridor Line Northeast Corridor Line		Roads	Interlocking Interlocking	TRUE	11/21/2011	Amtrak Northeast Corridor ETT 4: November 7, 2011 Amtrak Northeast Corridor ETT 4: November 7, 2011	11/21/2011
Gladstone Line	39.1	Far Hills	Interlocking - siding	TRUE	12/1/2011	NJTransit ETT 601: November 6, 2011	12/1/2011
Montclair Line	12.4	Glen	Interlocking	TRUE	12/1/2011	NJTransit ETT 601: November 6, 2011	12/1/2011
Main Line	20.3	Ridgewood Jct	Interlocking - BC	TRUE	12/2/2011	NJTransit ETT 601: November 6, 2011	12/2/2011
N. Jersey Coast Ln (No.)	0.2	Graw	Interlocking	TRUE	12/1/2011	NJTransit ETT 601: November 6, 2011	12/1/2011
N. Jersey Coast Ln (Mid)		Wood	Interlocking - Chemical Coast	TRUE	12/1/2011	NJTransit ETT 601: November 6, 2011	12/1/2011
N. Jersey Coast Ln (So.)	3.1	Morgan	Interlocking - Moveable Bridge	TRUE	12/1/2011	NJTransit ETT 601: November 6, 2011	12/1/2011
N. Jersey Coast Ln (So.)	15.9	Bank	Interlocking - Southern Secondary	TRUE	12/1/2011	NJTransit ETT 601: November 6, 2011	12/1/2011
N. Jersey Coast Ln (So.)	19.8	Oceanport	Interlocking - Moveable Bridge	TRUE	12/1/2011	NJTransit ETT 601: November 6, 2011	12/1/2011
N. Jersey Coast Ln (So.)	21.9	Branchport	Interlocking	TRUE	12/1/2011	NJTransit ETT 601: November 6, 2011	12/1/2011
N. Jersey Coast Ln (So.)	22.4	Long Branch	Interlocking	TRUE	12/1/2011	NJTransit ETT 601: November 6, 2011	12/1/2011
N. Jersey Coast Ln (So.)		Bath	Interlocking	TRUE	12/1/2011	NJTransit ETT 601: November 6, 2011	12/1/2011
N. Jersey Coast Ln (So.)	30.4	Shark	Interlocking - Moveable Bridge	TRUE	12/1/2011	NJTransit ETT 601: November 6, 2011	12/1/2011
N. Jersey Coast Ln (So.)		Brielle	Interlocking - Moveable Bridge	TRUE	12/1/2011	NJTransit ETT 601: November 6, 2011	12/1/2011
Pascack Valley Line	8.4	Sport	Interlocking - Sports Line	TRUE	12/5/2011	NJTransit ETT 601: November 6, 2011	12/5/2011
Pascack Valley Line		Plank	Interlocking	TRUE	12/5/2011	NJTransit ETT 601: November 6, 2011	12/5/2011
Pascack Valley Line	9.6	Seamans Fact Sack	Interlocking	TRUE	12/5/2011 12/5/2011	NJTransit ETT 601: November 6, 2011	12/5/2011 12/5/2011
Pascack Valley Line Pascack Valley Line	10.7	East Sack West Sack	Interlocking Interlocking	TRUE	12/5/2011	NJTransit ETT 601: November 6, 2011 NJTransit ETT 601: November 6, 2011	12/5/2011
Pascack Valley Line Pascack Valley Line		East Cole	Interlocking	TRUE	12/5/2011	NJTransit ETT 601: November 6, 2011 NJTransit ETT 601: November 6, 2011	12/5/2011
Pascack Valley Line		West Cole	Interlocking	TRUE	12/5/2011	NJTransit ETT 601: November 6, 2011 NJTransit ETT 601: November 6, 2011	12/5/2011
Pascack Valley Line		Golf	Control Point	TRUE	12/5/2011	NJTransit ETT 601: November 6, 2011	12/5/2011
Pascack Valley Line		Park	Control Point	TRUE	12/5/2011		12/5/2011
Pascack Valley Line		NJ - NY State Line	Boundry	TRUE		NJTransit ETT 601: November 6, 2011	12/5/2011
Washington Secondary		BILL	Block Limit	TRUE	2/9/2012	NS Harrisburg Division Track Chart 2008	2/9/2012
Washington Secondary		WASHINGTON	Block Limit	TRUE		NS Harrisburg Division Track Chart 2008	2/9/2012
Washington Secondary	67.5	RON	Block Limit	TRUE		NS Harrisburg Division Track Chart 2008	2/9/2012
Washington Secondary	80.2	PHILLIPSBURG	Block Limit	TRUE	2/9/2012	NS Harrisburg Division Track Chart 2008	2/9/2012
Portland Secondary	0	EASTON	Block Limit	TRUE		NS Harrisburg Division Track Chart 2008	2/9/2012
Portland Secondary	0.6	PHILIPS	Block Limit	TRUE	2/9/2012	NS Harrisburg Division Track Chart 2008	2/9/2012
Portland Secondary		DY	Block Limit	TRUE	2/9/2012	NS Harrisburg Division Track Chart 2008	2/9/2012
Portland Secondary		BRAINARDS	Block Limit	TRUE	2/9/2012		2/9/2012
Northern Branch		CP-Hack	Control Point	TRUE		Conrail ETT 9: June 20,2011	2/16/2012
Northern Branch		CP-Marion	Control Point	TRUE		Conrail ETT 9: June 20,2011	2/16/2012
Northern Branch		CP-Croxton	Control Point	TRUE	2/16/2012		2/16/2012
Northern Branch		CP-West Croxton	Control Point	TRUE	2/16/2012		2/16/2012
Northern Branch	1.6	CP-1	Control Point	TRUE	2/16/2012	Conrail ETT 9: June 20,2011	2/16/2012

### Rail Yards

			Operation		Date	
MP	Line Name	Yard Name	Туре	Edited	Modified	Source
	Morristown Line	Summit Yard	P	FALSE	11/22/2011	NJTransit ETT 601: November 6, 2011
	Morristown Line	Dover Yard	P	FALSE		NJTransit ETT 601: November 6, 2011
	Morristown Line	Port Morris Yard	P	FALSE		NJTransit ETT 601: November 6, 2011
	Gladstone Line	Gladstone Yard	P	FALSE		NJTransit ETT 601: November 6, 2011
	Montclair-Boonton Line	Great Notch Yard	P	TRUE		NJTransit ETT 601: November 6, 2011
	Main Line	Suffern Yard	P	FALSE		NJTransit ETT 601: November 6, 2011
	Main Line	Waldwick Yard	P	FALSE		NJTransit ETT 601: November 6, 2011
	Pascack Valley Line	Woodbine Yard	P	FALSE		NJTransit ETT 601: November 6, 2011
	N. Jersey Coast Ln (So.)	Long Branch Yard	P	FALSE		NJTransit ETT 601: November 6, 2011
	Raritan Valley Line	Raritan Yard	P	FALSE		NJTransit ETT 601: November 6, 2011
	Perth Amboy Running Track	Perth Amboy Yard	F	FALSE		Conrail Philadelphia Division Track Chart 1999
	Sayreville Secondary	Parlin Yard	F	FALSE	2/9/2012	
	Bonhamtown Industrial	Ford Yard	F	FALSE		Conrail Philadelphia Division Track Chart 1999
	Port Reading Secondary	Port Reading Yard	F	FALSE	2/12/2012	
	Lehigh Line	"Weston" Manville Yard	F	FALSE	2/12/2012	
	West Trenton Line	"Weston" Manville Yard	F	FALSE	2/12/2012	
	Linden Branch	Stiles Yard	F	TRUE		Conrail Philadelphia Division Track Chart 1999
	Elizabeth Industrial	Elizabeth Port Yard	F	FALSE	2/12/2012	
5.393	Greenville Running Track	Garden Yard	F	FALSE	2/9/2012	
	National Docks Section	Oak Island Yard	F	FALSE	2/12/2012	
	Passaic & Harsimus Branch	Waverly Yard	F	FALSE	2/12/2012	
3	Portside Industrial Track	Portside Yard	F	FALSE	2/9/2012	
5.393	Greenville Running Track	Greenville Yard	F	FALSE	2/12/2012	
	Passaic & Harsimus Branch	Kearny Yard	FP	FALSE	2/12/2012	
0	PATH System	Kearny Yard	FP	FALSE	2/12/2012	
	Morristown Line	Hoboken Yard	FP	TRUE	11/22/2011	NJTransit ETT 601: November 6, 2011
1.7	River Line	North Bergen Yard	FP	FALSE	2/12/2012	
0	Hudson-Bergen LRT	North Bergen Yard	FP	FALSE	2/12/2012	
9.243	NYS&W	Little Ferry Yard	FP	FALSE	2/9/2012	
5	River Line	Bellman's Yard	FP	FALSE	2/9/2012	
3.276	Pavonia Yard Running Tracks	Pavonia Yard	FP	FALSE	2/9/2012	
13.542	Penns Grove Secondary	Paulsboro Yard	F	FALSE	2/9/2012	
4.4	Main Line	Croxton Yard	F	FALSE	12/2/2011	NJTransit ETT 601: November 6, 2011
38.1	N. Jersey Coast Ln (So.)	Bay Head Yard	Р	TRUE	12/1/2011	NJTransit ETT 601: November 6, 2011
16	Port Reading Secondary	Port Reading Yard	F	FALSE	2/12/2012	
7.8	Northeast Corridor Line	Hudson Yard	Р	TRUE	11/21/2011	Amtrak Northeast Corridor ETT 4: November 7, 2011
32.8	Northeast Corridor Line	County Yard	Р	TRUE	11/21/2011	Amtrak Northeast Corridor ETT 4: November 7, 2011
26	Northeast Corridor Line	Metuchen Yard	F	FALSE	11/21/2011	Amtrak Northeast Corridor ETT 4: November 7, 2011
55.7	Northeast Corridor Line	East Barracks Yard	Р	TRUE	11/21/2011	Amtrak Northeast Corridor ETT 4: November 7, 2011
4.3	Morristown Line	MMC	Р	TRUE	11/22/2011	NJTransit ETT 601: November 6, 2011
30.3	Montclair-Boonton Line	Boonton Yard	F	TRUE	12/1/2011	NJTransit ETT 601: November 6, 2011
0.8	Avenue "A" Run Track	Texaco Yard	F	TRUE	2/9/2012	Conrail Philadelphia Division Track Chart 1999

								Creation
Line Name	From MP	To MP	Signalled	Signal Rule	Edited	Date Modified	Source	Date
Lehigh Line	9	75.205	TRUE	261	TRUE	2/14/2012	NS Harrisburg ETT 1: August 4, 2008	02/14/2012
Waterfront Connection (Reverse Kearny)	0	0.427	TRUE	261-CSS	TRUE	2/14/2012	NJTransit ETT 601: November 6, 2011	02/14/2012
Center Street Branch	0	2,421	FALSE	261-C55	TRUE	2/14/2012	Conrail Philadelphia Division Track Chart 1999	02/14/2012
Orange Branch	8.541	12.709			TRUE	2/14/2012		02/14/2012
Bayonne Industrial Track	1.2	7			TRUE	2/14/2012		02/14/2012
Garwood Industrial Track	-0.553	2.69	FALSE		TRUE	2/14/2012	Conrail Philadelphia Division Track Chart 1999	02/14/2012
Third Branch	11.642	12.984	FALSE		TRUE	2/14/2012		02/14/2012
West End Wye	2.252	2.826	TRUE	261-CSS	TRUE	2/14/2012		02/14/2012
Kearny Westbound	0			261-CSS	TRUE	2/14/2012		02/14/2012
Kearny Eastbound	0			261-CSS	TRUE		NJTransit ETT 601: November 6, 2011 Conrail Philadelphia Division Track Chart 1999	02/14/2012
Bloomsbury Branch Avenue "A" Run Track	0				TRUE	2/14/2012 2/14/2012	Conrail Philadelphia Division Track Chart 1999  Conrail Philadelphia Division Track Chart 1999	02/14/2012
Bay Shore Industrial	0				TRUE	2/14/2012		02/14/2012
Bayonne Line	1.902	7			TRUE	2/14/2012		02/14/2012
Bayway Industrial 1 Track	10.5	11.3			TRUE	2/14/2012		02/14/2012
Bayway Industrial Track	0.709	2.27	FALSE		TRUE	2/14/2012	Conrail Philadelphia Division Track Chart 1999	02/14/2012
Belvedere Del. River RR	73.7	95.7			TRUE	2/14/2012	, , , , , , , , , , , , , , , , , , , ,	02/14/2012
Bergen County Line	4.3	19		261-CSS	TRUE		NJTransit ETT 601: November 6, 2011	02/14/2012
Black River & Western RR	48.3	64.7			TRUE		NS Harrisburg ETT 1: August 4, 2008	02/14/2012
Bloodgood Industrial	0				TRUE	2/14/2012	·	02/14/2012
Bonhamtown Industrial	4.408	2.7 11.7	FALSE		TRUE	2/14/2012		02/14/2012
Boonton Line Carlton Hill	4.408 8.8	10.2		<del>                                     </del>	TRUE	2/14/2012	NS Harrisburg ETT 1: August 4, 2008 NS Harrisburg ETT 1: August 4, 2008	02/14/2012
Carteret Branch	0.0				TRUE	2/14/2012		02/14/2012
Central District Branch	0		FALSE	İ	TRUE	2/14/2012	·	02/14/2012
Chemical Coast Secondary	1.4	6.2		261	TRUE	2/14/2012		02/14/2012
Chemical Coast Secondary	6.2	14.8	FALSE	DCS	TRUE	2/14/2012		02/14/2012
Central Industrial Track	60.1	66.6			TRUE	2/14/2012		02/14/2012
Constable Hook Industrial	0				TRUE	2/14/2012		02/14/2012
Elizabeth Industrial	9.1	15	FALSE		TRUE	2/14/2012		02/14/2012
Freehold Secondary	5.6 20.1	24.6 42.2	FALSE TRUE	261.055	TRUE	2/14/2012 2/14/2012		02/14/2012
Gladstone Line Greenville Running Track	20.1			261-CSS 261	TRUE	2/14/2012		02/14/2012 02/14/2012
HBLRT (West Side Ave)	14.4	15.9		CTC	TRUE	2/14/2012	Contain E11 3. June 20, 2011	02/14/2012
High Bridge Branch	0	0		CIC	TRUE	2/14/2012		02/14/2012
Hightstown Industrial	0.2	5.4			TRUE	2/14/2012		02/14/2012
Hoboken Terminal	0	1	TRUE	261-CSS	TRUE	2/14/2012		02/14/2012
Hudson-Bergen LRT	4.8	19.87	TRUE	СТС	TRUE	2/14/2012		02/14/2012
Irvington Industrial	12.7	15.5	FALSE		TRUE	2/14/2012		02/14/2012
Kingsland Branch	0		FALSE		TRUE	2/14/2012		02/14/2012
Linden Branch	0				TRUE	2/14/2012		02/14/2012
Main Line Meadows Branch Number 1	2.2	30.1 4.7	TRUE FALSE	261-CSS	TRUE	2/14/2012 2/14/2012		02/14/2012
Meadows Branch Number 2	2.07	3.7			TRUE	2/14/2012	·	02/14/2012
Montclair Line	8.97	12.9		261-CSS	TRUE	2/14/2012		02/14/2012
Montclair-Boonton Line	11.7	34		261-CSS	TRUE	2/14/2012	·	02/14/2012
Morristown Line	1	20.1	TRUE	261-CSS	TRUE	2/14/2012		02/14/2012
Morristown Line	20.1	30	TRUE	562-CSS	TRUE	2/14/2012	NJTransit ETT 601: November 6, 2011	02/14/2012
Morristown Line	30	36.3	TRUE	251-CSS	TRUE	2/14/2012	NJTransit ETT 601: November 6, 2011	02/14/2012
Morristown Line	36.3	58		261-CSS	TRUE	2/14/2012		02/14/2012
N. Jersey Coast Ln (Mid)	20.1	22		261-CSS	TRUE	2/14/2012		02/14/2012
N. Jersey Coast Ln (No.)	0		TRUE	261-CSS	TRUE	2/14/2012		02/14/2012
N. Jersey Coast Ln (So.)	22.7		TRUE	261-CSS 251-CSS	TRUE	2/14/2012	NJTransit ETT 601: November 6, 2011 NJTransit ETT 601: November 6, 2011	02/14/2012
N. Jersey Coast Ln (So.) National Docks Secondary	22.7	38.1 7.2	TRUE	261	TRUE	2/14/2012		02/14/2012
Newark Branch	4.6			201	TRUE		NS Harrisburg ETT 1: August 4, 2008	02/14/2012
Newark Industrial Track	0		FALSE		TRUE		NS Harrisburg ETT 1: August 4, 2008	02/14/2012
Northeast Corridor Line	1.2	7.8		562-CSS	TRUE	0/11/0010	Amtrak Northeast Corridor ETT 4: November 7, 2011	02/14/2012
				261-CSS, 251-CSS		2/14/2012		
Northeast Corridor Line	7.8	9.7	TRUE	(Tk 1)	TRUE	2/14/2012	Amtrak Northeast Corridor ETT 4: November 7, 2011	02/14/2012
Northeast Corridor Line	9.7	14.7	TRUE	261-CSS	TRUE	2/14/2012	Amtrak Northeast Corridor ETT 4: November 7, 2011	02/14/2012
				261-CSS, 251-CSS		2/14/2012		
Northeast Corridor Line	14.7	56.4		(Tk 1&4)	TRUE		Amtrak Northeast Corridor ETT 4: November 7, 2011	02/14/2012
Northeast Corridor Line	56.4			261-CSS	TRUE	2/14/2012		02/14/2012
Northern Running Track	7			171	TRUE		CSX Albany Division ETT #6: October 15, 2010	02/14/2012
Washington Secondary Washington Secondary	58 65.5	65.5 67.5		171 93	TRUE		NS Harrisburg ETT 1: August 4, 2008 NS Harrisburg ETT 1: August 4, 2008	02/14/2012 02/14/2012
Washington Secondary Washington Secondary	67.5	80.2		171	TRUE	2/15/2012		02/14/2012
Pascack Valley Line	7.668			562-CSS	TRUE		NJTransit ETT 601: November 6, 2011	02/14/2012
Passaic & Harsimus Branch	7.000	6.9		261	TRUE	2/15/2012		02/14/2012
Passaic & Harsimus Branch	6.9			261, 251 (Tk 1)	TRUE		Conrail ETT 9: June 20, 2011	02/14/2012
Perth Amboy Running Trk 2	26.48	29.69	FALSE		TRUE	2/15/2012	Conrail Philadelphia Division Track Chart 1999	02/14/2012
Princeton Branch	0			DCS	TRUE		NJTransit ETT 601: November 6, 2011	02/14/2012
Portland Secondary	0			93	TRUE		NS Harrisburg ETT 1: August 4, 2008	02/14/2012
Portland Secondary	2.4			171	TRUE		NS Harrisburg ETT 1: August 4, 2008	02/14/2012
Raritan Industrial	19.9			261.CSS	TRUE		Conrail Philadelphia Division Track Chart 1999	02/14/2012
Raritan Valley Line	15 52.1	52.1 60.1		261-CSS	TRUE	2/15/2012	NJTransit ETT 601: November 6, 2011 NJTransit ETT 601: November 6, 2011	02/14/2012
Raritan Valley Line Reformatory Secondary	52.1	1.8			TRUE		Conrail Philadelphia Division Track Chart 1999	02/14/2012
River Line	-2.738			261	TRUE		CSX Albany Division ETT #6: October 15, 2010	02/14/2012
Southern Secondary	38.3	65		DCS	TRUE	2/15/2012		02/14/2012
Totowa Spur	38.1	41.2			TRUE		NS Harrisburg ETT 1: August 4, 2008	02/14/2012
Trenton Industrial Track	32.7	34.4			TRUE		Conrail Philadelphia Division Track Chart 1999	02/14/2012
West Trenton Line	31.207	57.731		261	TRUE		CSX Albany Division ETT #6: October 15, 2010	02/14/2012
Belvedere Industrial	64				TRUE		NS Harrisburg ETT 1: August 4, 2008	02/14/2012
Newark & Elizabeth	0	1.1			TRUE		Conrail Philadelphia Division Track Chart 1999	02/14/2012
Amboy Secondary	0.2			DCS	TRUE		Conrail ETT 9: June 20, 2011	02/14/2012
Amboy Secondary	4.7	7.2	FALSE	93	TRUE	2/15/2012		02/14/2012
Amboy Secondary	7.2	19	FALSE	DCS	TRUE	2/15/2012	Conrail ETT 9: June 20, 2011	02/14/2012

			Speed	Date			
Line_Name	From_MP	To_MP	Limit	Modified	Source	Creation Date	Edited
Bergen County Line	4.3		40/25	1 1	NJTransit ETT 601: November 6, 2011		TRUE
Bergen County Line	5.48		30/25		NJTransit ETT 601: November 6, 2011		FALSE
Bergen County Line	5.8		70/50		NJTransit ETT 601: November 6, 2011		FALSE
Bergen County Line	8.9		40/40		NJTransit ETT 601: November 6, 2011		FALSE
Bergen County Line	9.22 10.4		70/50 50/50	1 1	NJTransit ETT 601: November 6, 2011 NJTransit ETT 601: November 6, 2011		FALSE FALSE
Bergen County Line Bergen County Line	11.72		70/50		NJTransit ETT 601: November 6, 2011		FALSE
Bergen County Line	18.14		50/50		NJTransit ETT 601: November 6, 2011		FALSE
Bergen County Line	18.5		70/50		NJTransit ETT 601: November 6, 2011		FALSE
Chemical Coast Secondary	1.4		30		Conrail ETT 9: June 20, 2011		TRUE
Chemical Coast Secondary	9	9.5			Conrail ETT 9: June 20, 2011		TRUE
Chemical Coast Secondary	9.5			10/26/2011	Conrail ETT 9: June 20, 2011		TRUE
Gladstone Line	20.1	20.4	60/30		NJTransit ETT 601: November 6, 2011		TRUE
Gladstone Line	20.4	21.1	50/30	12/1/2011	NJTransit ETT 601: November 6, 2011		TRUE
Gladstone Line	21.1	22.4	60/30	12/1/2011	NJTransit ETT 601: November 6, 2011		TRUE
Gladstone Line	22.4	22.9	45/30	12/1/2011	NJTransit ETT 601: November 6, 2011		FALSE
Gladstone Line	22.9		60/30	12/1/2011	NJTransit ETT 601: November 6, 2011		TRUE
Gladstone Line	23.15		50/30	1 1	NJTransit ETT 601: November 6, 2011		TRUE
Gladstone Line	23.3		60/30		NJTransit ETT 601: November 6, 2011		TRUE
Gladstone Line	24.6		35/30		NJTransit ETT 601: November 6, 2011		FALSE
Gladstone Line	25		60/30	1 1	NJTransit ETT 601: November 6, 2011		TRUE
Gladstone Line	25.5		50/30	1 1	NJTransit ETT 601: November 6, 2011		TRUE
Gladstone Line	26.2		60/30		NJTransit ETT 601: November 6, 2011		TRUE
Gladstone Line Gladstone Line	29.82 30.47		45/30 60/30		NJTransit ETT 601: November 6, 2011  NJTransit ETT 601: November 6, 2011		FALSE FALSE
Gladstone Line	30.47		50/30	1 1	NJTransit ETT 601: November 6, 2011		TRUE
Gladstone Line	30.9		60/30		NJTransit ETT 601: November 6, 2011		FALSE
Gladstone Line	33.8		50/30		NJTransit ETT 601: November 6, 2011		TRUE
Gladstone Line	35.4		45/30		NJTransit ETT 601: November 6, 2011		TRUE
Gladstone Line	36.3		60/30		NJTransit ETT 601: November 6, 2011		TRUE
Gladstone Line	38.6		50/30		NJTransit ETT 601: November 6, 2011		TRUE
Gladstone Line	39.1	40.09	45/30		NJTransit ETT 601: November 6, 2011		FALSE
Gladstone Line	40.09	40.9	50/30	12/1/2011	NJTransit ETT 601: November 6, 2011		FALSE
Gladstone Line	40.9	42	60/30	12/1/2011	NJTransit ETT 601: November 6, 2011		TRUE
Gladstone Line	42	42.2	10/10	12/1/2011	NJTransit ETT 601: November 6, 2011		FALSE
Main Line	2	2.19	15/10		NJTransit ETT 601: November 6, 2011		FALSE
Main Line	2.19		60/30		NJTransit ETT 601: November 6, 2011		FALSE
Main Line	4.95		45/30		NJTransit ETT 601: November 6, 2011		TRUE
Main Line	5.2		60/30	· · ·	NJTransit ETT 601: November 6, 2011		FALSE
Main Line	7.8		55/30		NJTransit ETT 601: November 6, 2011		FALSE
Main Line Main Line	8.1		60/30		NJTransit ETT 601: November 6, 2011		TRUE
Main Line	13.3 13.6		50/30 60/30		NJTransit ETT 601: November 6, 2011  NJTransit ETT 601: November 6, 2011		TRUE TRUE
Main Line	15.0		50/30		NJTransit ETT 601: November 6, 2011		TRUE
Main Line	15.3		60/30		NJTransit ETT 601: November 6, 2011		TRUE
Main Line	16		45/25		NJTransit ETT 601: November 6, 2011		TRUE
Main Line	16.2		60/30		NJTransit ETT 601: November 6, 2011		TRUE
Main Line	17.34		50/30	1 1	NJTransit ETT 601: November 6, 2011		TRUE
Main Line	17.5		60/30		NJTransit ETT 601: November 6, 2011		FALSE
Main Line	21.8		50/30	12/2/2011	NJTransit ETT 601: November 6, 2011		FALSE
Main Line	22.14		60/30		NJTransit ETT 601: November 6, 2011		FALSE
Main Line	22.7		40/30		NJTransit ETT 601: November 6, 2011		FALSE
Main Line	23.3		60/30		NJTransit ETT 601: November 6, 2011		FALSE
Main Line	23.8		70/40		NJTransit ETT 601: November 6, 2011		FALSE
Main Line	29		35/35		NJTransit ETT 601: November 6, 2011		FALSE
Main Line	30.66		45/40		NJTransit ETT 601: November 6, 2011		FALSE
Main Line	30.9		65/40		NJTransit ETT 601: November 6, 2011		TRUE
Montclair Line	8.97 9.1		25/10 55/30		NJTransit ETT 601: November 6, 2011		TRUE TRUE
Montclair Line Montclair Line	11.7		60/25		NJTransit ETT 601: November 6, 2011  NJTransit ETT 601: November 6, 2011		TRUE
Montclair-Boonton Line	12.03		45/25	_	NJTransit ETT 601: November 6, 2011		FALSE
Montclair-Boonton Line	12.03		60/25		NJTransit ETT 601: November 6, 2011		TRUE
Montclair-Boonton Line	15.5		35/25		NJTransit ETT 501: April 3, 2010		TRUE
Montclair-Boonton Line	16.4		60/25		NJTransit ETT 501: April 3, 2010		TRUE
Montclair-Boonton Line	17.3		35/25	1 1	NJTransit ETT 501: April 3, 2010		TRUE
Montclair-Boonton Line	17.8		60/25		NJTransit ETT 501: April 3, 2010		TRUE
Montclair-Boonton Line	21.2		30/25	12/1/2011	NJTransit ETT 501: April 3, 2010		FALSE

Line Name	From MP	То МР	Speed Limit	Date Modified	Source Crea	ation Date	Edited
Montclair-Boonton Line	21.5	25.6	70/35	12/1/2011	NJTransit ETT 501: April 3, 2010		TRUE
Montclair-Boonton Line	25.6	26.15	50/35	12/1/2011	NJTransit ETT 501: April 3, 2010		FALSE
Montclair-Boonton Line	26.15		60/35		NJTransit ETT 501: April 3, 2010		FALSE
Montclair-Boonton Line	26.7		55/35		NJTransit ETT 501: April 3, 2010		FALSE
Montclair-Boonton Line	27.76		60/35		NJTransit ETT 501: April 3, 2010		FALSE
Montclair-Boonton Line	28.76		50/35		NJTransit ETT 501: April 3, 2010		TRUE
Montclair-Boonton Line	28.8		50/35		NJTransit ETT 501: April 3, 2010		FALSE
Montclair-Boonton Line	29.7		60/35		NJTransit ETT 501: April 3, 2010		FALSE
Montclair-Boonton Line	33		55/35		NJTransit ETT 501: April 3, 2010		FALSE
Montclair-Boonton Line	33.34		60/35		NJTransit ETT 501: April 3, 2010		FALSE
Morristown Line Morristown Line	34.8		50/40		NJTransit ETT 501: April 3, 2010		TRUE
	36.1 38.1		55/35 25/15		NJTransit ETT 501: April 3, 2010 NJTransit ETT 501: April 3, 2010		TRUE TRUE
Morristown Line Morristown Line	35.9		30/20		NJTransit ETT 501: April 3, 2010		TRUE
Morristown Line	37.3		55/20		NJTransit ETT 501: April 3, 2010		TRUE
Morristown Line	38.6		55/40		NJTransit ETT 501: April 3, 2010		TRUE
Morristown Line	40.8		60/40		NJTransit ETT 501: April 3, 2010		TRUE
Morristown Line	43.8		55/40		NJTransit ETT 501: April 3, 2010		TRUE
Morristown Line	45.3		50/40		NJTransit ETT 501: April 3, 2010		TRUE
Morristown Line	48.6		30/20	· ·	NJTransit ETT 501: April 3, 2010		TRUE
Morristown Line	49.8		50/40		NJTransit ETT 501: April 3, 2010		TRUE
Morristown Line	50.8		55/40		NJTransit ETT 501: April 3, 2010		TRUE
Morristown Line	1		30/15		NJTransit ETT 501: April 3, 2010		TRUE
Morristown Line	2.64	6.6	75/60/15	10/19/2011	NJTransit ETT 501: April 3, 2010		TRUE
Morristown Line	6.6	7.19	55/15	10/19/2011	NJTransit ETT 501: April 3, 2010		TRUE
Morristown Line	7.19	7.8	30/15	10/19/2011	NJTransit ETT 501: April 3, 2010		TRUE
Morristown Line	7.8	8.9	55/15	10/19/2011	NJTransit ETT 501: April 3, 2010		TRUE
Morristown Line	8.9	9.1	35/15	10/19/2011	NJTransit ETT 501: April 3, 2010		TRUE
Morristown Line	9.1	11.9	60/35	10/19/2011	NJTransit ETT 501: April 3, 2010		TRUE
Morristown Line	11.9	16	70/35	10/19/2011	NJTransit ETT 501: April 3, 2010		TRUE
Morristown Line	16	16.5	60/35	10/19/2011	NJTransit ETT 501: April 3, 2010		TRUE
Morristown Line	16.5	19.4	50/25	10/19/2011	NJTransit ETT 501: April 3, 2010		TRUE
Morristown Line	19.4		45/25		NJTransit ETT 501: April 3, 2010		TRUE
Morristown Line	56.6		20/10			19/2011	TRUE
Morristown Line	20.1		50/35		NJTransit ETT 501: April 3, 2010		TRUE
Morristown Line	21.1		55/40		NJTransit ETT 501: April 3, 2010		TRUE
Morristown Line	23.5		70/40		NJTransit ETT 501: April 3, 2010		TRUE
Morristown Line	26.2		50/40	· ·	NJTransit ETT 501: April 3, 2010		TRUE
Morristown Line	26.5		60/40		NJTransit ETT 501: April 3, 2010		TRUE
Morristown Line	26.9		70/40		NJTransit ETT 501: April 3, 2010  NJTransit ETT 501: April 3, 2010		TRUE
Morristown Line	28.5 29.5		60/40 50/40		NJTransit ETT 501: April 3, 2010 NJTransit ETT 501: April 3, 2010		TRUE TRUE
Morristown Line Morristown Line	29.9		60/40		NJTransit ETT 501: April 3, 2010		TRUE
Morristown Line	33.6		50/40		NJTransit ETT 501: April 3, 2010		TRUE
Morristown Line	33.8		60/40		NJTransit ETT 501: April 3, 2010		TRUE
Morristown Line	34.1		60/35		NJTransit ETT 501: April 3, 2010		TRUE
Morristown Line	35.2		50/35		NJTransit ETT 501: April 3, 2010		TRUE
Morristown Line	34.4		40/40		NJTransit ETT 501: April 3, 2010		TRUE
N. Jersey Coast Ln (Mid)	22		60/30		NJTransit ETT 601: November 6, 2011		TRUE
N. Jersey Coast Ln (No.)	0	0.7	30/20	12/1/2011	NJTransit ETT 601: November 6, 2011		FALSE
N. Jersey Coast Ln (No.)	0.7		70/30		NJTransit ETT 601: November 6, 2011		TRUE
N. Jersey Coast Ln (No.)	1	4.6	75/30	12/1/2011	NJTransit ETT 601: November 6, 2011		TRUE
N. Jersey Coast Ln (No.)	4.6	5	65/30		NJTransit ETT 601: November 6, 2011		TRUE
N. Jersey Coast Ln (No.)	5.6	6.8	60/30	12/1/2011	NJTransit ETT 601: November 6, 2011		TRUE
N. Jersey Coast Ln (So.)	6.8		60/30		NJTransit ETT 601: November 6, 2011		TRUE
N. Jersey Coast Ln (So.)	8	10.2	80/30	12/1/2011	NJTransit ETT 601: November 6, 2011		FALSE
N. Jersey Coast Ln (So.)	10.2	10.5	70/30	12/1/2011	NJTransit ETT 601: November 6, 2011		FALSE
N. Jersey Coast Ln (So.)	10.5		80/30		NJTransit ETT 601: November 6, 2011		FALSE
N. Jersey Coast Ln (So.)	15.63		50/30		NJTransit ETT 601: November 6, 2011		FALSE
N. Jersey Coast Ln (So.)	16.2		60/30		NJTransit ETT 601: November 6, 2011		FALSE
N. Jersey Coast Ln (So.)	17.36		80/30		NJTransit ETT 601: November 6, 2011		FALSE
N. Jersey Coast Ln (So.)	19.75		35/30		NJTransit ETT 601: November 6, 2011		FALSE
N. Jersey Coast Ln (So.)	19.9		80/30		NJTransit ETT 601: November 6, 2011		TRUE
N. Jersey Coast Ln (So.)	22		25/10		NJTransit ETT 601: November 6, 2011		TRUE
N. Jersey Coast Ln (So.)	22.9		50/25		NJTransit ETT 601: November 6, 2011		TRUE
N. Jersey Coast Ln (So.)	23.4		60/25		NJTransit ETT 601: November 6, 2011		FALSE
N. Jersey Coast Ln (So.)	24.55	30.43	40/25	12/1/2011	NJTransit ETT 601: November 6, 2011		FALSE

Lingly Line				Speed	Date			
N.Jersey Coast Lin (So.)   30.43   36 (90/25   121/1/2011 N/Transl ETT 601 November 6, 2011   F. F. N.Jersey Coast Lin (So.)   38   38 (90/25   121/1/2011 N/Transl ETT 601 November 6, 2011   F. F. N.Jersey Coast Lin (So.)   38   38 (90/25   121/1/2011 N/Transl ETT 601 November 6, 2011   F. F. J. N.Jersey Coast Lin (So.)   38   39 (5/5   121/1/2011 N/Transl ETT 601 November 6, 2011   F. F. J.	Line_Name	From_MP	To_MP	Limit	Modified	Source	<b>Creation Date</b>	Edited
Numbers   Const   Co	- v	9			10/21/2011	Conrail ETT 9: June 20, 2011	10/21/2011	TRUE
Numbers   Constant   So   38   39   57   12   17   17   17   17   17   18   17   17		30.43						FALSE
Pascack Valley Line	, , ,							FALSE
Pascack Valley Line	, , ,			_				FALSE
Pascack Valley Line	,			_				FALSE
Pascack Valley Line	,							FALSE
Pascack Valley Line								TRUE
Pascack Valley Line						· · · · · · · · · · · · · · · · · · ·		TRUE
Passack National Branch  0. 16.15  107/17/2011 (cornal ETT 9.1 throw 20. 2011  FF Passack Brasimus Branch  1.6  34.15/15  107/17/2011 (cornal ETT 9.1 throw 20. 2011  FF Passack Brasimus Branch  1.6  34.15/15  107/17/2011 (cornal ETT 9.1 throw 20. 2011  FF Passack Brasimus Branch  1.6  1.7  1.9  Port Reading Secondary  0.4  1.5.9  0.0  0.4  1.5.9  0.0  0.4  1.5.9  0.0  0.4  1.5.9  0.0  0.4  1.5.9  0.0  0.4  1.5.9  0.0  0.4  1.5.9  0.0  0.4  1.5.9  0.0  0.4  1.5.9  0.0  0.4  1.5.9	•			_	1			FALSE FALSE
Passais, & Harsimus Branch  0				_				FALSE
Passais & Harsimus Branch         1.6         3.4 15/15         10/21/2011         Company Annual Content of the Passais & Harsimus Branch         1.6         3.4 17,30/30         10/21/2011         Company Annual Content of Passais & Harsimus Branch         1.6         1.9         30/30         10/21/2011         Company Annual Content of Passais Annual Content of Pass	,							FALSE
Passing k-Harsimus Branch						· · · · · · · · · · · · · · · · · · ·		FALSE
Port Reading Secondary 0 0.4 10.9 30 10/27/2011 Concell ETT 9. June 20. 2011				_	1 1			FALSE
Part Reading Secondary								FALSE
Port Reading Secondary   15.9   16.15   10/27/2011   Cornal ETT 9. June 20, 20.11   F. F. F. Fartan Valley Line   15.   15.   96/25   11/12/2011   MTranst ETT 601: November 6, 2011   F. F. F. Fartan Valley Line   15.9   34.37   83.17/040   11/12/2011   MTranst ETT 601: November 6, 2011   F.								FALSE
Sertian Valley Line			1			· · · · · · · · · · · · · · · · · · ·		FALSE
Rartan Valley Line								FALSE
Raritan Valley Line					1 1			FALSE
Sartian Valley Line								FALSE
Raritan Valley Line	•			_				FALSE
Raritan Valley Line	· · · · · · · · · · · · · · · · · · ·	35.6		_	11/12/2011	NJTransit ETT 601: November 6, 2011		TRUE
Rartian Valley Line	Raritan Valley Line	37	38.7	60/30	11/12/2011	NJTransit ETT 601: November 6, 2011		TRUE
Rartan Valley Line	Raritan Valley Line	38.7	49.9	70/40	11/12/2011	NJTransit ETT 601: November 6, 2011		TRUE
Rartian Valley Line	Raritan Valley Line	49.9	50.63	50/30	11/12/2011	NJTransit ETT 601: November 6, 2011		TRUE
River Line	Raritan Valley Line	50.63	52.22	60/30	11/12/2011	NJTransit ETT 601: November 6, 2011		TRUE
River Line	Raritan Valley Line	52.22	67	10/10	11/12/2011	NJTransit ETT 601: November 6, 2011		TRUE
River Line	River Line							TRUE
River Line								TRUE
River Line   10.9   18.8   50   11/14/2011   CSX Albany Division ETT #6: October 15, 2010   Ti					1 1			TRUE
Amboy Secondary								TRUE
Amboy Secondary			1					TRUE
Amboy Secondary 13.4 14 10 10/26/2011 Conrail ETT 9: June 20, 2011 FA Amboy Secondary 14 19 25 10/26/2011 Conrail ETT 9: June 20, 2011 10/21/2011 Ti Lehigh Line 10.5 11.4 30 10/21/2011 Conrail ETT 9: June 20, 2011 10/21/2011 Ti Lehigh Line 11.4 16.9 60/40 10/21/2011 Conrail ETT 9: June 20, 2011 10/21/2011 Ti Lehigh Line 16.9 35.8 50 10/21/2011 Conrail ETT 9: June 20, 2011 10/21/2011 Ti Lehigh Line 16.9 35.8 51 50 10/21/2011 Conrail ETT 9: June 20, 2011 10/21/2011 Ti Lehigh Line 51 53.6 50/40 10/25/2011 NS Harrisburg ETT 1: August 4, 2008 10/25/2011 Ti Lehigh Line 53.6 6.3 50 10/25/2011 NS Harrisburg ETT 1: August 4, 2008 10/25/2011 Ti Lehigh Line 63.6 63.5 50/30 10/25/2011 NS Harrisburg ETT 1: August 4, 2008 10/25/2011 Ti Lehigh Line 63.6 64.5 40 10/25/2011 NS Harrisburg ETT 1: August 4, 2008 10/25/2011 Ti Lehigh Line 63.6 64.5 40 10/25/2011 NS Harrisburg ETT 1: August 4, 2008 10/25/2011 Ti Lehigh Line 64.5 66 40/25 10/25/2011 NS Harrisburg ETT 1: August 4, 2008 10/25/2011 Ti Lehigh Line 64.5 66 60/25 10/25/2011 NS Harrisburg ETT 1: August 4, 2008 10/25/2011 Ti Lehigh Line 66 69.9 50 10/25/2011 NS Harrisburg ETT 1: August 4, 2008 10/25/2011 Ti Lehigh Line 66 69.9 50 10/25/2011 NS Harrisburg ETT 1: August 4, 2008 10/25/2011 Ti Lehigh Line 66 69.9 50 10/25/2011 NS Harrisburg ETT 1: August 4, 2008 10/25/2011 Ti Lehigh Line 66,9 72.2 40 10/25/2011 NS Harrisburg ETT 1: August 4, 2008 10/25/2011 Ti Lehigh Line 66,9 72.2 76.6 50 10/25/2011 NS Harrisburg ETT 1: August 4, 2008 10/25/2011 Ti Lehigh Line 72.2 76.6 50 10/25/2011 NS Harrisburg ETT 1: August 4, 2008 10/25/2011 Ti Lehigh Line 72.2 76.6 50 10/25/2011 NS Harrisburg ETT 1: August 4, 2008 10/25/2011 Ti Lehigh Line 72.2 76.6 50 10/25/2011 NS Harrisburg ETT 1: August 4, 2008 10/25/2011 Ti Lehigh Line 72.2 76.6 50 10/25/2011 NS Harrisburg ETT 1: August 4, 2008 10/25/2011 Ti National Docks Secondary 0 1 15 10/25/2011 Conrail ETT 9: June 20, 2011 10/25/2011 Ti National Docks Secondary 1 2.8 10 10/25/2011 Conrail ETT 9: June 20, 2011 10/25/2011 Ti National Docks Second	'							FALSE
Amboy Secondary	'				1 1			FALSE
Lehigh Line	'							FALSE FALSE
Lehigh Line	· ·						10/21/2011	TRUE
Lehigh Line 16.9 35.8 50 10/21/2011 Conrail ETT 9: June 20, 2011 10/21/2011 TI Lehigh Line 35.8 51 50 10/25/2011 NS Harrisburg ETT 1: August 4, 2008 10/25/2011 TI Lehigh Line 51 53.6 50/40 10/25/2011 NS Harrisburg ETT 1: August 4, 2008 10/25/2011 TI Lehigh Line 53.6 62.3 50 10/25/2011 NS Harrisburg ETT 1: August 4, 2008 10/25/2011 TI Lehigh Line 62.3 63.6 50/25 10/25/2011 NS Harrisburg ETT 1: August 4, 2008 10/25/2011 TI Lehigh Line 62.3 63.6 50/25 10/25/2011 NS Harrisburg ETT 1: August 4, 2008 10/25/2011 TI Lehigh Line 63.6 64.5 40 10/25/2011 NS Harrisburg ETT 1: August 4, 2008 10/25/2011 TI Lehigh Line 64.5 66 40/25 10/25/2011 NS Harrisburg ETT 1: August 4, 2008 10/25/2011 TI Lehigh Line 66 69.9 50 10/25/2011 NS Harrisburg ETT 1: August 4, 2008 10/25/2011 TI Lehigh Line 66 69.9 72.2 40 10/25/2011 NS Harrisburg ETT 1: August 4, 2008 10/25/2011 TI Lehigh Line 69.9 72.2 40 10/25/2011 NS Harrisburg ETT 1: August 4, 2008 10/25/2011 TI Lehigh Line 72.2 76.6 50 10/25/2011 NS Harrisburg ETT 1: August 4, 2008 10/25/2011 TI Lehigh Line 72.2 76.6 50 10/25/2011 NS Harrisburg ETT 1: August 4, 2008 10/25/2011 TI NAtional Docks Secondary 0 1 15 10/25/2011 NS Harrisburg ETT 1: August 4, 2008 10/25/2011 TI NATIONAL DOCKS Secondary 0 1 15 10/25/2011 NS Harrisburg ETT 1: August 4, 2008 10/25/2011 TI NATIONAL DOCKS Secondary 1 2.8 10 10/25/2011 Conrail ETT 9: June 20, 2011 10/25/2011 TI NATIONAL DOCKS Secondary 2.8 7.2 25 10/25/2011 Conrail ETT 9: June 20, 2011 10/25/2011 TI Southern Secondary 38.3 57.5 25 10/27/2011 Conrail ETT 9: June 20, 2011 10/25/2011 TI Southern Secondary 57.5 59 10 10/27/2011 Conrail ETT 9: June 20, 2011 10/25/2011 TI Southern Secondary 57.5 59 10 10/27/2011 Conrail ETT 9: June 20, 2011 10/27/2011 TI Southern Secondary 57.5 59 10 10/27/2011 Conrail ETT 9: June 20, 2011 10/27/2011 TI Southern Secondary 57.5 59 10 10/27/2011 Conrail ETT 9: June 20, 2011 10/27/2011 TI Southern Secondary 57.5 59 10 10/27/2011 Conrail ETT 9: June 20, 2011 10/27/2011 TI Mest Trenton Line 31.20 50.50 50/50 11/10/2011 CSX Albany						· · · · · · · · · · · · · · · · · · ·		TRUE
Lehigh Line         35.8         51         50         10/25/2011         NS Harrisburg ETT 1: August 4, 2008         10/25/2011         Ti           Lehigh Line         51         53.6         50/40         10/25/2011         NS Harrisburg ETT 1: August 4, 2008         10/25/2011         TI           Lehigh Line         63.6         62.3         50         10/25/2011         NS Harrisburg ETT 1: August 4, 2008         10/25/2011         TI           Lehigh Line         63.6         63.6         50/25         10/25/2011         NS Harrisburg ETT 1: August 4, 2008         10/25/2011         TI           Lehigh Line         63.6         64.5         40         10/25/2011         NS Harrisburg ETT 1: August 4, 2008         10/25/2011         TI           Lehigh Line         64.5         66         40/25         10/25/2011         NS Harrisburg ETT 1: August 4, 2008         10/25/2011         TI           Lehigh Line         66.9         9.0         10/25/2011         NS Harrisburg ETT 1: August 4, 2008         10/25/2011         TI           Lehigh Line         69.9         72.2         40         10/25/2011         NS Harrisburg ETT 1: August 4, 2008         10/25/2011         TI           Lehigh Line         72.2         76.6         50         10/25/2011				_			<u> </u>	TRUE
Lehigh Line         51         53.6         50/40         10/25/2011         NS Harrisburg ETT 1: August 4, 2008         10/25/2011         TI           Lehigh Line         53.6         62.3         50         10/25/2011         NS Harrisburg ETT 1: August 4, 2008         10/25/2011         TI           Lehigh Line         63.6         63.6         50/25         10/25/2011         NS Harrisburg ETT 1: August 4, 2008         10/25/2011         TI           Lehigh Line         63.6         64.5         40         10/25/2011         NS Harrisburg ETT 1: August 4, 2008         10/25/2011         TI           Lehigh Line         66.5         66         40/25         10/25/2011         NS Harrisburg ETT 1: August 4, 2008         10/25/2011         TI           Lehigh Line         66.6         69.9         50         10/25/2011         NS Harrisburg ETT 1: August 4, 2008         10/25/2011         TI           Lehigh Line         72.2         40         10/25/2011         NS Harrisburg ETT 1: August 4, 2008         10/25/2011         TI           Lehigh Line         72.2         76.6         50         10/25/2011         NS Harrisburg ETT 1: August 4, 2008         10/25/2011         TI           Lehigh Line         72.2         76.6         50         10/25/2011			1		<u> </u>	· · · · · · · · · · · · · · · · · · ·		TRUE
Lehigh Line         53.6         62.3         50         10/25/2011         NS Harrisburg ETT 1: August 4, 2008         10/25/2011         TI           Lehigh Line         62.3         63.6         50/25         10/25/2011         NS Harrisburg ETT 1: August 4, 2008         10/25/2011         TI           Lehigh Line         63.6         64.5         40         10/25/2011         NS Harrisburg ETT 1: August 4, 2008         10/25/2011         TI           Lehigh Line         66.5         66         40/25         10/25/2011         NS Harrisburg ETT 1: August 4, 2008         10/25/2011         TI           Lehigh Line         66.6         69.9         50         10/25/2011         NS Harrisburg ETT 1: August 4, 2008         10/25/2011         TI           Lehigh Line         69.9         72.2         40         10/25/2011         NS Harrisburg ETT 1: August 4, 2008         10/25/2011         TI           Lehigh Line         69.9         72.2         40         10/25/2011         NS Harrisburg ETT 1: August 4, 2008         10/25/2011         TI           Lehigh Line         69.9         72.2         40         10/25/2011         NS Harrisburg ETT 1: August 4, 2008         10/25/2011         TI           Lehigh Line         69.9         72.2         40 <t< td=""><td></td><td></td><td></td><td></td><td></td><td><u> </u></td><td></td><td>TRUE</td></t<>						<u> </u>		TRUE
Lehigh Line         62.3         63.6         50/25         10/25/2011         NS Harrisburg ETT 1: August 4, 2008         10/25/2011         TI           Lehigh Line         63.6         64.5         40         10/25/2011         NS Harrisburg ETT 1: August 4, 2008         10/25/2011         TI           Lehigh Line         64.5         66         40/25         10/25/2011         NS Harrisburg ETT 1: August 4, 2008         10/25/2011         TI           Lehigh Line         66.6         69.9         72.2         40         10/25/2011         NS Harrisburg ETT 1: August 4, 2008         10/25/2011         TI           Lehigh Line         69.9         72.2         40         10/25/2011         NS Harrisburg ETT 1: August 4, 2008         10/25/2011         TI           Lehigh Line         72.2         76.6         50         10/25/2011         NS Harrisburg ETT 1: August 4, 2008         10/25/2011         TI           Lehigh Line         72.2         76.6         50         10/25/2011         NS Harrisburg ETT 1: August 4, 2008         10/25/2011         TI           Lehigh Line         69.9         72.2         76.6         50         10/25/2011         NS Harrisburg ETT 1: August 4, 2008         10/25/2011         TI         10/25/2011         TI         10/25/2011				, -			<u> </u>	TRUE
Lehigh Line         63.6         64.5         40         10/25/2011         NS Harrisburg ETT 1: August 4, 2008         10/25/2011         TI           Lehigh Line         64.5         66 40/25         10/25/2011         NS Harrisburg ETT 1: August 4, 2008         10/25/2011         TI           Lehigh Line         66         69.9         50         10/25/2011         NS Harrisburg ETT 1: August 4, 2008         10/25/2011         TI           Lehigh Line         69.9         72.2         40         10/25/2011         NS Harrisburg ETT 1: August 4, 2008         10/25/2011         TI           Lehigh Line         72.2         76.6         50         10/25/2011         NS Harrisburg ETT 1: August 4, 2008         10/25/2011         TI           Lehigh Line         72.2         76.6         50         10/25/2011         NS Harrisburg ETT 1: August 4, 2008         10/25/2011         TI           Lehigh Line         72.2         76.6         50         10/25/2011         Conrail ETT 9: June 20, 2011         10/25/2011         TI           National Docks Secondary         1         2.8         10         10/25/2011         Conrail ETT 9: June 20, 2011         10/25/2011         TI           National Docks Secondary         3.8.3         57.5         59         10								TRUE
Lehigh Line         66         69.9         50         10/25/2011         NS Harrisburg ETT 1: August 4, 2008         10/25/2011         TI           Lehigh Line         69.9         72.2         40         10/25/2011         NS Harrisburg ETT 1: August 4, 2008         10/25/2011         TI           Lehigh Line         72.2         76.6         50         10/25/2011         NS Harrisburg ETT 1: August 4, 2008         10/25/2011         TI           National Docks Secondary         0         1         15         10/25/2011         Conrail ETT 9: June 20, 2011         10/25/2011         TI           National Docks Secondary         1         2.8         10         10/25/2011         Conrail ETT 9: June 20, 2011         10/25/2011         TI           Southern Secondary         2.8         7.2         25         10/25/2011         Conrail ETT 9: June 20, 2011         10/25/2011         TI           Southern Secondary         38.3         57.5         25         10/27/2011         Conrail ETT 9: June 20, 2011         10/27/2011         TI           Southern Secondary         57.5         59         10         10/27/2011         Conrail ETT 9: June 20, 2011         10/27/2011         TI           Southern Secondary         59         65.9         25         1								TRUE
Lehigh Line         69.9         72.2         40         10/25/2011         NS Harrisburg ETT 1: August 4, 2008         10/25/2011         Til           Lehigh Line         72.2         76.6         50         10/25/2011         NS Harrisburg ETT 1: August 4, 2008         10/25/2011         Til           National Docks Secondary         0         1 15         10/25/2011         Conrail ETT 9: June 20, 2011         10/25/2011         Til           National Docks Secondary         1         2.8         10         10/25/2011         Conrail ETT 9: June 20, 2011         10/25/2011         Til           National Docks Secondary         2.8         7.2         25         10/25/2011         Conrail ETT 9: June 20, 2011         10/25/2011         Til           National Docks Secondary         38.3         57.5         25         10/25/2011         Conrail ETT 9: June 20, 2011         10/25/2011         Til           Southern Secondary         57.5         59         10         10/27/2011         Conrail ETT 9: June 20, 2011         10/27/2011         Til           Southern Secondary         59         65.9         25         10/27/2011         Conrail ETT 9: June 20, 2011         10/27/2011         Til           West Trenton Line         31.207         32.6         60/40	Lehigh Line	64.5	66	40/25	10/25/2011	NS Harrisburg ETT 1: August 4, 2008	10/25/2011	TRUE
Lehigh Line         72.2         76.6         50         10/25/2011         NS Harrisburg ETT 1: August 4, 2008         10/25/2011         TI           National Docks Secondary         0         1         15         10/25/2011         Conrail ETT 9: June 20, 2011         10/25/2011         TI           National Docks Secondary         1         2.8         10         10/25/2011         Conrail ETT 9: June 20, 2011         10/25/2011         TI           National Docks Secondary         2.8         7.2         25         10/25/2011         Conrail ETT 9: June 20, 2011         10/25/2011         TI           Southern Secondary         38.3         57.5         25         10/27/2011         Conrail ETT 9: June 20, 2011         10/27/2011         TI           Southern Secondary         57.5         59         10         10/27/2011         Conrail ETT 9: June 20, 2011         10/27/2011         TI           Southern Secondary         59         65.9         25         10/27/2011         Conrail ETT 9: June 20, 2011         10/27/2011         TI           West Trenton Line         31.207         32.6         60/40         11/10/2011         CSX Albany Division ETT #6: October 15, 2010         11/10/2011         TI           Waterfront Connection (Reverse Kearny)         0.4	Lehigh Line	66	69.9	50	10/25/2011	NS Harrisburg ETT 1: August 4, 2008	10/25/2011	TRUE
National Docks Secondary         0         1         15         10/25/2011         Conrail ETT 9: June 20, 2011         10/25/2011         Till           National Docks Secondary         1         2.8         10         10/25/2011         Conrail ETT 9: June 20, 2011         10/25/2011         Till           National Docks Secondary         2.8         7.2         25         10/25/2011         Conrail ETT 9: June 20, 2011         10/25/2011         Till           Southern Secondary         38.3         57.5         25         10/27/2011         Conrail ETT 9: June 20, 2011         10/27/2011         Till           Southern Secondary         57.5         59         10         10/27/2011         Conrail ETT 9: June 20, 2011         10/27/2011         Till           Southern Secondary         59         65.9         25         10/27/2011         Conrail ETT 9: June 20, 2011         10/27/2011         Till           Southern Secondary         59         65.9         25         10/27/2011         Conrail ETT 9: June 20, 2011         10/27/2011         Till           West Trenton Line         31.207         32.6         60/40         11/10/2011         CSX Albany Division ETT #6: October 15, 2010         11/10/2011         Till           Waterfront Connection (Reverse Kearny)         0.4	Lehigh Line	69.9	72.2	40	10/25/2011	NS Harrisburg ETT 1: August 4, 2008	10/25/2011	TRUE
National Docks Secondary         1         2.8         10         10/25/2011         Conrail ETT 9: June 20, 2011         10/25/2011         Ti           National Docks Secondary         2.8         7.2         25         10/25/2011         Conrail ETT 9: June 20, 2011         10/25/2011         Ti           Southern Secondary         38.3         57.5         25         10/27/2011         Conrail ETT 9: June 20, 2011         10/27/2011         Ti           Southern Secondary         57.5         59         10         10/27/2011         Conrail ETT 9: June 20, 2011         10/27/2011         Ti           Southern Secondary         59         65.9         25         10/27/2011         Conrail ETT 9: June 20, 2011         10/27/2011         Ti           West Trenton Line         31.207         32.6         60/40         11/10/2011         CSX Albany Division ETT #6: October 15, 2010         11/10/2011         Ti           Waterfront Connection (Reverse Kearny)         0         0.4         45/20         11/14/2011         NJTransit ETT 601: November 6, 2011         11/14/2011         Ti           Waterfront Connection (Reverse Kearny)         0.6         40/20         11/14/2011         NJTransit ETT 601: November 6, 2011         11/14/2011         Ti           Waterfront Connection (Reverse Kearny) </td <td>Lehigh Line</td> <td>72.2</td> <td>76.6</td> <td>50</td> <td>10/25/2011</td> <td>NS Harrisburg ETT 1: August 4, 2008</td> <td>10/25/2011</td> <td>TRUE</td>	Lehigh Line	72.2	76.6	50	10/25/2011	NS Harrisburg ETT 1: August 4, 2008	10/25/2011	TRUE
National Docks Secondary         2.8         7.2         25         10/25/2011         Conrail ETT 9: June 20, 2011         10/25/2011         Ti           Southern Secondary         38.3         57.5         25         10/27/2011         Conrail ETT 9: June 20, 2011         10/27/2011         Ti           Southern Secondary         57.5         59         10         10/27/2011         Conrail ETT 9: June 20, 2011         10/27/2011         Ti           Southern Secondary         59         65.9         25         10/27/2011         Conrail ETT 9: June 20, 2011         10/27/2011         Ti           West Trenton Line         31.207         32.6         60/40         11/10/2011         CSX Albany Division ETT #6: October 15, 2010         11/10/2011         Ti           Waterfront Connection (Reverse Kearny)         0         0.4         45/20         11/14/2011         NJTransit ETT 601: November 6, 2011         11/14/2011         Ti           Waterfront Connection (Reverse Kearny)         0.6         0.8         45/20         11/14/2011         NJTransit ETT 601: November 6, 2011         11/14/2011         Ti           Waterfront Connection (Reverse Kearny)         0.6         0.8         45/20         11/14/2011         Amtrak Northeast Corridor ETT 4: November 7, 2011         11/14/2011         Ti	National Docks Secondary	0	1	15	10/25/2011	Conrail ETT 9: June 20, 2011	10/25/2011	TRUE
Southern Secondary         38.3         57.5         25         10/27/2011         Conrail ETT 9: June 20, 2011         10/27/2011         TI           Southern Secondary         57.5         59         10         10/27/2011         Conrail ETT 9: June 20, 2011         10/27/2011         TI           Southern Secondary         59         65.9         25         10/27/2011         Conrail ETT 9: June 20, 2011         10/27/2011         TI           West Trenton Line         31.207         32.6         60/40         11/10/2011         CSX Albany Division ETT #6: October 15, 2010         11/10/2011         TI           Waterfront Connection (Reverse Kearny)         0         0.4         45/20         11/14/2011         NJTransit ETT 601: November 6, 2011         11/14/2011         TI           Waterfront Connection (Reverse Kearny)         0.6         0.8         45/20         11/14/2011         NJTransit ETT 601: November 6, 2011         11/14/2011         TI           Waterfront Connection (Reverse Kearny)         0.6         0.8         45/20         11/14/2011         NJTransit ETT 601: November 6, 2011         11/14/2011         TI           Northeast Corridor Line         1.2         3.1         60         11/14/2011         Amtrak Northeast Corridor ETT 4: November 7, 2011         11/14/2011         TI	National Docks Secondary	1	2.8	10	10/25/2011	Conrail ETT 9: June 20, 2011	10/25/2011	TRUE
Southern Secondary         57.5         59 10         10/27/2011 Conrail ETT 9: June 20, 2011         10/27/2011 TI           Southern Secondary         59 65.9 25         10/27/2011 Conrail ETT 9: June 20, 2011         10/27/2011 TI           West Trenton Line         31.207 32.6 60/40 11/10/2011 CSX Albany Division ETT #6: October 15, 2010 11/10/2011 TI           West Trenton Line         32.6 57.3 50/50 11/10/2011 CSX Albany Division ETT #6: October 15, 2010 11/10/2011 TI           Waterfront Connection (Reverse Kearny)         0 0.4 45/20 11/14/2011 NJTransit ETT 601: November 6, 2011 11/14/2011 TI           Waterfront Connection (Reverse Kearny)         0.4 0/20 11/14/2011 NJTransit ETT 601: November 6, 2011 11/14/2011 TI           Waterfront Connection (Reverse Kearny)         0.6 0.8 45/20 11/14/2011 NJTransit ETT 601: November 6, 2011 11/14/2011 11/14/2011 TI           Northeast Corridor Line         1.2 3.1 60 11/14/2011 Amtrak Northeast Corridor ETT 4: November 7, 2011 11/14/2011 TI           Northeast Corridor Line         3.1 7.7 90 11/14/2011 Amtrak Northeast Corridor ETT 4: November 7, 2011 11/14/2011 TI		2.8						TRUE
Southern Secondary         59         65.9         25         10/27/2011         Conrail ETT 9: June 20, 2011         10/27/2011         Ti           West Trenton Line         31.207         32.6         60/40         11/10/2011         CSX Albany Division ETT #6: October 15, 2010         11/10/2011         Ti           West Trenton Line         32.6         57.3         50/50         11/10/2011         CSX Albany Division ETT #6: October 15, 2010         11/10/2011         Ti           Waterfront Connection (Reverse Kearny)         0         0.4         45/20         11/14/2011         NJTransit ETT 601: November 6, 2011         11/14/2011         Ti           Waterfront Connection (Reverse Kearny)         0.4         0.6         40/20         11/14/2011         NJTransit ETT 601: November 6, 2011         11/14/2011         Ti           Waterfront Connection (Reverse Kearny)         0.6         0.8         45/20         11/14/2011         NJTransit ETT 601: November 6, 2011         11/14/2011         Ti           Northeast Corridor Line         1.2         3.1         60         11/14/2011         Amtrak Northeast Corridor ETT 4: November 7, 2011         11/14/2011         Ti           Northeast Corridor Line         3.1         7.7         90         11/14/2011         Amtrak Northeast Corridor ETT 4: November 7, 2011	Southern Secondary	38.3						TRUE
West Trenton Line         31.207         32.6 60/40         11/10/2011         CSX Albany Division ETT #6: October 15, 2010         11/10/2011         TR           West Trenton Line         32.6 57.3 50/50         11/10/2011         CSX Albany Division ETT #6: October 15, 2010         11/10/2011         TR           Waterfront Connection (Reverse Kearny)         0 0.4 45/20         11/14/2011         NJTransit ETT 601: November 6, 2011         11/14/2011         TR           Waterfront Connection (Reverse Kearny)         0.4 0.6 40/20         11/14/2011         NJTransit ETT 601: November 6, 2011         11/14/2011         TR           Waterfront Connection (Reverse Kearny)         0.6 0.8 45/20         11/14/2011         NJTransit ETT 601: November 6, 2011         11/14/2011         TR           Northeast Corridor Line         1.2 3.1 60         11/14/2011         Amtrak Northeast Corridor ETT 4: November 7, 2011         11/14/2011         TR           Northeast Corridor Line         3.1 7.7 90         11/14/2011         Amtrak Northeast Corridor ETT 4: November 7, 2011         11/14/2011         TR	· · · · · · · · · · · · · · · · · · ·							TRUE
West Trenton Line         32.6         57.3         50/50         11/10/2011         CSX Albany Division ETT #6: October 15, 2010         11/10/2011         Ti           Waterfront Connection (Reverse Kearny)         0         0.4         45/20         11/14/2011         NJTransit ETT 601: November 6, 2011         11/14/2011         Ti           Waterfront Connection (Reverse Kearny)         0.4         0.6         40/20         11/14/2011         NJTransit ETT 601: November 6, 2011         11/14/2011         Ti           Waterfront Connection (Reverse Kearny)         0.6         0.8         45/20         11/14/2011         NJTransit ETT 601: November 6, 2011         11/14/2011         Ti           Northeast Corridor Line         1.2         3.1         60         11/14/2011         Amtrak Northeast Corridor ETT 4: November 7, 2011         11/14/2011         Ti           Northeast Corridor Line         3.1         7.7         90         11/14/2011         Amtrak Northeast Corridor ETT 4: November 7, 2011         11/14/2011         Ti								TRUE
Waterfront Connection (Reverse Kearny)         0         0.4         45/20         11/14/2011         NJTransit ETT 601: November 6, 2011         11/14/2011         TI           Waterfront Connection (Reverse Kearny)         0.4         0.6         40/20         11/14/2011         NJTransit ETT 601: November 6, 2011         11/14/2011         TI           Waterfront Connection (Reverse Kearny)         0.6         0.8         45/20         11/14/2011         NJTransit ETT 601: November 6, 2011         11/14/2011         TI           Northeast Corridor Line         1.2         3.1         60         11/14/2011         Amtrak Northeast Corridor ETT 4: November 7, 2011         11/14/2011         TI           Northeast Corridor Line         3.1         7.7         90         11/14/2011         Amtrak Northeast Corridor ETT 4: November 7, 2011         11/14/2011         TI				-				TRUE
(Reverse Kearny)       0       0.4       45/20       11/14/2011       NJTransit ETT 601: November 6, 2011       11/14/2011       TI         Waterfront Connection (Reverse Kearny)       0.4       0.6       40/20       11/14/2011       NJTransit ETT 601: November 6, 2011       11/14/2011       TI         Waterfront Connection (Reverse Kearny)       0.6       0.8       45/20       NJTransit ETT 601: November 6, 2011       11/14/2011       TI         Northeast Corridor Line       1.2       3.1       60       11/14/2011       Amtrak Northeast Corridor ETT 4: November 7, 2011       11/14/2011       TI         Northeast Corridor Line       3.1       7.7       90       11/14/2011       Amtrak Northeast Corridor ETT 4: November 7, 2011       11/14/2011       TI	West Trenton Line	32.6	57.3	50/50	11/10/2011	CSX Albany Division ETT #6: October 15, 2010	11/10/2011	TRUE
(Reverse Kearny)       0       0.4 45/20       NJTransit ETT 601: November 6, 2011       11/14/2011       Ti         Waterfront Connection (Reverse Kearny)       0.4       0.6 40/20       NJTransit ETT 601: November 6, 2011       11/14/2011       Ti         Waterfront Connection (Reverse Kearny)       0.6       0.8 45/20       NJTransit ETT 601: November 6, 2011       11/14/2011       Ti         Northeast Corridor Line       1.2       3.1 60       11/14/2011       Amtrak Northeast Corridor ETT 4: November 7, 2011       11/14/2011       Ti         Northeast Corridor Line       3.1       7.7 90       11/14/2011       Amtrak Northeast Corridor ETT 4: November 7, 2011       11/14/2011       Ti	Waterfront Connection				11/14/2011			
(Reverse Kearny)       0.4       0.6       40/20       NJTransit ETT 601: November 6, 2011       11/14/2011       Ti         Waterfront Connection (Reverse Kearny)       0.6       0.8       45/20       NJTransit ETT 601: November 6, 2011       11/14/2011       Ti         Northeast Corridor Line       1.2       3.1       60       11/14/2011       Amtrak Northeast Corridor ETT 4: November 7, 2011       11/14/2011       Ti         Northeast Corridor Line       3.1       7.7       90       11/14/2011       Amtrak Northeast Corridor ETT 4: November 7, 2011       11/14/2011       Ti	(Reverse Kearny)	0	0.4	45/20	, ,====	NJTransit ETT 601: November 6, 2011	11/14/2011	TRUE
(Reverse Kearny)       0.4       0.6       40/20       NJTransit ETT 601: November 6, 2011       11/14/2011       Ti         Waterfront Connection (Reverse Kearny)       0.6       0.8       45/20       NJTransit ETT 601: November 6, 2011       11/14/2011       Ti         Northeast Corridor Line       1.2       3.1       60       11/14/2011       Amtrak Northeast Corridor ETT 4: November 7, 2011       11/14/2011       Ti         Northeast Corridor Line       3.1       7.7       90       11/14/2011       Amtrak Northeast Corridor ETT 4: November 7, 2011       11/14/2011       Ti	Waterfront Connection				11/14/2011			
Waterfront Connection (Reverse Kearny)         0.6         0.8 45/20         11/14/2011         NJTransit ETT 601: November 6, 2011         11/14/2011         TI           Northeast Corridor Line         1.2         3.1 60         11/14/2011         Amtrak Northeast Corridor ETT 4: November 7, 2011         11/14/2011         TI           Northeast Corridor Line         3.1         7.7 90         11/14/2011         Amtrak Northeast Corridor ETT 4: November 7, 2011         11/14/2011         TI		0.4	0.6	40/20	11/14/2011		11/14/2011	TRUE
(Reverse Kearny)         0.6         0.8         45/20         NJTransit ETT 601: November 6, 2011         11/14/2011         TI           Northeast Corridor Line         1.2         3.1         60         11/14/2011         Amtrak Northeast Corridor ETT 4: November 7, 2011         11/14/2011         TI           Northeast Corridor Line         3.1         7.7         90         11/14/2011         Amtrak Northeast Corridor ETT 4: November 7, 2011         11/14/2011         TI	,,	0.4	0.0	.0,20			22, 23, 2011	
Northeast Corridor Line         1.2         3.1         60         11/14/2011         Amtrak Northeast Corridor ETT 4: November 7, 2011         11/14/2011         TI           Northeast Corridor Line         3.1         7.7         90         11/14/2011         Amtrak Northeast Corridor ETT 4: November 7, 2011         11/14/2011         TI				45/00	11/14/2011		44/44/2000	TR:
Northeast Corridor Line 3.1 7.7 90 11/14/2011 Amtrak Northeast Corridor ETT 4: November 7, 2011 11/14/2011 TI					44/44/221			TRUE
								TRUE
Northeast Corridor Line   $/./$   8.3 60   $ 11/14/2011$  Amtrak Northeast Corridor ETT 4: November 7, $ 11/14/2011$   Ti								TRUE
			1					TRUE TRUE

			Speed	Date			
Line_Name	From_MP	To_MP	Limit	Modified	Source	<b>Creation Date</b>	Edited
Northeast Corridor Line	7.8	8.5	45/35	11/14/2011	Amtrak Northeast Corridor ETT 4: November 7, 2011	11/14/2011	TRUE
Northeast Corridor Line	8.5	9	35	11/14/2011	Amtrak Northeast Corridor ETT 4: November 7, 2011	11/14/2011	TRUE
Northeast Corridor Line	9	10.5	70	11/14/2011	Amtrak Northeast Corridor ETT 4: November 7, 2011	11/14/2011	TRUE
Northeast Corridor Line	10.5	14.7	110/90/8	11/14/2011	Amtrak Northeast Corridor ETT 4: November 7, 2011	11/14/2011	TRUE
Northeast Corridor Line	14.7	19.7	125/90/7	11/14/2011	Amtrak Northeast Corridor ETT 4: November 7, 2011	11/14/2011	TRUE
Northeast Corridor Line	19.7	26	110/90	11/14/2011	Amtrak Northeast Corridor ETT 4: November 7, 2011	11/14/2011	TRUE
Northeast Corridor Line	26	28	110/100	11/14/2011	Amtrak Northeast Corridor ETT 4: November 7, 2011	11/14/2011	TRUE
Northeast Corridor Line	28	32.8	125/100	11/14/2011	Amtrak Northeast Corridor ETT 4: November 7, 2011	11/14/2011	TRUE
Northeast Corridor Line	32.8	55.7	135/110	11/14/2011	Amtrak Northeast Corridor ETT 4: November 7, 2011	11/14/2011	TRUE
Northeast Corridor Line	55.7	57.7	110/80	11/14/2011	Amtrak Northeast Corridor ETT 4: November 7, 2011	11/14/2011	TRUE
Montclair-Boonton Line	13.7	14	40/25	12/1/2011	NJTransit ETT 601: November 6, 2011	12/1/2011	TRUE
Montclair-Boonton Line	14	15.5	60/25	12/1/2011	NJTransit ETT 601: November 6, 2011	12/1/2011	TRUE
Washington Secondary	58	79.7	25	2/9/2012	NS Harrisburg ETT 1: August 4, 2008	2/9/2012	TRUE
Washington Secondary	79.7	80.2	10	2/9/2012	NS Harrisburg ETT 1: August 4, 2008	2/9/2012	TRUE
Northern Branch	6	5.4	15	2/16/2012	Conrail ETT 9: June 20, 2011	2/16/2012	TRUE
Northern Branch	5.4	4.6	15	2/16/2012	Conrail ETT 9: June 20, 2011	2/16/2012	TRUE
Northern Branch	4.6	1.6	30	2/16/2012	Conrail ETT 9: June 20, 2011	2/16/2012	TRUE

## Trackage Rights

					Date	
Line Name	From MP	То МР	Trackage Rights	Edited	Modified	Source
Bergen County Line	4.3	19	NS Trackage Rights	TRUE	3/1/2012	NJTransit ETT 601: November 6, 2011
Pascack Valley Line	7.7	31.3	NS Trackage Rights	TRUE	3/1/2012	NJTransit ETT 601: November 6, 2011
Raritan Industrial	19.9	25.7	Shared Trackage Rights	TRUE	3/1/2012	Conrail ETT 9: June 20, 2011
Montclair Line	8.97	12.9	NS Trackage Rights	TRUE	3/1/2012	NJTransit ETT 601: November 6, 2011
Raritan Valley Line	14.717	60.1	NS Trackage Rights	TRUE	3/1/2012	NJTransit ETT 601: November 6, 2011
Perth Amboy Running Trk 2	26.48	29.69	Shared Trackage Rights	TRUE	3/1/2012	Conrail ETT 9: June 20, 2011
Northeast Corridor Line	-1.396	57.7	Conrail Trackage Rights	TRUE	3/1/2012	Amtrak Northeast Corridor ETT 4: November 7, 2011
N. Jersey Coast Ln (No.)	0	6.7	Conrail Trackage Rights	TRUE	3/1/2012	NJTransit ETT 601: November 6, 2011
N. Jersey Coast Ln (So.)	0	38.1	Conrail Trackage Rights	TRUE	3/1/2012	NJTransit ETT 601: November 6, 2011
N. Jersey Coast Ln (Mid)	20.1	22	Conrail Trackage Rights	TRUE	3/1/2012	NJTransit ETT 601: November 6, 2011
Bayonne Line	1.902	7	Shared Trackage Rights	TRUE	3/1/2012	Conrail ETT 9: June 20, 2011
Gladstone Line	20.1	42.2	NS Trackage Rights	TRUE	3/1/2012	NJTransit ETT 601: November 6, 2011
Morristown Line	1	58	NS Trackage Rights	TRUE	3/1/2012	NJTransit ETT 601: November 6, 2011
Morristown Line	1	58	M & E Trackage Rights	TRUE	3/1/2012	NJTransit ETT 601: November 6, 2011
Montclair-Boonton Line	11.7	34	NS Trackage Rights	TRUE	3/1/2012	NJTransit ETT 601: November 6, 2011
Montclair-Boonton Line	11.7	34	M & E Trackage Rights	TRUE	3/1/2012	NJTransit ETT 601: November 6, 2011
Main Line	2.2	30.1	NS Trackage Rights	TRUE	3/1/2012	NJTransit ETT 601: November 6, 2011
Main Line	2.2	30.1	M & E Trackage Rights	TRUE	3/1/2012	NJTransit ETT 601: November 6, 2011
Bergen County Line	4.3	19	M & E Trackage Rights	TRUE	3/1/2012	NJTransit ETT 601: November 6, 2011
Pleasantville Industrial	0	0	SRNJ operates over the bridge	FALSE	3/1/2012	
Cape May Branch	53.2	80.1	NJ Transit Trackage Rights	FALSE	3/1/2012	
Lehigh Line	11.4	16.9	NJ Transit Trackage Rights	TRUE	3/1/2012	NJTransit ETT 601: November 6, 2011
Northeast Corridor Line	-1.396	57.7	NJ Transit Trackage Rights	TRUE	3/1/2012	Amtrak Northeast Corridor ETT 4: November 7, 2011
West Trenton Line	31.207	32.5	SEPTA Trackage Rights	TRUE	3/1/2012	CSX Albany Division ETT #6: October 15, 2010

#### Weight Limits

Line Name	From MP	To MP	Weight Limit	Comments	Date Modified	Source	Creation Date	Edited
Lehigh Line	9	35.8	286,000	NS	10/21/2011	Conrail ETT 9: June 20, 2011		TRUE
Bergen County Line	19	4.3	263,000	NJT/NS	12/2/2011	NJTransit ETT 601: November 6, 2011		FALSE
Chemical Coast Secondary	1.4	20	286,000	System Instruction EQ-12 applies	10/26/2011	Conrail ETT 9: June 20, 2011		FALSE
Chemical Coast Secondary	1.4	20	286,000	ConRail	10/26/2011	Conrail ETT 9: June 20, 2011		TRUE
Gladstone Line	42.2	20	263,000	NJT/NS	12/1/2011	NJTransit ETT 601: November 6, 2011		FALSE
Main Line	31.3	2.2	263,000	NJT/NS	12/2/2011	NJTransit ETT 601: November 6, 2011		FALSE
Montclair-Boonton Line	34	9	263,000	NJT/NS	12/1/2011	NJTransit ETT 601: November 6, 2011		TRUE
Morristown Line	1	58	263,000	NJT/NS	10/19/2011	NJTransit ETT 501: April 3, 2010		TRUE
N. Jersey Coast Ln (Mid)	20.175	22.006	263,000	NJT/AMTRAK/ConRail	12/1/2011	NJTransit ETT 601: November 6, 2011		FALSE
N. Jersey Coast Ln (No.)	20.175	22.006	263,000	AMTRAK/NJT	12/1/2011	NJTransit ETT 601: November 6, 2011		FALSE
N. Jersey Coast Ln (So.)	0	38.1	263,000	NJT	12/1/2011	NJTransit ETT 601: November 6, 2011		FALSE
Northeast Corridor Line	88	1	263,000	NJT/AMTRAK/ConRail	2/15/2012	Amtrak Northeast Corridor ETT 4: November 7, 2011		FALSE
Pascack Valley Line	31.291	7.668	263,000	NJT/NS	12/5/2011	NJTransit ETT 601: November 6, 2011		FALSE
Passaic & Harsimus Branch	0	7.7	286,000	Sys. Inst. EQ-12 applies E: 286,000 lbs authorized	10/21/2011	Conrail ETT 9: June 20, 2011		FALSE
Port Reading Secondary	0	16	273,000	ConRail	10/27/2011	Conrail ETT 9: June 20, 2011		TRUE
Raritan Valley Line	30	66.6	263,000	NJT/NS	11/12/2011	NJTransit ETT 601: November 6, 2011		TRUE
Raritan Valley Line	15.1	30	263,000	NJT/AMTRAK/ConRail	11/12/2011	NJTransit ETT 601: November 6, 2011		FALSE
River Line	0	0	286,000	CSXT	12/15/2012	CSX Albany Division ETT #6: October 15, 2010		FALSE
Southern Secondary	38.3	65.9	263,000			Conrail ETT 9: June 20, 2011		TRUE
Amboy Secondary	0.2	19	263,000	ConRail	10/26/2011	Conrail ETT 9: June 20, 2011		TRUE
Lehigh Line	35.8	76.65	286,000	NS	10/25/2011	NS Harrisburg ETT 1: August 4, 2008	10/25/2011	TRUE
National Docks Secondary	0	7.2	286,000		10/25/2011	Conrail ETT 9: June 20, 2011	10/25/2011	TRUE
West Trenton Line	31.207	57.731	286,000		11/10/2011	CSX Albany Division ETT #6: October 15, 2010	11/10/2011	TRUE
Northern Branch	1.6	6	286,000	ConRail	2/16/2012	Conrail ETT 9: June 20, 2011	2/16/2012	TRUE

			Date		Creation	
Line Name	MP	Structure_Name	Modified	Source	Date	Edited
Lehigh Line		Locust Ave		Conrail Philadelphia Division Track Chart 1999	_	FALSE
Lehigh Line		Pedestrian Tunnel		Conrail Philadelphia Division Track Chart 1999	_	FALSE
Lehigh Line		Chestnut Street		Conrail Philadelphia Division Track Chart 1999		FALSE
Lehigh Line		Galloping Hill Road		Conrail Philadelphia Division Track Chart 1999		FALSE
Lehigh Line	-	Under Crossing		Conrail Philadelphia Division Track Chart 1999		FALSE
Lehigh Line		Morris Ave		Conrail Philadelphia Division Track Chart 1999		FALSE
Lehigh Line		Elizabeth River		Conrail Philadelphia Division Track Chart 1999		TRUE
Lehigh Line	_	Long Ave		Conrail Philadelphia Division Track Chart 1999		FALSE
Lehigh Line	-	Route 22		Conrail Philadelphia Division Track Chart 1999		FALSE
Lehigh Line	_	Meeker Ave		Conrail Philadelphia Division Track Chart 1999		FALSE
Lehigh Line		Frelinhuysen Ave		Conrail Philadelphia Division Track Chart 1999		TRUE
Bergen County Line		Hackensack River		NJ Transit Physical Characteristics 2011		FALSE
Bergen County Line	_	Hackensack Street		NJ Transit Physical Characteristics 2011		FALSE
Bergen County Line		S Main Street		NJ Transit Physical Characteristics 2011		FALSE
Bergen County Line		Saddle River		NJ Transit Physical Characteristics 2011		FALSE
Bergen County Line	11.43	Passaic Street		NJ Transit Physical Characteristics 2011		FALSE
Bergen County Line	13.94	NYSWRR		NJ Transit Physical Characteristics 2011		FALSE
Bergen County Line	14.14	Garden State Parkway	12/2/2011	NJ Transit Physical Characteristics 2011		FALSE
Bergen County Line	_	Van Ripper Avenue	12/2/2011	NJ Transit Physical Characteristics 2011		FALSE
Bergen County Line	15.39	Broadway - Route4		NJ Transit Physical Characteristics 2011		FALSE
Bergen County Line		Maple Avenue		NJ Transit Physical Characteristics 2011		FALSE
Chemical Coast Secondary	-	Rahway Movable Bridge		Conrail Philadelphia Division Track Chart 1999		FALSE
Gladstone Line		Stream		NJ Transit Physical Characteristics 2011		FALSE
Gladstone Line		Waterway		NJ Transit Physical Characteristics 2011		FALSE
Gladstone Line		Maple Street		NJ Transit Physical Characteristics 2011		FALSE
Gladstone Line	23.22	Stream	12/1/2011	NJ Transit Physical Characteristics 2011		FALSE
Gladstone Line	23.26	South Street	12/1/2011	NJ Transit Physical Characteristics 2011		FALSE
Gladstone Line	26.27	Passaic River		NJ Transit Physical Characteristics 2011		FALSE
Gladstone Line	30.47	Passaic River	12/1/2011	NJ Transit Physical Characteristics 2011		FALSE
Gladstone Line	31.69	Finley Avenue		NJ Transit Physical Characteristics 2011		FALSE
Gladstone Line	33.27	West Oak Street		NJ Transit Physical Characteristics 2011		FALSE
Gladstone Line	33.74	Route 287		NJ Transit Physical Characteristics 2011		FALSE
Gladstone Line	34.98	Mine Brook		NJ Transit Physical Characteristics 2011		FALSE
Gladstone Line	37.94	Mine Brook		NJ Transit Physical Characteristics 2011		FALSE
Gladstone Line	40.21	Raritan River		NJ Transit Physical Characteristics 2011		FALSE
Gladstone Line	40.82	Peapack Brook	12/1/2011	NJ Transit Physical Characteristics 2011		FALSE
Irvington Industrial	12.99	Storm Sewer	2/9/2012	Conrail Philadelphia Division Track Chart 1999		TRUE
Main Line	8.94	River Rd	12/2/2011	NJ Transit Physical Characteristics 2011		TRUE
Main Line		Ward St	12/2/2011	NJ Transit Physical Characteristics 2011		FALSE
Main Line	15.83	Ellison St	12/2/2011	NJ Transit Physical Characteristics 2011		FALSE
Main Line	15.9	Van Houten St	12/2/2011	NJ Transit Physical Characteristics 2011		FALSE
Main Line	15.95	Broadway		NJ Transit Physical Characteristics 2011		FALSE
Main Line	_	Fair St	12/2/2011	NJ Transit Physical Characteristics 2011		FALSE
Main Line	16.05	Hamilton Ave		NJ Transit Physical Characteristics 2011		FALSE
Main Line	16.2	Governor St	12/2/2011	NJ Transit Physical Characteristics 2011		FALSE
Main Line	16.3	Fulton St	12/2/2011	NJ Transit Physical Characteristics 2011		FALSE
Main Line	16.4	Montgomery St	12/2/2011	NJ Transit Physical Characteristics 2011		FALSE
Main Line		Lafayette St		NJ Transit Physical Characteristics 2011		FALSE
Main Line	16.56	Keen St	12/2/2011	NJ Transit Physical Characteristics 2011		FALSE
Main Line	16.61	River St	12/2/2011	NJ Transit Physical Characteristics 2011		FALSE
Main Line	17.34	Passaic River	12/2/2011	NJ Transit Physical Characteristics 2011		FALSE
Main Line	17.67	Wargraw Road	12/2/2011	NJ Transit Physical Characteristics 2011		FALSE
Main Line		Diamond Brook		NJ Transit Physical Characteristics 2011		FALSE
Freehold Secondary	26.55	Manalp Crk	2/9/2012	Conrail Philadelphia Division Track Chart 1999	2/9/2012	TRUE
Main Line	20.26	Ackerman Ave	12/2/2011	NJ Transit Physical Characteristics 2011		FALSE
Main Line		Ped Subway	12/2/2011	NJ Transit Physical Characteristics 2011		FALSE
Main Line	_	Franklin Ave		NJ Transit Physical Characteristics 2011		FALSE
Main Line	21.6	Glen Ave		NJ Transit Physical Characteristics 2011		FALSE
Main Line	22.43	Hohokus Creek		NJ Transit Physical Characteristics 2011		FALSE
Main Line	24.44	W. Orchard St		NJ Transit Physical Characteristics 2011		FALSE
Main Line	24.68	Ped Subway		NJ Transit Physical Characteristics 2011		FALSE
Main Line	24.99	W. Crescent Ave	12/2/2011	NJ Transit Physical Characteristics 2011		FALSE
Main Line	_	Stream		NJ Transit Physical Characteristics 2011		FALSE
Main Line	28.85	Culvert Rd	12/2/2011	NJ Transit Physical Characteristics 2011		FALSE
Main Line	29.21	Ramapo Ave	12/2/2011	NJ Transit Physical Characteristics 2011		FALSE
Main Line	30.01	Mahwah Creek	12/2/2011	NJ Transit Physical Characteristics 2011		FALSE
Main Line	30.11	Route 202	12/2/2011	NJ Transit Physical Characteristics 2011		FALSE
Main Line	30.66	Chestnut St	12/2/2011	NJ Transit Physical Characteristics 2011		FALSE
Main Line	2.19	Conrail		NJ Transit Physical Characteristics 2011		FALSE
Main Line	2.67	Conrail	12/2/2011	NJ Transit Physical Characteristics 2011		FALSE
	4.95	Hackensack River		NJ Transit Physical Characteristics 2011		FALSE
Main Line						T
Main Line Main Line		Delafield Ave	12/2/2011	NJ Transit Physical Characteristics 2011		FALSE
	8.01	Delafield Ave Stuyvesant Ave		NJ Transit Physical Characteristics 2011  NJ Transit Physical Characteristics 2011		FALSE
Main Line	8.01 8.23		12/2/2011			

			Data	T	Creation	П
Line Name	MP	Structure_Name	Date Modified	Source	Creation Date	Edited
Main Line	1	Route 507		NJ Transit Physical Characteristics 2011	Date	FALSE
Main Line		Passaic River		NJ Transit Physical Characteristics 2011		FALSE
Main Line		Route 21		NJ Transit Physical Characteristics 2011		FALSE
Main Line		Kingsland Ave		NJ Transit Physical Characteristics 2011		FALSE
Main Line	9.34	Delawanna Ave	_	NJ Transit Physical Characteristics 2011		FALSE
Main Line	9.99	Main St		NJ Transit Physical Characteristics 2011		FALSE
Main Line	10.09	Brook Ave	12/2/2011	NJ Transit Physical Characteristics 2011		FALSE
Main Line	10.37	Howard Ave		NJ Transit Physical Characteristics 2011		FALSE
Main Line	10.63	Passaic Ave	12/2/2011	NJ Transit Physical Characteristics 2011		FALSE
Main Line	12.13	Clifton Blvd	12/2/2011	NJ Transit Physical Characteristics 2011		FALSE
Main Line	12.36	Clifton Ave	12/2/2011	NJ Transit Physical Characteristics 2011		FALSE
Main Line	13.23	Old RR ROW	12/2/2011	NJ Transit Physical Characteristics 2011		FALSE
Main Line	14.66	Main St		NJ Transit Physical Characteristics 2011		FALSE
Main Line	14.84	Getty Ave	12/2/2011	NJ Transit Physical Characteristics 2011		FALSE
Main Line	15.14	Straight St		NJ Transit Physical Characteristics 2011		FALSE
Main Line	15.26	20th St	12/2/2011	NJ Transit Physical Characteristics 2011		FALSE
Main Line	15.53	Essex St	12/2/2011	NJ Transit Physical Characteristics 2011		FALSE
Main Line	15.71	Market St	12/2/2011	NJ Transit Physical Characteristics 2011		FALSE
Montclair Line	9.58	4th Ave		NJ Transit Physical Characteristics 2011		FALSE
Montclair Line	9.79	Springdale Ave	12/1/2011	NJ Transit Physical Characteristics 2011		FALSE
Montclair Line		Rutledge Ave		NJ Transit Physical Characteristics 2011		FALSE
Montclair Line		N Grove St		NJ Transit Physical Characteristics 2011		FALSE
Montclair Line	1	Wigwam Ave	1	NJ Transit Physical Characteristics 2011		FALSE
Montclair Line		Glenwood Ave		NJ Transit Physical Characteristics 2011		FALSE
Montclair Line	<b>†</b>	Toney's Brook		NJ Transit Physical Characteristics 2011		FALSE
Montclair Line		Clark Street	_	NJ Transit Physical Characteristics 2011		FALSE
Montclair Line		Hillsdale Ave		NJ Transit Physical Characteristics 2011		FALSE
Montclair Line		2nd River	12/1/2011	NJ Transit Physical Characteristics 2011		FALSE
Montclair-Boonton Line	12.33	Chestnut Street	_	NJ Transit Physical Characteristics 2011		FALSE
Montclair-Boonton Line	12.95	Park Street		NJ Transit Physical Characteristics 2011		FALSE
Montclair-Boonton Line	13.21	Valley Road		NJ Transit Physical Characteristics 2011		FALSE
Montclair-Boonton Line	15.96	Clove Road		NJ Transit Physical Characteristics 2011		FALSE
Montclair-Boonton Line	17.54	Little Falls River		NJ Transit Physical Characteristics 2011		FALSE
Montclair-Boonton Line		Peckman Creek		NJ Transit Physical Characteristics 2011		FALSE
Montclair-Boonton Line		Passiac River		NJ Transit Physical Characteristics 2011		FALSE
Montclair-Boonton Line	19.5	Hobson Avenune		NJ Transit Physical Characteristics 2011		FALSE
Montclair-Boonton Line	19.88	Route 46 & 23		NJ Transit Physical Characteristics 2011		FALSE
Montclair-Boonton Line		Route 46		NJ Transit Physical Characteristics 2011		FALSE
Montclair-Boonton Line	19.95	Route 46 & 23		NJ Transit Physical Characteristics 2011		FALSE
Montclair-Boonton Line		Route 80	_	NJ Transit Physical Characteristics 2011		FALSE
Montclair-Boonton Line		Stream		NJ Transit Physical Characteristics 2011		FALSE
Montclair-Boonton Line	21.58	Meadow River		NJ Transit Physical Characteristics 2011		FALSE
Montclair-Boonton Line	21.86	Pequannick River		NJ Transit Physical Characteristics 2011		FALSE
Montclair-Boonton Line		Ped Tunnel		NJ Transit Physical Characteristics 2011		FALSE
Montclair-Boonton Line		Firehouse Road		NJ Transit Physical Characteristics 2011		FALSE
Montclair-Boonton Line	25.36	Whitehall Road	1	NJ Transit Physical Characteristics 2011		FALSE
Montclair-Boonton Line		Route 202		NJ Transit Physical Characteristics 2011		FALSE
Montclair-Boonton Line	26.67	Route 287		NJ Transit Physical Characteristics 2011		FALSE
Montclair-Boonton Line		Valhalla Road		NJ Transit Physical Characteristics 2011		FALSE
Montclair-Boonton Line		Taylortown Road		NJ Transit Physical Characteristics 2011		FALSE
Montclair-Boonton Line		Rockaway River		NJ Transit Physical Characteristics 2011		FALSE
Montclair-Boonton Line		Morris Avenue		NJ Transit Physical Characteristics 2011		FALSE
Montclair-Boonton Line		Midvale Road	_	NJ Transit Physical Characteristics 2011		FALSE
Montclair-Boonton Line		Route 46		NJ Transit Physical Characteristics 2011		FALSE
Montclair-Boonton Line		Route 53		NJ Transit Physical Characteristics 2011	1	FALSE
Montclair-Boonton Line		Singac Brook		NJ Transit Physical Characteristics 2011		FALSE
Morristown Line		Conrail		NJ Transit Physical Characteristics 2005		FALSE
Morristown Line		Norfolk Southern		NJ Transit Physical Characteristics 2005	1	TRUE
Morristown Line		Westside Avenue		NJ Transit Physical Characteristics 2005		FALSE
Morristown Line		James Avenue		NJ Transit Physical Characteristics 2005		FALSE
Morristown Line		Duffield Avenue		NJ Transit Physical Characteristics 2005	1	FALSE
Morristown Line		Hackensack River		NJ Transit Physical Characteristics 2005		FALSE
Morristown Line		Koppers Road		NJ Transit Physical Characteristics 2005		FALSE
Montclair-Boonton Line		Stream		NJ Transit Physical Characteristics 2011	12/1/2011	TRUE
Morristown Line		S. 5th Street		NJ Transit Physical Characteristics 2005	1	FALSE
Morristown Line		Frank Rogers Blvd		NJ Transit Physical Characteristics 2005	1	TRUE
Morristown Line		Bergen Street		NJ Transit Physical Characteristics 2005		FALSE
Morristown Line	7	Sussex Street		NJ Transit Physical Characteristics 2005	1	FALSE
Morristown Line		Warren Street		NJ Transit Physical Characteristics 2005		FALSE
Morristown Line		Jersey Street		NJ Transit Physical Characteristics 2005		FALSE
Morristown Line		Harrison Avenue		NJ Transit Physical Characteristics 2005	1	FALSE
Morristown Line		Cleveland Avenue		NJ Transit Physical Characteristics 2005		FALSE
Morristown Line	1	Hamilton Avenue		NJ Transit Physical Characteristics 2005	+	TRUE
Morristown Line		Passaic Avenue		NJ Transit Physical Characteristics 2005	+	FALSE
Morristown Line		Passaic River		NJ Transit Physical Characteristics 2005  NJ Transit Physical Characteristics 2005	+	FALSE
INIOTHS LOWIT LITTE	7.48	ו משאמור ו/וועבו	10/13/2011	inalisit Filysical Cildiacteristics 2005	Ī	LALSE

			Date		Creation	
Line Name	MP	Structure_Name	Modified	Source	Date	Edited
Morristown Line		Route 21/Ogden Street		NJ Transit Physical Characteristics 2005		FALSE
Morristown Line	_	Broad Street		NJ Transit Physical Characteristics 2005		FALSE
Morristown Line		University Plaza		NJ Transit Physical Characteristics 2005		FALSE
Morristown Line	_	Ped Subway	_	NJ Transit Physical Characteristics 2005		FALSE
Morristown Line	_	Martin Luther King Boulevard		NJ Transit Physical Characteristics 2005		TRUE
Morristown Line	_	Footbridge	_	NJ Transit Physical Characteristics 2005		FALSE
Morristown Line		14th Street	_	NJ Transit Physical Characteristics 2005		FALSE
Morristown Line	_	16th Street	_	NJ Transit Physical Characteristics 2005		FALSE
Morristown Line		Greenwood Avenue		NJ Transit Physical Characteristics 2005		FALSE
Morristown Line		Ped Subway Grove Street	_	NJ Transit Physical Characteristics 2005		FALSE
Morristown Line				NJ Transit Physical Characteristics 2005		FALSE
Morristown Line		Oraton Parkway	_	NJ Transit Physical Characteristics 2005		FALSE
Morristown Line	_	Garden State Parkway		NJ Transit Physical Characteristics 2005		FALSE
Morristown Line		Arlington Avenue		NJ Transit Physical Characteristics 2005		FALSE
Morristown Line		Walnut Street	_	NJ Transit Physical Characteristics 2005		FALSE
Morristown Line	_	S. Burnet Street		NJ Transit Physical Characteristics 2005		FALSE
Morristown Line		S. Clinton Street Bridge	_	NJ Transit Physical Characteristics 2005		FALSE FALSE
Morristown Line		ŭ		NJ Transit Physical Characteristics 2005		
Morristown Line		Halstead Street		NJ Transit Physical Characteristics 2005		FALSE
Morristown Line		Harrison Street	_	NJ Transit Physical Characteristics 2005		FALSE
Morristown Line		Oakwood Avenue		NJ Transit Physical Characteristics 2005	+	FALSE
Morristown Line		Hickory Street		NJ Transit Physical Characteristics 2005		FALSE
Morristown Line Morristown Line		S. Center		NJ Transit Physical Characteristics 2005		FALSE
		S. Day Street		NJ Transit Physical Characteristics 2005		FALSE
Morristown Line		S. Essex Street	_	NJ Transit Physical Characteristics 2005		FALSE
Morristown Line		Ped Subway		NJ Transit Physical Characteristics 2005		FALSE
Morristown Line	_	Lincoln Avenue		NJ Transit Physical Characteristics 2005		FALSE
Morristown Line Morristown Line		Route 280 Glebe Street		NJ Transit Physical Characteristics 2005		FALSE
			_	NJ Transit Physical Characteristics 2005 NJ Transit Physical Characteristics 2005		FALSE FALSE
Morristown Line		Cary Street	_			-
Morristown Line	_	Joyce Street		NJ Transit Physical Characteristics 2005		FALSE
Morristown Line		Central Avenue		NJ Transit Physical Characteristics 2005		FALSE
Morristown Line	_	Mitchell Avenue	_	NJ Transit Physical Characteristics 2005		FALSE
Morristown Line		Stetson Avenue		NJ Transit Physical Characteristics 2005		FALSE
Morristown Line		Ped Tunnel Freeman Street	_	NJ Transit Physical Characteristics 2005		FALSE
Morristown Line	_			NJ Transit Physical Characteristics 2005		FALSE
Morristown Line	_	Forest Street		NJ Transit Physical Characteristics 2005		FALSE FALSE
Morristown Line	_	Nassau Street		NJ Transit Physical Characteristics 2005		_
Morristown Line		McChesney Street	_	NJ Transit Physical Characteristics 2005		FALSE
Morristown Line		Christopher Street		NJ Transit Physical Characteristics 2005		FALSE
Morristown Line		Tremont Avenue		NJ Transit Physical Characteristics 2005		FALSE
Morristown Line		Beach Street		NJ Transit Physical Characteristics 2005		FALSE
Morristown Line		Chestnut Street		NJ Transit Physical Characteristics 2005		FALSE
Morristown Line	_	Argyle Street	_	NJ Transit Physical Characteristics 2005		FALSE
Morristown Line		Meade Street		NJ Transit Physical Characteristics 2005		FALSE
Morristown Line		S. Orange Street		NJ Transit Physical Characteristics 2005		FALSE
Morristown Line	13.94			NJ Transit Physical Characteristics 2005		FALSE
Morristown Line		3rd Street		NJ Transit Physical Characteristics 2005		FALSE
Morristown Line		Rahway River		NJ Transit Physical Characteristics 2005		FALSE
Morristown Line		Parker Avenue		NJ Transit Physical Characteristics 2005		FALSE
Morristown Line	_	Jefferson Avenue		NJ Transit Physical Characteristics 2005		FALSE
Morristown Line	_	Ped Tunnel		NJ Transit Physical Characteristics 2005		FALSE
Morristown Line		Ped Tunnel		NJ Transit Physical Characteristics 2005		FALSE
Morristown Line		Baker Street		NJ Transit Physical Characteristics 2005		FALSE
Morristown Line		Ridgewood Street		NJ Transit Physical Characteristics 2005		FALSE
Morristown Line		Cypress Street	_	NJ Transit Physical Characteristics 2005		FALSE
Morristown Line		Lackawanna Place	_	NJ Transit Physical Characteristics 2005		FALSE
Morristown Line		Rahway River		NJ Transit Physical Characteristics 2005		FALSE
Morristown Line	_	Main Street	_	NJ Transit Physical Characteristics 2005		FALSE
Morristown Line		Pine Terrace		NJ Transit Physical Characteristics 2005		FALSE
Morristown Line	_	Short Hills Avenue		NJ Transit Physical Characteristics 2005		TRUE
Morristown Line		Forest Drive		NJ Transit Physical Characteristics 2005		FALSE
Morristown Line	_	Taylor Road		NJ Transit Physical Characteristics 2005		FALSE
Morristown Line	_	Morris Aveune		NJ Transit Physical Characteristics 2005		FALSE
Morristown Line		Route 24		NJ Transit Physical Characteristics 2005		FALSE
Morristown Line		Springfield Avenue		NJ Transit Physical Characteristics 2005		FALSE
Morristown Line		Passaic Avenue		NJ Transit Physical Characteristics 2005		FALSE
Morristown Line		New Providence Avenue	_	NJ Transit Physical Characteristics 2005		FALSE
Morristown Line		Mt. Vernon Avenue		NJ Transit Physical Characteristics 2005		TRUE
Morristown Line		Passiac River	_	NJ Transit Physical Characteristics 2005		FALSE
Morristown Line	_	River Road	_	NJ Transit Physical Characteristics 2005		FALSE
Morristown Line		Watchung Avenue		NJ Transit Physical Characteristics 2005		TRUE
Morristown Line		Ped Tunnel	_	NJ Transit Physical Characteristics 2005		FALSE
Morristown Line		Hillside Avenue		NJ Transit Physical Characteristics 2005		FALSE
Morristown Line	23.39	Passaic Avenue	10/19/2011	NJ Transit Physical Characteristics 2005		FALSE

			Date	T	Creation	
Line Name	MP	Structure_Name	Modified	Source	Date	Edited
Morristown Line		Fairmount Avenue		NJ Transit Physical Characteristics 2005	Date	FALSE
Morristown Line		Washington Avenue		NJ Transit Physical Characteristics 2005		FALSE
Morristown Line		Lafayette Avenue		NJ Transit Physical Characteristics 2005		FALSE
Morristown Line		Kings Road		NJ Transit Physical Characteristics 2005		FALSE
Morristown Line		Prospect Street		NJ Transit Physical Characteristics 2005		FALSE
Morristown Line	25.54	Ped Subway		NJ Transit Physical Characteristics 2005		FALSE
Morristown Line	25.61	Green Avenue	10/19/2011	NJ Transit Physical Characteristics 2005		FALSE
Morristown Line	25.71	Green Village Road	10/19/2011	NJ Transit Physical Characteristics 2005		TRUE
Morristown Line	25.85	Route 124	10/19/2011	NJ Transit Physical Characteristics 2005		TRUE
Morristown Line	26.17	Elm Street	10/19/2011	NJ Transit Physical Characteristics 2005		FALSE
Morristown Line	28.06	Punch Bowl Road	10/19/2011	NJ Transit Physical Characteristics 2005		FALSE
Morristown Line	29.42	Route 287	10/19/2011	NJ Transit Physical Characteristics 2005		FALSE
Morristown Line	29.43	Ford Avenue	10/19/2011	NJ Transit Physical Characteristics 2005		FALSE
Morristown Line	29.84	Lafayette Avenue	10/19/2011	NJ Transit Physical Characteristics 2005		FALSE
Morristown Line	29.97	Whippany River	10/19/2011	NJ Transit Physical Characteristics 2005		FALSE
Morristown Line	30.12	M.L.K. Highway		NJ Transit Physical Characteristics 2005		FALSE
Morristown Line	30.83	Cory Road	10/19/2011	NJ Transit Physical Characteristics 2005		FALSE
Morristown Line	32.06	Route 202	10/19/2011	NJ Transit Physical Characteristics 2005		FALSE
Morristown Line	32.57	Watcing Creek	10/19/2011	NJ Transit Physical Characteristics 2005		FALSE
Morristown Line		Creek		NJ Transit Physical Characteristics 2005		FALSE
Morristown Line		Watcong Creek		NJ Transit Physical Characteristics 2005		FALSE
Morristown Line		Watcong Creek		NJ Transit Physical Characteristics 2005		FALSE
Morristown Line		Spillway		NJ Transit Physical Characteristics 2005	1	FALSE
Morristown Line		Esting Lake		NJ Transit Physical Characteristics 2005	1	FALSE
Morristown Line		Waterway		NJ Transit Physical Characteristics 2005	1	FALSE
Morristown Line		Rockaway River		NJ Transit Physical Characteristics 2005		FALSE
Morristown Line		Rockaway River		NJ Transit Physical Characteristics 2005	1	FALSE
Morristown Line		Rockaway River		NJ Transit Physical Characteristics 2005		FALSE
Morristown Line		Rockaway River		NJ Transit Physical Characteristics 2005		FALSE
Morristown Line		Mill Road		NJ Transit Physical Characteristics 2005		FALSE
Morristown Line		Conrail		NJ Transit Physical Characteristics 2005		FALSE
Morristown Line		Berkshire Valley Road		NJ Transit Physical Characteristics 2005		TRUE
Morristown Line		Howard Boulevard		NJ Transit Physical Characteristics 2005		FALSE
Morristown Line		Shippenport Road		NJ Transit Physical Characteristics 2005		FALSE
Morristown Line		Cattle Pass		NJ Transit Physical Characteristics 2005		TRUE
Morristown Line		Musconetcong River		NJ Transit Physical Characteristics 2005		FALSE
Morristown Line Morristown Line		Waterway Waterway		NJ Transit Physical Characteristics 2005  NJ Transit Physical Characteristics 2005		FALSE FALSE
Morristown Line		Waterway		NJ Transit Physical Characteristics 2005		FALSE
Morristown Line		Ped Tunnel		NJ Transit Physical Characteristics 2005	10/19/2011	TRUE
Morristown Line		Morris Avenue		NJ Transit Physical Characteristics 2005	10/13/2011	FALSE
Morristown Line		Ped Subway		NJ Transit Physical Characteristics 2005		FALSE
N. Jersey Coast Ln (So.)		Parkers Creek		NJ Transit Physical Characteristics 2011		TRUE
N. Jersey Coast Ln (So.)		Oceanport Creek		NJ Transit Physical Characteristics 2011		TRUE
N. Jersey Coast Ln (So.)		Branchport Creek		NJ Transit Physical Characteristics 2011		TRUE
N. Jersey Coast Ln (So.)		Eastborne Avenue		NJ Transit Physical Characteristics 2011		TRUE
N. Jersey Coast Ln (So.)		Raritan River		NJ Transit Physical Characteristics 2011		TRUE
N. Jersey Coast Ln (So.)		Travis Creek		NJ Transit Physical Characteristics 2011		TRUE
N. Jersey Coast Ln (So.)	_	Garden State Parkway		NJ Transit Physical Characteristics 2011		TRUE
N. Jersey Coast Ln (So.)		Matawan Creek		NJ Transit Physical Characteristics 2011		TRUE
N. Jersey Coast Ln (So.)		Matawan Creek		NJ Transit Physical Characteristics 2011		TRUE
N. Jersey Coast Ln (So.)	11.09	Laurel Avenue	12/1/2011	NJ Transit Physical Characteristics 2011		TRUE
N. Jersey Coast Ln (So.)	3.22	Cheesequake Creek	12/1/2011	NJ Transit Physical Characteristics 2011		TRUE
N. Jersey Coast Ln (So.)	14.1	US Navy	12/1/2011	NJ Transit Physical Characteristics 2011		FALSE
N. Jersey Coast Ln (So.)	14.92	Field's	12/1/2011	NJ Transit Physical Characteristics 2011		FALSE
N. Jersey Coast Ln (So.)	16.08	Navesink River	12/1/2011	NJ Transit Physical Characteristics 2011		FALSE
N. Jersey Coast Ln (So.)	16.22	Front Street	12/1/2011	NJ Transit Physical Characteristics 2011		FALSE
N. Jersey Coast Ln (So.)	23.71	Takanasse Lake	12/1/2011	NJ Transit Physical Characteristics 2011		FALSE
N. Jersey Coast Ln (So.)	24.55	Ped Subway		NJ Transit Physical Characteristics 2011		FALSE
N. Jersey Coast Ln (So.)	24.64	Lincoln Avenue		NJ Transit Physical Characteristics 2011		FALSE
N. Jersey Coast Ln (So.)		Cedar Street		NJ Transit Physical Characteristics 2011		FALSE
N. Jersey Coast Ln (So.)		Deal Lake		NJ Transit Physical Characteristics 2011		FALSE
N. Jersey Coast Ln (So.)		Deal Lake		NJ Transit Physical Characteristics 2011		FALSE
N. Jersey Coast Ln (So.)		Ped Subway		NJ Transit Physical Characteristics 2011	1	FALSE
N. Jersey Coast Ln (So.)		Shark River		NJ Transit Physical Characteristics 2011	1	FALSE
N. Jersey Coast Ln (So.)		Shark River		NJ Transit Physical Characteristics 2011	1	FALSE
N. Jersey Coast Ln (So.)		Wrack Pond		NJ Transit Physical Characteristics 2011	1	FALSE
N. Jersey Coast Ln (So.)		Big Wrack Pond		NJ Transit Physical Characteristics 2011	<del>                                     </del>	FALSE
N. Jersey Coast Ln (So.)		Morris Cove		NJ Transit Physical Characteristics 2011	<del>                                     </del>	FALSE
N. Jersey Coast Ln (So.)		Debbie's Creel		NJ Transit Physical Characteristics 2011		FALSE
N. Jersey Coast Ln (So.)		Manasquan River		NJ Transit Physical Characteristics 2011		FALSE
N. Jersey Coast Ln (So.)		Moveable Span		NJ Transit Physical Characteristics 2011	-	FALSE
N. Jersey Coast Ln (So.)		Manasquan River		NJ Transit Physical Characteristics 2011	-	FALSE
N. Jersey Coast Ln (So.)		Creek		NJ Transit Physical Characteristics 2011	1	FALSE
N. Jersey Coast Ln (So.)	9.12	Creek	12/1/2011	NJ Transit Physical Characteristics 2011		FALSE

Line Name	MD	Structure No.	Date	Source	Creation	Enlise -
N. Jersey Coast Ln (So.)	MP 11.2	Structure_Name	Modified	NJ Transit Physical Characteristics 2011	Date	<b>Edited</b> FALSE
Pascack Valley Line		Dorsett Creek Coles Brook		NJ Transit Physical Characteristics 2011  NJ Transit Physical Characteristics 2011		FALSE
Pascack Valley Line	_	Culvert		NJ Transit Physical Characteristics 2011		FALSE
Pascack Valley Line		Culvert		NJ Transit Physical Characteristics 2011		FALSE
Pascack Valley Line		Culvert		NJ Transit Physical Characteristics 2011		FALSE
Pascack Valley Line		Culvert		NJ Transit Physical Characteristics 2011		FALSE
Pascack Valley Line	20.29	Musquapsink Creek		NJ Transit Physical Characteristics 2011		FALSE
Pascack Valley Line	21.2	Pascack Creek	12/5/2011	NJ Transit Physical Characteristics 2011		FALSE
Pascack Valley Line	24.72	Culvert	12/5/2011	NJ Transit Physical Characteristics 2011		FALSE
Pascack Valley Line		Culvert	12/5/2011	NJ Transit Physical Characteristics 2011		FALSE
Pascack Valley Line	_	Culvert		NJ Transit Physical Characteristics 2011		FALSE
Port Reading Secondary	_	Green Brook		Conrail Philadelphia Division Track Chart 1999		TRUE
Princeton Branch		Bear Brook		NJ Transit Physical Characteristics 2011		FALSE
Princeton Branch		D & R Canal		NJ Transit Physical Characteristics 2011		FALSE
Princeton Branch Raritan Valley Line		Stoney Brook Creek		NJ Transit Physical Characteristics 2011 NS Harrisburg Division Track Chart 2008	+	FALSE FALSE
Raritan Valley Line		Musconetcong River		NS Harrisburg Division Track Chart 2008		FALSE
Raritan Valley Line		New Brunswick		NS Harrisburg Division Track Chart 2008		FALSE
Raritan Valley Line		Route 173		NS Harrisburg Division Track Chart 2008		FALSE
Raritan Valley Line	_	Hoffman's Creek		NS Harrisburg Division Track Chart 2008		FALSE
Raritan Valley Line		Iron Bridge Road		NS Harrisburg Division Track Chart 2008		FALSE
Raritan Valley Line		Main Steet		NJ Transit Physical Characteristics 2005		FALSE
Raritan Valley Line		Spruce Run Creek		NJ Transit Physical Characteristics 2005		FALSE
Raritan Valley Line	55.72	White Hill Road		NJ Transit Physical Characteristics 2005		FALSE
Raritan Valley Line	55.24	Glengardner Road	11/12/2011	NJ Transit Physical Characteristics 2005		FALSE
Raritan Valley Line	53.97	Rocky Run Road	11/12/2011	NJ Transit Physical Characteristics 2005		FALSE
Raritan Valley Line		Rocky Run Creek		NJ Transit Physical Characteristics 2005		FALSE
Raritan Valley Line	_	Main Street		NJ Transit Physical Characteristics 2005		FALSE
Raritan Valley Line		Raritan River		NJ Transit Physical Characteristics 2005		FALSE
Raritan Valley Line		Creek		NJ Transit Physical Characteristics 2005		FALSE
Raritan Valley Line		West Street		NJ Transit Physical Characteristics 2005	_	FALSE
Raritan Valley Line		Beaver Brook		NJ Transit Physical Characteristics 2005		FALSE
Raritan Valley Line		Creek		NJ Transit Physical Characteristics 2005		FALSE
Raritan Valley Line		Knox Lane		NJ Transit Physical Characteristics 2005 NJ Transit Physical Characteristics 2005		FALSE
Raritan Valley Line Raritan Valley Line		Cherry Street Creek		NJ Transit Physical Characteristics 2005  NJ Transit Physical Characteristics 2005	+	FALSE FALSE
Raritan Valley Line	_	Creek		NJ Transit Physical Characteristics 2005		FALSE
Raritan Valley Line		Creek		NJ Transit Physical Characteristics 2005		FALSE
Raritan Valley Line	_	Creek		NJ Transit Physical Characteristics 2005		FALSE
Raritan Valley Line		Creek		NJ Transit Physical Characteristics 2005		FALSE
Raritan Valley Line		Creek		NJ Transit Physical Characteristics 2005		FALSE
Raritan Valley Line		Creek		NJ Transit Physical Characteristics 2005		FALSE
Raritan Valley Line	40.89	Creek		NJ Transit Physical Characteristics 2005		FALSE
Raritan Valley Line	39.71	Creek	11/12/2011	NJ Transit Physical Characteristics 2005		FALSE
Raritan Valley Line	39.4	Dumont Creek	11/12/2011	NJ Transit Physical Characteristics 2005		FALSE
Raritan Valley Line	39.09	Raritan River	11/12/2011	NJ Transit Physical Characteristics 2005		FALSE
Raritan Valley Line		Milltown Road		NJ Transit Physical Characteristics 2005		FALSE
Raritan Valley Line		Creek		NJ Transit Physical Characteristics 2005		FALSE
Raritan Valley Line		Route 202		NJ Transit Physical Characteristics 2005		FALSE
Raritan Valley Line		Creek		NJ Transit Physical Characteristics 2005		FALSE
Raritan Valley Line		First Avenue		NJ Transit Physical Characteristics 2005		FALSE
Raritan Valley Line		Route 206		NJ Transit Physical Characteristics 2005		FALSE
Raritan Valley Line		Middaugh Street		NJ Transit Physical Characteristics 2005		FALSE
Raritan Valley Line		Somerset Street Ped Subway		NJ Transit Physical Characteristics 2005		FALSE FALSE
Raritan Valley Line	_	Bridge Street		NJ Transit Physical Characteristics 2005  NJ Transit Physical Characteristics 2005		FALSE
Raritan Valley Line Raritan Valley Line		Hamilton Street		NJ Transit Physical Characteristics 2005  NJ Transit Physical Characteristics 2005		FALSE
Raritan Valley Line		Peters Brook		NJ Transit Physical Characteristics 2005		FALSE
Raritan Valley Line		Loeser Avenue		NJ Transit Physical Characteristics 2005		FALSE
Raritan Valley Line		Cuckold Brook		NJ Transit Physical Characteristics 2005		FALSE
Raritan Valley Line		Plant Driveway		NJ Transit Physical Characteristics 2005		FALSE
Raritan Valley Line	_	Route 287		NJ Transit Physical Characteristics 2005		FALSE
Raritan Valley Line		Middle Brook		NJ Transit Physical Characteristics 2005		FALSE
Raritan Valley Line	30.24	Ped Subway	11/12/2011	NJ Transit Physical Characteristics 2005		FALSE
Raritan Valley Line	30.06	Main Street	11/12/2011	NJ Transit Physical Characteristics 2005		FALSE
Raritan Valley Line	29.93	Greens Brook	11/12/2011	NJ Transit Physical Characteristics 2005		FALSE
Raritan Valley Line	29.83	River Road	11/12/2011	NJ Transit Physical Characteristics 2005		FALSE
Raritan Valley Line		Ambrose Brook		NJ Transit Physical Characteristics 2005		FALSE
Raritan Valley Line		Bound Brook		NJ Transit Physical Characteristics 2005		FALSE
Raritan Valley Line		Benagaut Brook		NJ Transit Physical Characteristics 2005		FALSE
	26 24	Madison Avenue	11/12/2011	NJ Transit Physical Characteristics 2005		FALSE
Raritan Valley Line						
Raritan Valley Line Raritan Valley Line	26.06	Prospect Avenue		NJ Transit Physical Characteristics 2005		FALSE
Raritan Valley Line	26.06 25.93	Prospect Avenue Washington Avenue Ped Subway	11/12/2011	NJ Transit Physical Characteristics 2005 NJ Transit Physical Characteristics 2005 NJ Transit Physical Characteristics 2005		FALSE FALSE

			Date		Creation	l
Line Name	MP	Structure_Name	Modified	Source	Date	Edited
Raritan Valley Line		Clinton Avenue		NJ Transit Physical Characteristics 2005		FALSE
Raritan Valley Line		Grant Avenue		NJ Transit Physical Characteristics 2005		FALSE
Raritan Valley Line		Plainfield Avenue		NJ Transit Physical Characteristics 2005		FALSE
Raritan Valley Line		Liberty Street		NJ Transit Physical Characteristics 2005		FALSE
Raritan Valley Line		New Street		NJ Transit Physical Characteristics 2005		FALSE
Raritan Valley Line		Central Avenue		NJ Transit Physical Characteristics 2005		FALSE
Raritan Valley Line		Madison Avenue		NJ Transit Physical Characteristics 2005		FALSE
Raritan Valley Line		Park Avenue		NJ Transit Physical Characteristics 2005		FALSE
Raritan Valley Line		Ped Subway		NJ Transit Physical Characteristics 2005		FALSE
Raritan Valley Line		Watchung Avenue		NJ Transit Physical Characteristics 2005		FALSE
Raritan Valley Line		Roosevelt Avenue		NJ Transit Physical Characteristics 2005		FALSE
Raritan Valley Line		Richmond Street		NJ Transit Physical Characteristics 2005		FALSE
Raritan Valley Line		Berkman Street	11/12/2011	NJ Transit Physical Characteristics 2005		FALSE
Raritan Valley Line	21.9	Ped Subway		NJ Transit Physical Characteristics 2005		FALSE
Raritan Valley Line		Leland Avenue		NJ Transit Physical Characteristics 2005		FALSE
Raritan Valley Line	19.85	Hetfield Avenue	11/12/2011	NJ Transit Physical Characteristics 2005		FALSE
Raritan Valley Line	19.42	Crossway Place		NJ Transit Physical Characteristics 2005		FALSE
Raritan Valley Line	18.68	Westfield Avenue	11/12/2011	NJ Transit Physical Characteristics 2005		FALSE
Raritan Valley Line	18.54	Ped Subway	11/12/2011	NJ Transit Physical Characteristics 2005		FALSE
Raritan Valley Line	18.35	Central Avenue		NJ Transit Physical Characteristics 2005		FALSE
Raritan Valley Line		Center Street		NJ Transit Physical Characteristics 2005		FALSE
Raritan Valley Line		Cranford Creek		NJ Transit Physical Characteristics 2005		FALSE
Raritan Valley Line		Lincoln Aveune		NJ Transit Physical Characteristics 2005		FALSE
Raritan Valley Line	16.23	Walnut Street		NJ Transit Physical Characteristics 2005		FALSE
Raritan Valley Line		Ped Subway		NJ Transit Physical Characteristics 2005		FALSE
Raritan Valley Line		Rahway River	11/12/2011	NJ Transit Physical Characteristics 2005		FALSE
Raritan Valley Line		Centennial Avenue		NJ Transit Physical Characteristics 2005		FALSE
Raritan Valley Line	44.47	Creek	11/12/2011	NJ Transit Physical Characteristics 2005		TRUE
Raritan Valley Line	47.23	Creek	11/12/2011	NJ Transit Physical Characteristics 2005		TRUE
Raritan Valley Line	53.18	Willough Brook	11/12/2011	NJ Transit Physical Characteristics 2005		TRUE
Southern Secondary	40.94	Lafetras Brook	10/27/2011	Conrail Philadelphia Division Track Chart 1999		TRUE
West Trenton Line	56.22	S Main St	11/10/2011	Conrail Philadelphia Division Track Chart 1999		TRUE
Amboy Secondary	6.13	South River	10/26/2011	Conrail Philadelphia Division Track Chart 1999		TRUE
Morristown Line	0.57	Luis Marin Blvd.	10/19/2011	NJ Transit Physical Characteristics 2005	10/19/2011	TRUE
Morristown Line	0.8	Hoboken Avenue	10/19/2011	NJ Transit Physical Characteristics 2005	10/19/2011	TRUE
Morristown Line	0.66	Grove Street	10/19/2011	NJ Transit Physical Characteristics 2005	10/19/2011	TRUE
Morristown Line	0.91	River Line	10/19/2011	NJ Transit Physical Characteristics 2005	10/19/2011	TRUE
Morristown Line	5.16	Cedar Creek	10/19/2011	NJ Transit Physical Characteristics 2005	10/19/2011	TRUE
Morristown Line	5.8	Frank Creek	10/19/2011	NJ Transit Physical Characteristics 2005	10/19/2011	TRUE
Morristown Line	10.1	Western Viaduct	10/19/2011	NJ Transit Physical Characteristics 2005	10/19/2011	TRUE
Morristown Line	12.78	Morris Street	10/19/2011	NJ Transit Physical Characteristics 2005	10/19/2011	TRUE
Morristown Line	16.7	Ped Tunnel	10/19/2011	NJ Transit Physical Characteristics 2005	10/19/2011	TRUE
Morristown Line	17.4	Waterway	10/19/2011	NJ Transit Physical Characteristics 2005	10/19/2011	TRUE
Morristown Line	17.84	Ped Tunnel	10/19/2011	NJ Transit Physical Characteristics 2005	10/19/2011	TRUE
Morristown Line	21.55	Waterway	10/19/2011	NJ Transit Physical Characteristics 2005	10/19/2011	TRUE
Morristown Line	23.53	Ped Tunnel	10/19/2011	NJ Transit Physical Characteristics 2005	10/19/2011	TRUE
Morristown Line	23.84	Waterway	10/19/2011	NJ Transit Physical Characteristics 2005	10/19/2011	TRUE
Morristown Line	35.28	Franklin Road	10/19/2011	NJ Transit Physical Characteristics 2005	10/19/2011	TRUE
Morristown Line	36.68	Waterway	10/19/2011	NJ Transit Physical Characteristics 2005	10/19/2011	TRUE
Morristown Line	36.87	Waterway		NJ Transit Physical Characteristics 2005	10/19/2011	TRUE
Morristown Line		Waterway		NJ Transit Physical Characteristics 2005	10/19/2011	TRUE
Morristown Line	47.35	Waterway	10/19/2011	NJ Transit Physical Characteristics 2005	10/19/2011	TRUE
Morristown Line	48.55	Waterway		NJ Transit Physical Characteristics 2005	10/19/2011	TRUE
Morristown Line		Waterway		NJ Transit Physical Characteristics 2005	10/19/2011	TRUE
Morristown Line		Waterway		NJ Transit Physical Characteristics 2005	10/19/2011	TRUE
Morristown Line		Waterway		NJ Transit Physical Characteristics 2005	10/19/2011	TRUE
Morristown Line		Cattle Pass		NJ Transit Physical Characteristics 2005	10/19/2011	TRUE
Morristown Line		Private Farm Road		NJ Transit Physical Characteristics 2005	10/19/2011	TRUE
Morristown Line		Grand Avenue		NJ Transit Physical Characteristics 2005	10/19/2011	TRUE
Lehigh Line		Dead Ditch		Conrail Philadelphia Division Track Chart 1999	10/21/2011	TRUE
Lehigh Line		10th WD DTH		Conrail Philadelphia Division Track Chart 1999	10/21/2011	TRUE
Lehigh Line	10.79	Amtrak RR		Conrail Philadelphia Division Track Chart 1999	10/21/2011	TRUE
Lehigh Line		Conant Ave		Conrail Philadelphia Division Track Chart 1999	10/21/2011	TRUE
Lehigh Line		Ped Subway		Conrail Philadelphia Division Track Chart 1999	10/21/2011	TRUE
Lehigh Line		Faitouteave Ave		Conrail Philadelphia Division Track Chart 1999	10/21/2011	TRUE
Lehigh Line		Westfield Ave		Conrail Philadelphia Division Track Chart 1999	10/21/2011	TRUE
Lehigh Line		Conrail Elizabeth Bridge		Conrail Philadelphia Division Track Chart 1999	10/21/2011	TRUE
Lehigh Line		South Ave		Conrail Philadelphia Division Track Chart 1999	10/21/2011	TRUE
Lehigh Line		Staten Island RR		Conrail Philadelphia Division Track Chart 1999	10/21/2011	TRUE
Lehigh Line		Central Ave		Conrail Philadelphia Division Track Chart 1999	10/21/2011	TRUE
Lehigh Line		Rahway River		Conrail Philadelphia Division Track Chart 1999	10/21/2011	TRUE
Lehigh Line		Folsom Creek		Conrail Philadelphia Division Track Chart 1999	10/21/2011	TRUE
Lehigh Line		Lambertsrun		Conrail Philadelphia Division Track Chart 1999	10/21/2011	TRUE
Lehigh Line		Robinson Creek		Conrail Philadelphia Division Track Chart 1999  Conrail Philadelphia Division Track Chart 1999	10/21/2011	TRUE
Lehigh Line		Robinson Creek		Conrail Philadelphia Division Track Chart 1999  Conrail Philadelphia Division Track Chart 1999	10/21/2011	TRUE
remgn rine	22.79	NODITISOTI CI EEK	10/21/2011	Coman Filliaucipilia Division Hack Chart 1999	10/21/2011	TRUE

			Date		Creation	
Line Name	MP	Structure_Name	Modified	Source	Date	Edited
Lehigh Line	26.43	Bound Brook	10/21/2011	Conrail Philadelphia Division Track Chart 1999	10/21/2011	TRUE
Lehigh Line	27.15	Stream	10/21/2011	Conrail Philadelphia Division Track Chart 1999	10/21/2011	TRUE
Lehigh Line		Bound Brook		Conrail Philadelphia Division Track Chart 1999	10/21/2011	TRUE
Lehigh Line		Dismal Brook		Conrail Philadelphia Division Track Chart 1999	10/21/2011	TRUE
Lehigh Line		Ambrose Brook		Conrail Philadelphia Division Track Chart 1999	10/21/2011	TRUE
Lehigh Line		River Road		Conrail Philadelphia Division Track Chart 1999	10/21/2011	TRUE
Lehigh Line		Ambrose Brook		Conrail Philadelphia Division Track Chart 1999	10/21/2011	TRUE
Lehigh Line		Main St		Conrail Philadelphia Division Track Chart 1999	10/21/2011	TRUE
Lehigh Line	1	Wollen Creek Road		Conrail Philadelphia Division Track Chart 1999	10/21/2011	TRUE
Lehigh Line		Middle Brook		Conrail Philadelphia Division Track Chart 1999	10/21/2011	TRUE
Lehigh Line		Cuckels Brook		Conrail Philadelphia Division Track Chart 1999	10/21/2011	TRUE
Lehigh Line	1	Raritan River		Conrail Philadelphia Division Track Chart 1999	10/21/2011	TRUE
Lehigh Line		South Main St		NS Harrisburg Division Track Chart 2008	10/25/2011	TRUE
Lehigh Line		Route 206		NS Harrisburg Division Track Chart 2008	10/25/2011	TRUE
Lehigh Line		Waterway		NS Harrisburg Division Track Chart 2008	10/25/2011	TRUE
Lehigh Line		CNJ Est RR		NS Harrisburg Division Track Chart 2008	10/25/2011	TRUE
Lehigh Line		Mill Lane		NS Harrisburg Division Track Chart 2008	10/25/2011	TRUE
Lehigh Line	1	Raritan River		NS Harrisburg Division Track Chart 2008	10/25/2011	TRUE TRUE
Passaic & Harsimus Branch		Passaic River CR Mnfctrs		Conrail Philadelphia Division Track Chart 1999 Conrail Philadelphia Division Track Chart 1999	10/21/2011	
Passaic & Harsimus Branch Passaic & Harsimus Branch				•		TRUE TRUE
Passaic & Harsimus Branch		Lincoln Highway Foundry St		Conrail Philadelphia Division Track Chart 1999 Conrail Philadelphia Division Track Chart 1999	10/21/2011	TRUE
Passaic & Harsimus Branch		CR Mnfctrs		Conrail Philadelphia Division Track Chart 1999	10/21/2011	TRUE
Passaic & Harsimus Branch		Roanke Ave		Conrail Philadelphia Division Track Chart 1999	10/21/2011	TRUE
Passaic & Harsimus Branch		CR NWK/NY		Conrail Philadelphia Division Track Chart 1999	10/21/2011	TRUE
Passaic & Harsimus Branch		South Charles St		Conrail Philadelphia Division Track Chart 1999	10/21/2011	TRUE
Passaic & Harsimus Branch		Magazine St		Conrail Philadelphia Division Track Chart 1999	10/21/2011	TRUE
Passaic & Harsimus Branch		Niagara St		Conrail Philadelphia Division Track Chart 1999	10/21/2011	TRUE
Passaic & Harsimus Branch		Wilson Ave		Conrail Philadelphia Division Track Chart 1999	10/21/2011	TRUE
Passaic & Harsimus Branch		Ave I		Conrail Philadelphia Division Track Chart 1999	10/21/2011	TRUE
Passaic & Harsimus Branch	1	Bay Ave		Conrail Philadelphia Division Track Chart 1999	10/21/2011	TRUE
Passaic & Harsimus Branch		Dead Ditch		Conrail Philadelphia Division Track Chart 1999	10/21/2011	TRUE
National Docks Secondary		CR River Line		Conrail Philadelphia Division Track Chart 1999	10/25/2011	TRUE
National Docks Secondary	1	CR River Line		Conrail Philadelphia Division Track Chart 1999	10/25/2011	TRUE
National Docks Secondary	1.05	NJT Morristown Line		Conrail Philadelphia Division Track Chart 1999	10/25/2011	TRUE
National Docks Secondary	1.8	Wayne St	10/25/2011	Conrail Philadelphia Division Track Chart 1999	10/25/2011	TRUE
National Docks Secondary	1.99	Bright St	10/25/2011	Conrail Philadelphia Division Track Chart 1999	10/25/2011	TRUE
National Docks Secondary	2.19	Grand St	10/25/2011	Conrail Philadelphia Division Track Chart 1999	10/25/2011	TRUE
National Docks Secondary	2.32	Pacific Ave	10/25/2011	Conrail Philadelphia Division Track Chart 1999	10/25/2011	TRUE
National Docks Secondary	2.67	Johnson Ave	10/25/2011	Conrail Philadelphia Division Track Chart 1999	10/25/2011	TRUE
National Docks Secondary	2.77	HBLR	10/25/2011	Conrail Philadelphia Division Track Chart 1999	10/25/2011	TRUE
National Docks Secondary	4.08	Linden Ave	10/25/2011	Conrail Philadelphia Division Track Chart 1999	10/25/2011	TRUE
National Docks Secondary	5.16	Brown Place	10/25/2011	Conrail Philadelphia Division Track Chart 1999	10/25/2011	TRUE
National Docks Secondary	5.38	CR Byne Ind	10/25/2011	Conrail Philadelphia Division Track Chart 1999	10/25/2011	TRUE
National Docks Secondary	5.58	Garfield Ave	10/25/2011	Conrail Philadelphia Division Track Chart 1999	10/25/2011	TRUE
National Docks Secondary	5.75	Avenue C	10/25/2011	Conrail Philadelphia Division Track Chart 1999	10/25/2011	TRUE
National Docks Secondary		Avenue D		Conrail Philadelphia Division Track Chart 1999	10/25/2011	TRUE
National Docks Secondary		Kennedy Blvd		Conrail Philadelphia Division Track Chart 1999	10/25/2011	TRUE
National Docks Secondary		Route 440		Conrail Philadelphia Division Track Chart 1999	10/25/2011	TRUE
National Docks Secondary		Newark Bay		Conrail Philadelphia Division Track Chart 1999	10/25/2011	TRUE
Amboy Secondary		Stevens Rd		Conrail Philadelphia Division Track Chart 1999	10/26/2011	TRUE
Amboy Secondary		Ernston Road		Conrail Philadelphia Division Track Chart 1999	10/26/2011	TRUE
Amboy Secondary		Bordentown Road		Conrail Philadelphia Division Track Chart 1999	10/26/2011	TRUE
Amboy Secondary		Tenents Creek		Conrail Philadelphia Division Track Chart 1999	10/26/2011	TRUE
Amboy Secondary		Deep Run		Conrail Philadelphia Division Track Chart 1999 Conrail Philadelphia Division Track Chart 1999	10/26/2011	TRUE
Amboy Secondary Amboy Secondary		South River Gatzmer Ave		Conrail Philadelphia Division Track Chart 1999  Conrail Philadelphia Division Track Chart 1999	10/26/2011	TRUE TRUE
Amboy Secondary  Amboy Secondary	1	Poss Hol Rd		Conrail Philadelphia Division Track Chart 1999  Conrail Philadelphia Division Track Chart 1999	10/26/2011	TRUE
Chemical Coast Secondary		Peddiditch		Conrail Philadelphia Division Track Chart 1999  Conrail Philadelphia Division Track Chart 1999		TRUE
Chemical Coast Secondary		Bound Creek		Conrail Philadelphia Division Track Chart 1999  Conrail Philadelphia Division Track Chart 1999	10/26/2011	TRUE
Chemical Coast Secondary		Trunbull St		Conrail Philadelphia Division Track Chart 1999	10/26/2011	TRUE
Chemical Coast Secondary		Port Ave Br		Conrail Philadelphia Division Track Chart 1999	10/26/2011	TRUE
Chemical Coast Secondary		Magolia Ave		Conrail Philadelphia Division Track Chart 1999	10/26/2011	TRUE
Chemical Coast Secondary		Livingston St		Conrail Philadelphia Division Track Chart 1999	10/26/2011	TRUE
Chemical Coast Secondary		Franklin St		Conrail Philadelphia Division Track Chart 1999	10/26/2011	TRUE
Chemical Coast Secondary		First Ave		Conrail Philadelphia Division Track Chart 1999	10/26/2011	TRUE
Chemical Coast Secondary		Second Ave		Conrail Philadelphia Division Track Chart 1999	10/26/2011	TRUE
Chemical Coast Secondary		Third Ave		Conrail Philadelphia Division Track Chart 1999	10/26/2011	TRUE
Chemical Coast Secondary		Elizabeth River		Conrail Philadelphia Division Track Chart 1999	10/26/2011	TRUE
Chemical Coast Secondary		Storm Sewer		Conrail Philadelphia Division Track Chart 1999	10/26/2011	TRUE
Chemical Coast Secondary		Oil Pipes		Conrail Philadelphia Division Track Chart 1999	10/26/2011	TRUE
Chemical Coast Secondary		Morses Creek		Conrail Philadelphia Division Track Chart 1999	10/26/2011	TRUE
				<del>-</del>		
Chemical Coast Secondary		Pyles Creek	10/26/2011	Conrail Philadelphia Division Track Chart 1999	10/26/2011	TRUE
	13.2	Pyles Creek Debra Place		Conrail Philadelphia Division Track Chart 1999 Conrail Philadelphia Division Track Chart 1999	10/26/2011 10/26/2011	TRUE TRUE

Line Name Chemical Coast Secondary Port Reading Secondary	3.22 4.61	Structure_Name PA/W RR New Brunswick Road		Source Conrail Philadelphia Division Track Chart 1999	Creation Date 10/26/2011	Edited TRUE
Chemical Coast Secondary Port Reading Secondary	19.76 3.22 4.61	PA/W RR New Brunswick Road	10/26/2011			
Port Reading Secondary	3.22 4.61	New Brunswick Road			-, -, -	
Port Reading Secondary			10/2//2011	Conrail Philadelphia Division Track Chart 1999	10/27/2011	TRUE
Port Reading Secondary Port Reading Secondary Port Reading Secondary Port Reading Secondary	5.43	Ambrose Brook	10/27/2011	Conrail Philadelphia Division Track Chart 1999	10/27/2011	TRUE
Port Reading Secondary Port Reading Secondary Port Reading Secondary		Stream	10/27/2011	Conrail Philadelphia Division Track Chart 1999	10/27/2011	TRUE
Port Reading Secondary Port Reading Secondary	11.11	Conrail Perth Amboy	10/27/2011	Conrail Philadelphia Division Track Chart 1999	10/27/2011	TRUE
Port Reading Secondary	11.58	Plainfield Av	10/27/2011	Conrail Philadelphia Division Track Chart 1999	10/27/2011	TRUE
		Clive St		Conrail Philadelphia Division Track Chart 1999	10/27/2011	TRUE
Dort Pooding Secondary		Parsonac Rd		Conrail Philadelphia Division Track Chart 1999	10/27/2011	TRUE
		Evergreen Ave		Conrail Philadelphia Division Track Chart 1999	10/27/2011	TRUE
Port Reading Secondary Port Reading Secondary		Garden State Parkway Gill Lane		Conrail Philadelphia Division Track Chart 1999 Conrail Philadelphia Division Track Chart 1999	10/27/2011	TRUE TRUE
Port Reading Secondary		Route 9		Conrail Philadelphia Division Track Chart 1999	10/27/2011	TRUE
Port Reading Secondary		Stream		Conrail Philadelphia Division Track Chart 1999	10/27/2011	TRUE
Port Reading Secondary		Stream		Conrail Philadelphia Division Track Chart 1999	10/27/2011	TRUE
Southern Secondary		Pine Brook	_	Conrail Philadelphia Division Track Chart 1999	10/27/2011	TRUE
Southern Secondary	50.52	Mill Pond Creek		Conrail Philadelphia Division Track Chart 1999	10/27/2011	TRUE
Southern Secondary	51.38	Manasquanni River	10/27/2011	Conrail Philadelphia Division Track Chart 1999	10/27/2011	TRUE
Southern Secondary	51.96	Manasquanni River	10/27/2011	Conrail Philadelphia Division Track Chart 1999	10/27/2011	TRUE
Southern Secondary	55.55	Haystack Brook	10/27/2011	Conrail Philadelphia Division Track Chart 1999	10/27/2011	TRUE
Southern Secondary	56.6	Metednkriver		Conrail Philadelphia Division Track Chart 1999	10/27/2011	TRUE
Southern Secondary		Sbmetnkriver		Conrail Philadelphia Division Track Chart 1999	10/27/2011	TRUE
Southern Secondary		Lake Caroljo		Conrail Philadelphia Division Track Chart 1999	10/27/2011	TRUE
Southern Secondary		Toms River		Conrail Philadelphia Division Track Chart 1999	10/27/2011	TRUE
West Trenton Line		Royce Creek		Conrail Philadelphia Division Track Chart 1999 Conrail Philadelphia Division Track Chart 1999	11/10/2011	TRUE TRUE
West Trenton Line West Trenton Line		Royce Creek Royce Creek	_	Conrail Philadelphia Division Track Chart 1999  Conrail Philadelphia Division Track Chart 1999	11/10/2011	TRUE
West Trenton Line West Trenton Line		Cattle Pass		Conrail Philadelphia Division Track Chart 1999  Conrail Philadelphia Division Track Chart 1999	11/10/2011	TRUE
West Trenton Line		Pike Brook		Conrail Philadelphia Division Track Chart 1999	11/10/2011	TRUE
West Trenton Line		Roaring Brook		Conrail Philadelphia Division Track Chart 1999	11/10/2011	TRUE
West Trenton Line		Stream		Conrail Philadelphia Division Track Chart 1999	11/10/2011	TRUE
West Trenton Line	46.57	Stream/Road	11/10/2011	Conrail Philadelphia Division Track Chart 1999	11/10/2011	TRUE
West Trenton Line	45.54	Rock Brook	11/10/2011	Conrail Philadelphia Division Track Chart 1999	11/10/2011	TRUE
West Trenton Line	45.42	Stream	11/10/2011	Conrail Philadelphia Division Track Chart 1999	11/10/2011	TRUE
West Trenton Line	43.38	Amwell Rd	11/10/2011	Conrail Philadelphia Division Track Chart 1999	11/10/2011	TRUE
West Trenton Line		Bedens Brook		Conrail Philadelphia Division Track Chart 1999	11/10/2011	TRUE
West Trenton Line		Grenwood Av		Conrail Philadelphia Division Track Chart 1999	11/10/2011	TRUE
West Trenton Line		Stream		Conrail Philadelphia Division Track Chart 1999	11/10/2011	TRUE
West Trenton Line		Mine Road		Conrail Philadelphia Division Track Chart 1999	11/10/2011	TRUE
West Trenton Line		Route 518 Stream		Conrail Philadelphia Division Track Chart 1999 Conrail Philadelphia Division Track Chart 1999	11/10/2011 11/10/2011	TRUE TRUE
West Trenton Line West Trenton Line		Hihohla Brook		Conrail Philadelphia Division Track Chart 1999  Conrail Philadelphia Division Track Chart 1999	11/10/2011	TRUE
West Trenton Line		Tits Mil Rd		Conrail Philadelphia Division Track Chart 1999	11/10/2011	TRUE
West Trenton Line		Baldwin Brook		Conrail Philadelphia Division Track Chart 1999	11/10/2011	TRUE
West Trenton Line		Broemel Ave		Conrail Philadelphia Division Track Chart 1999	11/10/2011	TRUE
West Trenton Line	36.16	Route 48	11/10/2011	Conrail Philadelphia Division Track Chart 1999	11/10/2011	TRUE
West Trenton Line	34.88	Route 95	11/10/2011	Conrail Philadelphia Division Track Chart 1999	11/10/2011	TRUE
West Trenton Line	33.91	Scotch Rd	11/10/2011	Conrail Philadelphia Division Track Chart 1999	11/10/2011	TRUE
West Trenton Line	33.25	Parkway Ave	11/10/2011	Conrail Philadelphia Division Track Chart 1999	11/10/2011	TRUE
West Trenton Line		Asylum Rd		Conrail Philadelphia Division Track Chart 1999	11/10/2011	TRUE
West Trenton Line		Abandoned RR		Conrail Philadelphia Division Track Chart 1999	11/10/2011	TRUE
West Trenton Line	31.38	Delaware River	11/10/2011	Conrail Philadelphia Division Track Chart 1999	11/10/2011	TRUE
Waterfront Connection	0.00	Marthaund DATU	11/14/2011	NII Transit Dhusiaal Characteristic 2005	11/14/2011	TD1:-
(Reverse Kearny)	0.35	Westbound PATH	+	NJ Transit Physical Characteristics 2005	11/14/2011	TRUE
Waterfront Connection	0.35	Contar Stroot Branch	11/14/2011	NII Transit Physical Characteristics 2005	11/14/2011	TDITE
(Reverse Kearny) Orange Branch		Center Street Branch Branch Brook Park	11/14/2011	NJ Transit Physical Characteristics 2005  Conrail Philadelphia Division Track Chart 1999	11/14/2011	TRUE TRUE
Orange Branch		Franklin Av		Conrail Philadelphia Division Track Chart 1999	11/14/2011	TRUE
Sayreville Secondary		Main St		Conrail Philadelphia Division Track Chart 1999	11/14/2011	TRUE
Sayreville Secondary		Crossman Creek		Conrail Philadelphia Division Track Chart 1999	11/14/2011	TRUE
Sayreville Secondary		Minniska Av		Conrail Philadelphia Division Track Chart 1999	11/14/2011	TRUE
Sayreville Secondary		Claypit Spr		Conrail Philadelphia Division Track Chart 1999	11/14/2011	TRUE
Sayreville Secondary		South River		Conrail Philadelphia Division Track Chart 1999	11/14/2011	TRUE
Sayreville Secondary		New Jersey Turnpike		Conrail Philadelphia Division Track Chart 1999	11/14/2011	TRUE
Sayreville Secondary		Lawrence Brook	_	Conrail Philadelphia Division Track Chart 1999	11/14/2011	TRUE
River Line		CR Northern Branch		Conrail Philadelphia Division Track Chart 1999	11/14/2011	TRUE
River Line		Tidal Water		Conrail Philadelphia Division Track Chart 1999	11/14/2011	TRUE
River Line		Bellmans Creek		Conrail Philadelphia Division Track Chart 1999	11/14/2011	TRUE
River Line		Overpeck Creek		Conrail Philadelphia Division Track Chart 1999	11/14/2011	TRUE
River Line		River Rd		Conrail Philadelphia Division Track Chart 1999	11/14/2011	TRUE
River Line		Newbridge Creek Newbridge Creek		Conrail Philadelphia Division Track Chart 1999 Conrail Philadelphia Division Track Chart 1999	11/14/2011	TRUE TRUE
River Line River Line		Schrinbc Creek		Conrail Philadelphia Division Track Chart 1999  Conrail Philadelphia Division Track Chart 1999	11/14/2011	TRUE
		Psgway		Conrail Philadelphia Division Track Chart 1999  Conrail Philadelphia Division Track Chart 1999	11/14/2011	TRUE
		Psgway		Conrail Philadelphia Division Track Chart 1999	11/14/2011	TRUE
River Line River Line	14 56					

	1		Date		Creation	
Line Name	МР	Structure Name	Modified	Source	Date	Edited
River Line		Tappan Run		Conrail Philadelphia Division Track Chart 1999	11/14/2011	TRUE
River Line		Tappan Run		Conrail Philadelphia Division Track Chart 1999	11/14/2011	TRUE
River Line		Tappan Run		Conrail Philadelphia Division Track Chart 1999	11/14/2011	TRUE
Northeast Corridor Line		Northern Secondary		NJ Transit Physical Characteristics 2005	11/14/2011	TRUE
Northeast Corridor Line	3.1	NYS&W	11/14/2011	NJ Transit Physical Characteristics 2005	11/14/2011	TRUE
Northeast Corridor Line	3.82	Secaucus Rd	11/14/2011	NJ Transit Physical Characteristics 2005	11/14/2011	TRUE
Northeast Corridor Line	4.18	Division Creek	11/14/2011	NJ Transit Physical Characteristics 2005	11/14/2011	TRUE
Northeast Corridor Line	4.61	County Rd	11/14/2011	NJ Transit Physical Characteristics 2005	11/14/2011	TRUE
Northeast Corridor Line	4.71	NS Croxton Yard	11/14/2011	NJ Transit Physical Characteristics 2005	11/14/2011	TRUE
Northeast Corridor Line		NJ Turnpike	11/14/2011	NJ Transit Physical Characteristics 2005	11/14/2011	TRUE
Northeast Corridor Line	4.95	NJT Main Line	11/14/2011	NJ Transit Physical Characteristics 2005	11/14/2011	TRUE
Northeast Corridor Line		NS Third Track		NJ Transit Physical Characteristics 2005	11/14/2011	TRUE
Bergen County Line		Berrys Creek		NJ Transit Physical Characteristics 2011	12/2/2011	TRUE
Main Line		Pen Horn Creek		NJ Transit Physical Characteristics 2011	12/2/2011	TRUE
Main Line		Pedestrian Tunnel		NJ Transit Physical Characteristics 2011	12/2/2011	TRUE
Main Line		Pedestrian Tunnel		NJ Transit Physical Characteristics 2011	12/2/2011	TRUE
Main Line		Stream		NJ Transit Physical Characteristics 2011	12/2/2011	TRUE
Main Line		Stream		NJ Transit Physical Characteristics 2011	12/2/2011	TRUE
N. Jersey Coast Ln (No.)		New Brunswick Ave		NJ Transit Physical Characteristics 2011	12/1/2011	TRUE
N. Jersey Coast Ln (No.)		Suckerbrook		NJ Transit Physical Characteristics 2011	12/1/2011	TRUE
N. Jersey Coast Ln (No.)		Leesville Rd		NJ Transit Physical Characteristics 2011	12/1/2011	TRUE
N. Jersey Coast Ln (No.)		Avenel St		NJ Transit Physical Characteristics 2011	12/1/2011	TRUE
N. Jersey Coast Ln (No.)		Pedestrian Tunnel		NJ Transit Physical Characteristics 2011	12/1/2011	TRUE
N. Jersey Coast Ln (No.)		Port Reading Sec CR		NJ Transit Physical Characteristics 2011	12/1/2011	TRUE
N. Jersey Coast Ln (No.)		Freeman St Green St		NJ Transit Physical Characteristics 2011	12/1/2011	TRUE
N. Jersey Coast Ln (No.) N. Jersey Coast Ln (No.)		Green St Heards Brook		NJ Transit Physical Characteristics 2011 NJ Transit Physical Characteristics 2011	12/1/2011 12/1/2011	TRUE TRUE
N. Jersey Coast Ln (No.) N. Jersey Coast Ln (No.)		Pedestrian Tunnel		NJ Transit Physical Characteristics 2011  NJ Transit Physical Characteristics 2011	12/1/2011	TRUE
N. Jersey Coast Lif (No.)		Main St		NJ Transit Physical Characteristics 2011	12/1/2011	TRUE
N. Jersey Coast Ln (No.)		Legion Place		NJ Transit Physical Characteristics 2011	12/1/2011	TRUE
N. Jersey Coast Ln (No.)		NJ Turnpike		NJ Transit Physical Characteristics 2011	12/1/2011	TRUE
N. Jersey Coast Ln (No.)		Springs Creek		NJ Transit Physical Characteristics 2011	12/1/2011	TRUE
N. Jersey Coast Ln (No.)		Maurer Rd		NJ Transit Physical Characteristics 2011	12/1/2011	TRUE
N. Jersey Coast Ln (No.)		Stream		NJ Transit Physical Characteristics 2011	12/1/2011	TRUE
N. Jersey Coast Ln (No.)	1	Pedestrian Tunnel		NJ Transit Physical Characteristics 2011	12/1/2011	TRUE
N. Jersey Coast Ln (So.)	1	Wesley Lack Brook		NJ Transit Physical Characteristics 2011	12/1/2011	TRUE
Freehold Secondary	1	Manalp Crk		Conrail Philadelphia Division Track Chart 1999	2/9/2012	TRUE
Freehold Secondary		Manalp Crk		Conrail Philadelphia Division Track Chart 1999	2/9/2012	TRUE
Freehold Secondary		Manalp Crk	2/9/2012	Conrail Philadelphia Division Track Chart 1999	2/9/2012	TRUE
Freehold Secondary	24.88	Manalp Crk	2/9/2012	Conrail Philadelphia Division Track Chart 1999	2/9/2012	TRUE
Freehold Secondary	19.98	Menrock Brk	2/9/2012	Conrail Philadelphia Division Track Chart 1999	2/9/2012	TRUE
Freehold Secondary	17.91	Farm Rd	2/9/2012	Conrail Philadelphia Division Track Chart 1999	2/9/2012	TRUE
Freehold Secondary	17.49	Menrock Brk	2/9/2012	Conrail Philadelphia Division Track Chart 1999	2/9/2012	TRUE
Freehold Secondary	15.17	Road/Stream	2/9/2012	Conrail Philadelphia Division Track Chart 1999	2/9/2012	TRUE
Freehold Secondary	10.68	Yellow Brook	2/9/2012	Conrail Philadelphia Division Track Chart 1999	2/9/2012	TRUE
Freehold Secondary	8.96	Stream	2/9/2012	Conrail Philadelphia Division Track Chart 1999	2/9/2012	TRUE
Hightstown Industrial	17.28	Cranbury Bk	2/9/2012	Conrail Philadelphia Division Track Chart 1999	2/9/2012	TRUE
Washington Secondary	58	Grand Ave	2/9/2012	NS Harrisburg Division Track Chart 2008	2/9/2012	TRUE
Washington Secondary		Waterway		NS Harrisburg Division Track Chart 2008	2/9/2012	TRUE
Washington Secondary		Cattle Pass		NS Harrisburg Division Track Chart 2008	2/9/2012	TRUE
Washington Secondary		Waterway		NS Harrisburg Division Track Chart 2008	2/9/2012	TRUE
Washington Secondary		Cattle Pass		NS Harrisburg Division Track Chart 2008	2/9/2012	TRUE
Washington Secondary		Farm Rd		NS Harrisburg Division Track Chart 2008	2/9/2012	TRUE
Washington Secondary		Farm Rd		NS Harrisburg Division Track Chart 2008	2/9/2012	TRUE
Washington Secondary		Bright Rd		NS Harrisburg Division Track Chart 2008	2/9/2012	TRUE
Washington Secondary		Waterway		NS Harrisburg Division Track Chart 2008	2/9/2012	TRUE
Washington Secondary	1	Waterway		NS Harrisburg Division Track Chart 2008	2/9/2012	TRUE
Washington Secondary		Waterway		NS Harrisburg Division Track Chart 2008	2/9/2012	TRUE
Washington Secondary		Waterway		NS Harrisburg Division Track Chart 2008	2/9/2012	TRUE
Washington Secondary		Dirt Rd Dirt Rd		NS Harrisburg Division Track Chart 2008	2/9/2012	TRUE
Washington Secondary				NS Harrisburg Division Track Chart 2008 NS Harrisburg Division Track Chart 2008	2/9/2012	TRUE
Washington Secondary Washington Secondary		St Route 31 Waterway		NS Harrisburg Division Track Chart 2008  NS Harrisburg Division Track Chart 2008	2/9/2012 2/9/2012	TRUE TRUE
Washington Secondary Washington Secondary		Cattle Pass		NS Harrisburg Division Track Chart 2008  NS Harrisburg Division Track Chart 2008	2/9/2012	TRUE
Washington Secondary Washington Secondary		Cattle Pass		NS Harrisburg Division Track Chart 2008  NS Harrisburg Division Track Chart 2008	2/9/2012	TRUE
Washington Secondary		Waterway		NS Harrisburg Division Track Chart 2008 NS Harrisburg Division Track Chart 2008	2/9/2012	TRUE
Washington Secondary Washington Secondary		Waterway		NS Harrisburg Division Track Chart 2008 NS Harrisburg Division Track Chart 2008	2/9/2012	TRUE
Washington Secondary Washington Secondary		Waterway		NS Harrisburg Division Track Chart 2008 NS Harrisburg Division Track Chart 2008	2/9/2012	TRUE
Washington Secondary Washington Secondary		Edison Rd		NS Harrisburg Division Track Chart 2008 NS Harrisburg Division Track Chart 2008	2/9/2012	TRUE
Washington Secondary		Farm Rd		NS Harrisburg Division Track Chart 2008	2/9/2012	TRUE
Washington Secondary		Pohatcong Creek		NS Harrisburg Division Track Chart 2008	2/9/2012	TRUE
Washington Secondary		Stewville		NS Harrisburg Division Track Chart 2008	2/9/2012	TRUE
	, 4.01		-1212012			1
	74 61	Farm Rd	2/9/2012	NS Harrisburg Division Track Chart 2008	2/9/2012	TRUE
Washington Secondary Washington Secondary		Farm Rd Farm Rd		NS Harrisburg Division Track Chart 2008  NS Harrisburg Division Track Chart 2008	2/9/2012 2/9/2012	TRUE TRUE

	1		Dete	T	Cuantinu	
Line Name	MP	Structure Name	Date Modified	Source	Creation Date	Edited
Washington Secondary		CO Route 519		NS Harrisburg Division Track Chart 2008	2/9/2012	TRUE
Washington Secondary		Cattle Pass		NS Harrisburg Division Track Chart 2008	2/9/2012	TRUE
Washington Secondary	77.98	Dirt Rd	2/9/2012	NS Harrisburg Division Track Chart 2008	2/9/2012	TRUE
Washington Secondary	79.3	Warren St	2/9/2012	NS Harrisburg Division Track Chart 2008	2/9/2012	TRUE
Washington Secondary	79.75	Stockton St		NS Harrisburg Division Track Chart 2008	2/9/2012	TRUE
Portland Secondary	0.35	Delaware River	2/9/2012	NS Harrisburg Division Track Chart 2008	2/9/2012	TRUE
Portland Secondary		Drainage Rd		NS Harrisburg Division Track Chart 2008	2/9/2012	TRUE
Portland Secondary		Private Rd		NS Harrisburg Division Track Chart 2008	2/9/2012	TRUE
Portland Secondary		Private Rd		NS Harrisburg Division Track Chart 2008	2/9/2012	TRUE
Passaic & Harsimus Branch		Hackensack River Former NJT Boonton Line		Conrail Philadelphia Division Track Chart 1999	10/21/2011	TRUE TRUE
Northeast Corridor Line Northeast Corridor Line		Hackensack River - Portal Draw		NJ Transit Physical Characteristics 2005  NJ Transit Physical Characteristics 2005	11/14/2011	TRUE
Northeast Corridor Line		Private Rd		NJ Transit Physical Characteristics 2005	11/14/2011	TRUE
Northeast Corridor Line		Belleville Tpke		NJ Transit Physical Characteristics 2005	11/14/2011	TRUE
Northeast Corridor Line		Former Seaboard Lead		NJ Transit Physical Characteristics 2005	11/14/2011	TRUE
Northeast Corridor Line		Harrison Tpke		NJ Transit Physical Characteristics 2005	11/14/2011	TRUE
Northeast Corridor Line		Creek		NJ Transit Physical Characteristics 2005	11/14/2011	TRUE
Northeast Corridor Line		NJT Morristown Line		NJ Transit Physical Characteristics 2005	11/14/2011	TRUE
Northeast Corridor Line	7.96	Center Street / PATH	11/14/2011	NJ Transit Physical Characteristics 2005	11/14/2011	TRUE
Northeast Corridor Line	7.98	5th St	11/14/2011	NJ Transit Physical Characteristics 2005	11/14/2011	TRUE
Northeast Corridor Line		4th St	11/14/2011	NJ Transit Physical Characteristics 2005	11/14/2011	TRUE
Northeast Corridor Line		Passaic River Draw		NJ Transit Physical Characteristics 2005	11/14/2011	TRUE
Northeast Corridor Line		Raymond Blvd		NJ Transit Physical Characteristics 2005	11/14/2011	TRUE
Northeast Corridor Line		NJT Bus Lanes		NJ Transit Physical Characteristics 2005	11/14/2011	TRUE
Northeast Corridor Line		Market St		NJ Transit Physical Characteristics 2005	11/14/2011	TRUE
Northeast Corridor Line		Edison Place		NJ Transit Physical Characteristics 2005	11/14/2011	TRUE
Northeast Corridor Line		Lafayette St		NJ Transit Physical Characteristics 2005	11/14/2011	TRUE
Northeast Corridor Line		Green St		NJ Transit Physical Characteristics 2005	11/14/2011	TRUE
Northeast Corridor Line Northeast Corridor Line		Elm St Walnut St		NJ Transit Physical Characteristics 2005  NJ Transit Physical Characteristics 2005	11/14/2011	TRUE TRUE
Northeast Corridor Line  Northeast Corridor Line		Cottage St	, , , -	NJ Transit Physical Characteristics 2005  NJ Transit Physical Characteristics 2005	11/14/2011	TRUE
Northeast Corridor Line		E Kinney St		NJ Transit Physical Characteristics 2005	11/14/2011	TRUE
Northeast Corridor Line		Oliver St		NJ Transit Physical Characteristics 2005	11/14/2011	TRUE
Northeast Corridor Line		Chestnut St		NJ Transit Physical Characteristics 2005	11/14/2011	TRUE
Northeast Corridor Line		Pennington St		NJ Transit Physical Characteristics 2005	11/14/2011	TRUE
Northeast Corridor Line		Tichnor St		NJ Transit Physical Characteristics 2005	11/14/2011	TRUE
Northeast Corridor Line		South St		NJ Transit Physical Characteristics 2005	11/14/2011	TRUE
Northeast Corridor Line		Thomas St		NJ Transit Physical Characteristics 2005	11/14/2011	TRUE
Northeast Corridor Line		Murray St		NJ Transit Physical Characteristics 2005	11/14/2011	TRUE
Northeast Corridor Line	9.89	Astor St	11/14/2011	NJ Transit Physical Characteristics 2005	11/14/2011	TRUE
Northeast Corridor Line	9.94	Ernest St	11/14/2011	NJ Transit Physical Characteristics 2005	11/14/2011	TRUE
Northeast Corridor Line	10	Wright St	11/14/2011	NJ Transit Physical Characteristics 2005	11/14/2011	TRUE
Northeast Corridor Line	10.05	Miller St	11/14/2011	NJ Transit Physical Characteristics 2005	11/14/2011	TRUE
Northeast Corridor Line	10.1	Vanderpool St	11/14/2011	NJ Transit Physical Characteristics 2005	11/14/2011	TRUE
Northeast Corridor Line		Lane Running track		NJ Transit Physical Characteristics 2005	11/14/2011	TRUE
Northeast Corridor Line		McCellan St		NJ Transit Physical Characteristics 2005	11/14/2011	TRUE
Northeast Corridor Line		North Ave		NJ Transit Physical Characteristics 2005	11/14/2011	TRUE
Northeast Corridor Line		Fairmount St		NJ Transit Physical Characteristics 2005	11/14/2011	TRUE
Northeast Corridor Line		Mary St		NJ Transit Physical Characteristics 2005  NJ Transit Physical Characteristics 2005	11/14/2011	TRUE
Northeast Corridor Line Northeast Corridor Line		Magnolia St Chestnut St		NJ Transit Physical Characteristics 2005  NJ Transit Physical Characteristics 2005	11/14/2011 11/14/2011	TRUE
Northeast Corridor Line		Morris Ave		NJ Transit Physical Characteristics 2005  NJ Transit Physical Characteristics 2005	11/14/2011	TRUE
Northeast Corridor Line		E'Port Secondary		NJ Transit Physical Characteristics 2005	11/14/2011	TRUE
Northeast Corridor Line		Private Rd		NJ Transit Physical Characteristics 2005	11/14/2011	TRUE
Northeast Corridor Line		Pedestrian Tunnel		NJ Transit Physical Characteristics 2005	11/14/2011	TRUE
Northeast Corridor Line		W. Grand St		NJ Transit Physical Characteristics 2005	11/14/2011	TRUE
Northeast Corridor Line	14.22	W. Jersey St		NJ Transit Physical Characteristics 2005	11/14/2011	TRUE
Northeast Corridor Line	14.45	Elizabeth River	11/14/2011	NJ Transit Physical Characteristics 2005	11/14/2011	TRUE
Northeast Corridor Line	14.49	Rahway Ave	11/14/2011	NJ Transit Physical Characteristics 2005	11/14/2011	TRUE
Northeast Corridor Line		South St		NJ Transit Physical Characteristics 2005	11/14/2011	TRUE
Northeast Corridor Line		Elmora Ave		NJ Transit Physical Characteristics 2005	11/14/2011	TRUE
Northeast Corridor Line		Tannery Creek		NJ Transit Physical Characteristics 2005	11/14/2011	TRUE
Northeast Corridor Line		Wood Ave		NJ Transit Physical Characteristics 2005	11/14/2011	TRUE
Northeast Corridor Line		Pearl St		NJ Transit Physical Characteristics 2005	11/14/2011	TRUE
Northeast Corridor Line		West Creek		NJ Transit Physical Characteristics 2005	11/14/2011	TRUE
Northeast Corridor Line		Stiles St		NJ Transit Physical Characteristics 2005	11/14/2011	TRUE
Northeast Corridor Line		Scott Ave		NJ Transit Physical Characteristics 2005	11/14/2011	TRUE
Northeast Corridor Line Northeast Corridor Line		Grand Ave Rahway River		NJ Transit Physical Characteristics 2005  NJ Transit Physical Characteristics 2005	11/14/2011 11/14/2011	TRUE
Northeast Corridor Line Northeast Corridor Line		Main St		NJ Transit Physical Characteristics 2005  NJ Transit Physical Characteristics 2005	11/14/2011	TRUE
Northeast Corridor Line  Northeast Corridor Line		Poplar St		NJ Transit Physical Characteristics 2005  NJ Transit Physical Characteristics 2005	11/14/2011	TRUE
Northeast Corridor Line		Irving & Cherry Sts		NJ Transit Physical Characteristics 2005	11/14/2011	TRUE
Northeast Corridor Line		Milton Ave		NJ Transit Physical Characteristics 2005	11/14/2011	TRUE
Northeast Corridor Line		Commerce Ave		NJ Transit Physical Characteristics 2005	11/14/2011	TRUE
Northeast Corridor Line		Hazelwood Ave		NJ Transit Physical Characteristics 2005	11/14/2011	TRUE
			, ,,	, , ,	, , - , - 0 - 1	

			Date		Creation	
Line Name	MP	Structure_Name	Modified	Source	Date	Edited
Northeast Corridor Line		Withers Ave	_	NJ Transit Physical Characteristics 2005	11/14/2011	TRUE
Northeast Corridor Line		NJT North Jersey Coast Line		NJ Transit Physical Characteristics 2005	11/14/2011	TRUE
Northeast Corridor Line	1	Innan Ave		NJ Transit Physical Characteristics 2005	11/14/2011	TRUE
Northeast Corridor Line		Stream		NJ Transit Physical Characteristics 2005	11/14/2011	TRUE
Northeast Corridor Line		St George Ave Sucker Brook		NJ Transit Physical Characteristics 2005	11/14/2011	TRUE TRUE
Northeast Corridor Line Northeast Corridor Line		Stream		NJ Transit Physical Characteristics 2005  NJ Transit Physical Characteristics 2005	11/14/2011	TRUE
Northeast Corridor Line		Oak Tree Rd		NJ Transit Physical Characteristics 2005	11/14/2011	TRUE
Northeast Corridor Line		Stream		NJ Transit Physical Characteristics 2005	11/14/2011	TRUE
Northeast Corridor Line		Garden State Parkway	_	NJ Transit Physical Characteristics 2005	11/14/2011	TRUE
Northeast Corridor Line		South Wood Ave		NJ Transit Physical Characteristics 2005	11/14/2011	TRUE
Northeast Corridor Line	23.44	Stream	11/14/2011	NJ Transit Physical Characteristics 2005	11/14/2011	TRUE
Northeast Corridor Line	24.08	Evergreen Ave	11/14/2011	NJ Transit Physical Characteristics 2005	11/14/2011	TRUE
Northeast Corridor Line		Parsonage Rd		NJ Transit Physical Characteristics 2005	11/14/2011	TRUE
Northeast Corridor Line		Port Reading Secondary		NJ Transit Physical Characteristics 2005	11/14/2011	TRUE
Northeast Corridor Line		Stream	_	NJ Transit Physical Characteristics 2005	11/14/2011	TRUE
Northeast Corridor Line		Grove Ave	_	NJ Transit Physical Characteristics 2005	11/14/2011	TRUE
Northeast Corridor Line Northeast Corridor Line		Main St Lake St		NJ Transit Physical Characteristics 2005  NJ Transit Physical Characteristics 2005	11/14/2011	TRUE TRUE
Northeast Corridor Line		Perth Amboy Running Track		NJ Transit Physical Characteristics 2005	11/14/2011	TRUE
Northeast Corridor Line		Memorial Parkway		NJ Transit Physical Characteristics 2005  NJ Transit Physical Characteristics 2005	11/14/2011	TRUE
Northeast Corridor Line		Talmadge Rd		NJ Transit Physical Characteristics 2005	11/14/2011	TRUE
Northeast Corridor Line	1	Stream		NJ Transit Physical Characteristics 2005	11/14/2011	TRUE
Northeast Corridor Line		Plainfield Ave		NJ Transit Physical Characteristics 2005	11/14/2011	TRUE
Northeast Corridor Line	29.42	Sutton Ave		NJ Transit Physical Characteristics 2005	11/14/2011	TRUE
Northeast Corridor Line	30.51	Stream	11/14/2011	NJ Transit Physical Characteristics 2005	11/14/2011	TRUE
Northeast Corridor Line	30.8	River Rd	11/14/2011	NJ Transit Physical Characteristics 2005	11/14/2011	TRUE
Northeast Corridor Line	30.92	Raritan River	11/14/2011	NJ Transit Physical Characteristics 2005	11/14/2011	TRUE
Northeast Corridor Line	1	Route 18		NJ Transit Physical Characteristics 2005	11/14/2011	TRUE
Northeast Corridor Line		Johnson Drive		NJ Transit Physical Characteristics 2005	11/14/2011	TRUE
Northeast Corridor Line	1	Nelson St		NJ Transit Physical Characteristics 2005	11/14/2011	TRUE
Northeast Corridor Line		George St		NJ Transit Physical Characteristics 2005	11/14/2011	TRUE TRUE
Northeast Corridor Line Northeast Corridor Line		Easton Ave French St		NJ Transit Physical Characteristics 2005  NJ Transit Physical Characteristics 2005	11/14/2011	TRUE
Northeast Corridor Line		Joyce Kilmer Ave		NJ Transit Physical Characteristics 2005	11/14/2011	TRUE
Northeast Corridor Line		Patterson St	_	NJ Transit Physical Characteristics 2005	11/14/2011	TRUE
Northeast Corridor Line		Bayard St		NJ Transit Physical Characteristics 2005	11/14/2011	TRUE
Gladstone Line		Waterway		NJ Transit Physical Characteristics 2011	12/1/2011	TRUE
Gladstone Line	24.03	Waterway	12/1/2011	NJ Transit Physical Characteristics 2011	12/1/2011	TRUE
Gladstone Line	24.97	Waterway	12/1/2011	NJ Transit Physical Characteristics 2011	12/1/2011	TRUE
Gladstone Line	25.45	Waterway	_	NJ Transit Physical Characteristics 2011	12/1/2011	TRUE
Gladstone Line		Waterway	_	NJ Transit Physical Characteristics 2011	12/1/2011	TRUE
Gladstone Line		Waterway		NJ Transit Physical Characteristics 2011	12/1/2011	TRUE
Gladstone Line		Waterway		NJ Transit Physical Characteristics 2011	12/1/2011	TRUE
Gladstone Line Gladstone Line		Waterway Waterway	_	NJ Transit Physical Characteristics 2011  NJ Transit Physical Characteristics 2011	12/1/2011 12/1/2011	TRUE TRUE
Gladstone Line	1	Waterway		NJ Transit Physical Characteristics 2011	12/1/2011	TRUE
Gladstone Line		Penns Brook		NJ Transit Physical Characteristics 2011	12/1/2011	TRUE
Gladstone Line		Waterway		NJ Transit Physical Characteristics 2011	12/1/2011	TRUE
Gladstone Line		Cattlepass		NJ Transit Physical Characteristics 2011	12/1/2011	TRUE
Gladstone Line	37.7	Waterway		NJ Transit Physical Characteristics 2011	12/1/2011	TRUE
Gladstone Line	38.11	Waterway	12/1/2011	NJ Transit Physical Characteristics 2011	12/1/2011	TRUE
Gladstone Line	38.78	Waterway	12/1/2011	NJ Transit Physical Characteristics 2011	12/1/2011	TRUE
Gladstone Line		Waterway		NJ Transit Physical Characteristics 2011	12/1/2011	TRUE
Gladstone Line		Waterway		NJ Transit Physical Characteristics 2011	12/1/2011	TRUE
Gladstone Line		Waterway		NJ Transit Physical Characteristics 2011	12/1/2011	TRUE
Gladstone Line		Peapack Brook		NJ Transit Physical Characteristics 2011	12/1/2011	TRUE
Gladstone Line Montclair Line		Peapack Brook Park Ave		NJ Transit Physical Characteristics 2011  NJ Transit Physical Characteristics 2011	12/1/2011 12/1/2011	TRUE
Montclair Line		Washington Ave		NJ Transit Physical Characteristics 2011  NJ Transit Physical Characteristics 2011	12/1/2011	TRUE
Montclair Line		Toney's Brook		NJ Transit Physical Characteristics 2011	12/1/2011	TRUE
Montclair-Boonton Line		Stream		NJ Transit Physical Characteristics 2011	12/1/2011	TRUE
Montclair-Boonton Line		Stream		NJ Transit Physical Characteristics 2011	12/1/2011	TRUE
Montclair-Boonton Line	22.65	Waterway	12/1/2011	NJ Transit Physical Characteristics 2011	12/1/2011	TRUE
Montclair-Boonton Line	26.7	Route 287	12/1/2011	NJ Transit Physical Characteristics 2011	12/1/2011	TRUE
Montclair-Boonton Line		Waterway		NJ Transit Physical Characteristics 2011	12/1/2011	TRUE
Montclair-Boonton Line		Waterway		NJ Transit Physical Characteristics 2011	12/1/2011	TRUE
Montclair-Boonton Line		Pedestrian Tunnel		NJ Transit Physical Characteristics 2011	12/1/2011	TRUE
Montclair-Boonton Line		Rockaway River	_	NJ Transit Physical Characteristics 2011	12/1/2011	TRUE
Montclair-Boonton Line		Waterway		NJ Transit Physical Characteristics 2011	12/1/2011	TRUE
Montclair-Boonton Line  Portland Secondary		Waterway Private Rd		NJ Transit Physical Characteristics 2011  NS Harrisburg Division Track Chart 2008	12/1/2011 2/9/2012	TRUE TRUE
Portland Secondary Portland Secondary		Private Rd		NS Harrisburg Division Track Chart 2008  NS Harrisburg Division Track Chart 2008	2/9/2012	TRUE
Portland Secondary		Stouts Ln		NS Harrisburg Division Track Chart 2008	2/9/2012	TRUE
Portland Secondary		Cattle Pass	_	NS Harrisburg Division Track Chart 2008	2/9/2012	TRUE
	0.00		-, -, -012		1 , - ,	

			Date		Creation	
Line Name	MP	Structure_Name	Modified	Source	Date	Edited
Portland Secondary	_	Delaware River		NS Harrisburg Division Track Chart 2008	2/9/2012	TRUE
Raritan Valley Line		Creek		NJ Transit Physical Characteristics 2005	11/12/2011	TRUE
Raritan Valley Line	55.2	Creek		NJ Transit Physical Characteristics 2005	11/12/2011	TRUE
Raritan Valley Line	53.18	Willough Creek		NJ Transit Physical Characteristics 2005	11/12/2011	TRUE
Raritan Valley Line	44.47	Creek	11/12/2011	NJ Transit Physical Characteristics 2005	11/12/2011	TRUE
Gladstone Line	21.57	Passaic Ave	12/1/2011	NJ Transit Physical Characteristics 2011	12/1/2011	TRUE
Northeast Corridor Line	31.75	Townsend St	11/14/2011	NJ Transit Physical Characteristics 2005	11/14/2011	TRUE
Northeast Corridor Line	31.8	Suydam St	11/14/2011	NJ Transit Physical Characteristics 2005	11/14/2011	TRUE
Northeast Corridor Line	31.9	Handy St	11/14/2011	NJ Transit Physical Characteristics 2005	11/14/2011	TRUE
Northeast Corridor Line	34.19	Stream	11/14/2011	NJ Transit Physical Characteristics 2005	11/14/2011	TRUE
Northeast Corridor Line		Stream		NJ Transit Physical Characteristics 2005	11/14/2011	TRUE
Northeast Corridor Line		Oakley's Brook		NJ Transit Physical Characteristics 2005	11/14/2011	TRUE
Northeast Corridor Line		Oakley's Brook		NJ Transit Physical Characteristics 2005	11/14/2011	TRUE
Northeast Corridor Line		Deans Lane		NJ Transit Physical Characteristics 2005	11/14/2011	TRUE
Northeast Corridor Line		Stream		NJ Transit Physical Characteristics 2005	11/14/2011	TRUE
Northeast Corridor Line	_	Dean Pond Rd		NJ Transit Physical Characteristics 2005	11/14/2011	TRUE
Northeast Corridor Line		Lawrence Brook		NJ Transit Physical Characteristics 2005	11/14/2011	TRUE
Northeast Corridor Line	_	Lawrence Brook		NJ Transit Physical Characteristics 2005	11/14/2011	TRUE
Northeast Corridor Line		Lawrence Brook		NJ Transit Physical Characteristics 2005	11/14/2011	TRUE
Northeast Corridor Line		Devils Run		NJ Transit Physical Characteristics 2005	11/14/2011	TRUE
Northeast Corridor Line		Millstone River		NJ Transit Physical Characteristics 2005	11/14/2011	TRUE
Northeast Corridor Line		Swingers Race		NJ Transit Physical Characteristics 2005	11/14/2011	TRUE
Northeast Corridor Line		Stream		NJ Transit Physical Characteristics 2005	11/14/2011	TRUE
Northeast Corridor Line		Stream		NJ Transit Physical Characteristics 2005	11/14/2011	TRUE
Northeast Corridor Line		Stream .		NJ Transit Physical Characteristics 2005	11/14/2011	TRUE
Northeast Corridor Line		Assampink Creek		NJ Transit Physical Characteristics 2005	11/14/2011	TRUE
Northeast Corridor Line	_	Stream Colemans Creek		NJ Transit Physical Characteristics 2005		TRUE
Northeast Corridor Line		Stream		NJ Transit Physical Characteristics 2005 NJ Transit Physical Characteristics 2005	11/14/2011 11/14/2011	TRUE TRUE
Northeast Corridor Line Northeast Corridor Line		Nottingham Way	_	NJ Transit Physical Characteristics 2005  NJ Transit Physical Characteristics 2005	11/14/2011	TRUE
Northeast Corridor Line		Assampink Creek		NJ Transit Physical Characteristics 2005  NJ Transit Physical Characteristics 2005	11/14/2011	TRUE
Northeast Corridor Line		Bridge St		NJ Transit Physical Characteristics 2005	11/14/2011	TRUE
Northeast Corridor Line		South Warren St		NJ Transit Physical Characteristics 2005	11/14/2011	TRUE
Northeast Corridor Line	_	Route 29 North		NJ Transit Physical Characteristics 2005	11/14/2011	TRUE
Northeast Corridor Line		Route 29 South		NJ Transit Physical Characteristics 2005	11/14/2011	TRUE
Northeast Corridor Line		Delaware River		NJ Transit Physical Characteristics 2005	11/14/2011	TRUE
Raritan Valley Line		Creek		NJ Transit Physical Characteristics 2005	11/12/2011	TRUE
Lehigh Line		Pleasant Rum Road		NS Harrisburg Division Track Chart 2008	10/25/2011	TRUE
Lehigh Line		Waterway		NS Harrisburg Division Track Chart 2008	10/25/2011	TRUE
Lehigh Line		Creek		NS Harrisburg Division Track Chart 2008	10/25/2011	TRUE
Lehigh Line	49.28	Creek		NS Harrisburg Division Track Chart 2008	10/25/2011	TRUE
Lehigh Line	49.31	River Road	10/25/2011	NS Harrisburg Division Track Chart 2008	10/25/2011	TRUE
Lehigh Line	50.07	Creek	10/25/2011	NS Harrisburg Division Track Chart 2008	10/25/2011	TRUE
Lehigh Line	50.69	Raritan River	10/25/2011	NS Harrisburg Division Track Chart 2008	10/25/2011	TRUE
Lehigh Line	51.52	Creek	10/25/2011	NS Harrisburg Division Track Chart 2008	10/25/2011	TRUE
Lehigh Line	52.01	Waterway	10/25/2011	NS Harrisburg Division Track Chart 2008	10/25/2011	TRUE
Lehigh Line	52.53	Creek	10/25/2011	NS Harrisburg Division Track Chart 2008	10/25/2011	TRUE
Lehigh Line	53.45	Creek	10/25/2011	NS Harrisburg Division Track Chart 2008	10/25/2011	TRUE
Lehigh Line	53.72	Raritan River	10/25/2011	NS Harrisburg Division Track Chart 2008	10/25/2011	TRUE
Lehigh Line	54.78	Creek	10/25/2011	NS Harrisburg Division Track Chart 2008	10/25/2011	TRUE
Lehigh Line	56.61	Creek	10/25/2011	NS Harrisburg Division Track Chart 2008	10/25/2011	TRUE
Lehigh Line	57.17	Raritan River	10/25/2011	NS Harrisburg Division Track Chart 2008	10/25/2011	TRUE
Lehigh Line		Creek		NS Harrisburg Division Track Chart 2008	10/25/2011	TRUE
Lehigh Line		Creek	_	NS Harrisburg Division Track Chart 2008	10/25/2011	TRUE
Lehigh Line	_	Creek		NS Harrisburg Division Track Chart 2008	10/25/2011	TRUE
Lehigh Line	_	Creek		NS Harrisburg Division Track Chart 2008	10/25/2011	TRUE
Lehigh Line	_	Baptist Church Rd		NS Harrisburg Division Track Chart 2008	10/25/2011	TRUE
Lehigh Line	_	Creek		NS Harrisburg Division Track Chart 2008	10/25/2011	TRUE
Lehigh Line		Mulchwy Creek		NS Harrisburg Division Track Chart 2008	10/25/2011	TRUE
Lehigh Line		Pattenburg Rd		NS Harrisburg Division Track Chart 2008	10/25/2011	TRUE
Lehigh Line	_	Creek		NS Harrisburg Division Track Chart 2008	10/25/2011	TRUE
Lehigh Line		Turkey Hill Rd		NS Harrisburg Division Track Chart 2008	10/25/2011	TRUE
Lehigh Line		Muscntg Creek		NS Harrisburg Division Track Chart 2008	10/25/2011	TRUE
Lehigh Line	_	Route 639		NS Harrisburg Division Track Chart 2008	10/25/2011	TRUE
Lehigh Line	_	Creek Road	_	NS Harrisburg Division Track Chart 2008	10/25/2011	TRUE
Lehigh Line		Route 519		NS Harrisburg Division Track Chart 2008	10/25/2011	TRUE
Lehigh Line	_	Pursell St		NS Harrisburg Division Track Chart 2008	10/25/2011	TRUE
Lehigh Line	_	Center St		NS Harrisburg Division Track Chart 2008	10/25/2011	TRUE
Lehigh Line		Stockton St		NS Harrisburg Division Track Chart 2008	10/25/2011	TRUE
Lehigh Line		Delaware River		NS Harrisburg Division Track Chart 2008	10/25/2011	TRUE
Lehigh Line	61.92	Creek	10/25/2011	NS Harrisburg Division Track Chart 2008	10/25/2011	TRUE

#### APPENDIX E: RAIL DEMAND - DETAILED MODELING APPROACH

### **Detailed Modeling Approach**

The mode choice model is specified using a binomial logit functional form. The dependent variable can be described as the "log-odds" of choosing rail over truck. Mathematically, the log-odds can be calculated for a particular transportation market (domestic carload, international carload, intermodal) as:

$$\ln \frac{P_{ij}}{(1-P_{ij})}$$

where P is the market share of rail; *i* indexes the commodity at the two-digit STCC code level and *j* the origin-destination pair.

These data are calculated using Transearch. An advantage of using this specification is that it binds the rail share between 0 and 1 and in addition, produces a smooth S-Curve that is a reasonable approximation of the path of mode shares. The log-odds are regressed on cost estimates for each market based on cost estimates developed by the U.S. Department of Transportation Federal Railroad Administration for their Intermodal and Inventory Cost Model, used to predict the extent to which changes in generalized costs impact the shipper choice of model shares. This model was used to generate per mile shipping cost estimates across the categories of transportation operations, inventories, warehousing and ordering for specific two-digit STCC commodity classifications. The estimates were subsequently assigned to matching Transearch data for cargoes relevant to the NJTPA market.

The generalized cost approach was chosen as the optimal means of gauging modal share changes that may arise from capital improvements in transportation infrastructure. For example, improvements to the rail system, holding constant over-the-road service levels and all other cost categories, would be expected to widen the cost differential between truck and rail and therefore compel some shippers to change their model of transport from truck to rail. Thus the magnitude of the truck to rail diversion rests on the potential cost-savings to shippers impacted by the improvement.

The logit model was used as the primary tool in defining the quantitative relationship between the share of rail tonnage and the generalized cost differentials. We define our market as freight carried either by rail or by truck. We therefore eliminate from the econometric model all freight that is carried by air, water or pipeline under the assumption that these transportation markets are separate from rail and truck and therefore offer no opportunity for substitution. Similarly, we eliminate all NAFTA-related cargoes because there are no precise origin destination data for traffic moving to and from Canada and Mexico. This precludes the application of appropriate cost data to the individual commodity movements. Nevertheless, when the rail forecasts are complete, these tonnages are included in the market share to provide an estimate for rail share in the aggregated transportation market. Canada and Mexico are important regional trade partners with Mexico being an important growth market.

The model was developed to forecast only relative changes in mode share due to expected changes in generalized cost of transportation. Assuming no changes in cost the model assumes base year (2007 Transearch) mode share remains unchanged and increases / decreases in volume

are accounted through increases in total truck and rail tonnage forecasts developed as part of the 2040 Freight Industry Level Forecasts. In addition the analysis is "unconstrained" and does not take into account anticipated changes in capacity. These are taken into account separately as part of the anticipated impacts of major economic trends. The model takes into account the varying cost of rail per mile by different origin and destination.

#### **Detailed Model Results**

The following Tables contain the results of the model using a cross-section of shipments relevant to the NJTPA freight transportation market for 2007.

Table 1 displays the results for domestic carloads. The coefficients of particular interest are the cost ratio (rail/truck) and the stand-alone rail transportation operating cost per mile. The adjusted R-Squared is 0.28, which indicates that 28 percent of the variance in the log-odds is explained by the variables in the model. Cross-sectional models generally have lower R-square statistics compared to time series models, which tend to have extremely high r-squares.

Table 1: Domestic Rail Carloads Econometric Results<sup>1</sup>

Variable	Coefficient	Std. Error	t-Statistic	Prob.		
Independent Variables						
Constant	4.541	3.037	1.50	0.136		
LOG(Inventory + Warehousing + Ordering Cost Ratio) <sup>2</sup>	-5.758	1.914	-3.01	0.003		
LOG(Rail Transport Operating Cost)	-5.569	1.103	-5.05	0.000		
Commodity Code	e Dummy Varial	oles				
STCC2=Farm Products	3.384	1.849	1.83	0.068		
STCC2=Food and Kindred Products	0.081	1.610	0.05	0.960		
STCC2=Lumber or Wood Products	0.505	1.653	0.31	0.760		
STCC2=Pulp, Paper and Allied Products	2.777	1.648	1.69	0.093		
STCC2=Chemicals or Allied Products	1.352	1.679	0.80	0.422		
STCC2=Petroleum or Coal Products	3.144	1.811	1.74	0.084		
STCC2=Rubber or Misc. Plastic Products	-3.608	2.188	-1.65	0.100		
STCC2=Clay, Concrete Glass or Stone Products	0.206	1.681	0.12	0.903		
STCC2=Primary Metal Products	2.659	1.654	1.61	0.109		
STCC2=Fabricated Metal Products	3.696	2.617	1.41	0.159		

<sup>&</sup>lt;sup>1</sup> There were 302 observations for this regression. Dummy variables by State were included for freight originating in different regions (38 dummy variables) and have not been shown in the interest of space.

<sup>&</sup>lt;sup>2</sup> This the ratio of inventory, warehousing and ordering cost of rail to truck

Variable	Coefficient	Std. Error	t-Statistic	Prob.	
STCC2=Electrical Machinery, Equipment or Supplies	5.414	2.229	2.43	0.016	
STCC2=Transportation Equipment	6.535	1.806	3.62	0.000	
Adjusted R-squared = 0.282					
F-statistic = 3.269					
Probability F-Stat= 0.000					

Source: HDR Analysis

For both cost variables, the signs of the coefficients were negative as expected and statistically different from zero. The broad interpretation is that as the rail/truck ratio of aggregated inventory, warehousing and ordering costs rise, as these costs for rail rise relative to costs for trucks, the log-odds of choosing rail diminish. Similarly, as the stand-alone transportation costs of rail increases, the log-odds of choosing rail over truck diminish. The remaining variables in the model are "dummy" variables or variables that indicate with a value of 1, whether the shipment is of a particular origin (at the FIPS level / State level) or a particular commodity (at the two-digit STCC level). These variables were included because some cargo origins will offer more opportunity for shippers to switch to rail because they will have adequate infrastructure. Similarly some STCC codes will be more likely to switch to rail owing to their physical dimensions, value, or other unobserved (in the Transearch data) characteristics. The coefficients estimated for the dummy variables should be interpreted as relative to the overall constant term. A positive coefficient implies a higher likelihood of switching and a negative coefficient implies a lower likelihood of switching.

In the international carload market, results reported in Table below, only the inventory cost variables displayed both the correct signs and were statistically different from zero. These results indicate that the higher is the value of the cargo and therefore the higher is the inventory costs of the cargo, the more likely shippers are to choose truck over rail.

Table 20: International Carloads Econometric Results<sup>3</sup>

Table 20. International Carloads Leonometric Results						
Variable	Coefficient	Std. Error	t-Statistic	Prob.		
Independent Variables						
Constant	-3.845	3.476	-1.11	0.271		
LOG(Rail Inventory Cost Per Mile)	-6.118	2.478	-2.47	0.015		
LOG(Truck Inventory Cost Per Mile)	1.879	1.017	1.85	0.067		
Commodity Code Dummy Variables						
STCC2=Food and Kindred Products	0.717	1.984	0.36	0.719		
STCC2=Lumber or Wood Products	-1.497	2.599	-0.58	0.566		

<sup>&</sup>lt;sup>3</sup> There were 167 observations for this regression. Dummies were included for commodity codes and origin regions by State (33 dummy variables).

STCC2=Pulp, Paper and Allied Products	1.294	2.057	0.63	0.530		
STCC2=Chemicals or Allied Products	1.021	1.967	0.52	0.605		
STCC2=Clay, Concrete Glass or Stone Products	-2.972	2.692	-1.10	0.272		
STCC2=Primary Metal Products	0.982	1.998	0.49	0.624		
STCC2=Transportation Equipment	8.367	3.342	2.50	0.014		
STCC2=Misc. Manufacturing Products	-0.694	3.412	-0.20	0.839		
A	Adjusted R-squared = 0.231					
F-Statistic = 2.160						
Prob. F-Stat=0.001						

Source: HDR Analysis

The intermodal market was modeled using the ratio of total rail costs per mile to trucking costs per mile. Again, the coefficient exhibits the expected sign and is statistically significant (different from zero) at the 10 percent level. Different models for international intermodal and domestic intermodal. The dataset for international intermodal had fewer observations and models resulted in suspiciously high r-squared. Dummy variable approaches were also investigated but resulted in counter-intuitive coefficient signs further confirming suspicions regarding high r-squares for the smaller sample.

Table 21: Intermodal Econometric Results<sup>4</sup>

Variable	Coefficient	Std. Error	t-Statistic	Prob.		
LOG(Rail Intermodal cost Per Mile /						
Trucking Cost Per Mile)	-5.657	3.124	-1.81	0.072		
A.D						
Adjusted R-squared=0.172						
F-	F-Statistic: 3.09					
Drah F Ctat 0 000						
Prob. F-Stat=0.000						

Source: HDR Analysis

### Forecasting Future Cost Estimates

The above models define the quantitative relationship between the log-odds of choosing rail over truck and the differential costs associated with each mode. In the next phase, we project

 $<sup>^4</sup>$  A total of 213 observations were included in this regression. No commodity codes dummies were included however origin region dummy variables were included (21 dummy variables).

relevant costs by mode for the key forecast years. The estimated coefficients derived from the above econometric models are then applied to these costs across origin-destination pairs and relevant commodities. The estimated shares from this exercise are subsequently applied to the tonnage forecasts developed as part of the NJTPA 2040 Freight Industry Level Forecasts Study.

Cost assumptions included transportation cost increases, inventory costs, warehousing cost increases and ordering cost increases. Base case assumptions along with low and high case assumptions were developed. Base case assumptions are presented and discussed below.

The Producer Price Index (PPI) published by the US Bureau of Labor Statistics includes indices for each relevant cost component except for "Ordering". However, the Ordering component does not vary between rail and truck and is therefore irrelevant in calculating the cost differential.

Both trucking and rail costs are heavily dependent upon diesel fuel prices and therefore diesel fuel price forecasts will serve as a proxy for operating costs in both modes. The diesel price forecast is taken directly from the US Energy Information Agency (EIA) for the years through 2035. After 2035, we apply the 2035 growth rate. Assumed growth rates are shown in Table 2: below along with yearly projections displayed in Figure 1 below. For the impacts of cost increases on mode share only growth rates of fuel prices are relevant.

Table 2: Increases in Transportation Cost (Base Case Assumption)

	Diesel Price Forecast (\$ 2009 per gallon)	Average Annual Increase	Transportation Cost Avg. Annual Increase
2010	2.9		
2020	3.5	2.00%	2.00%
2030	3.83	0.86%	0.86%
2040	4.3	1.05%	1.05%

Source: 2011 Reference Case Scenario, Energy Information Agency

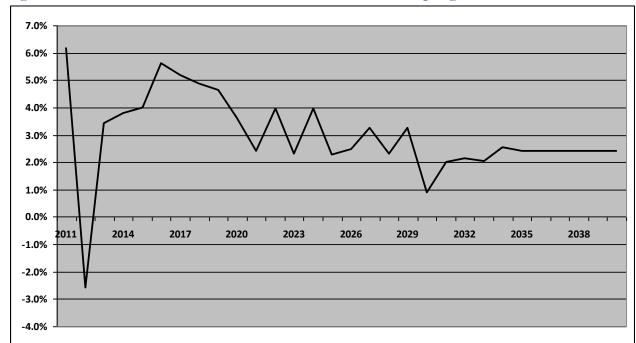
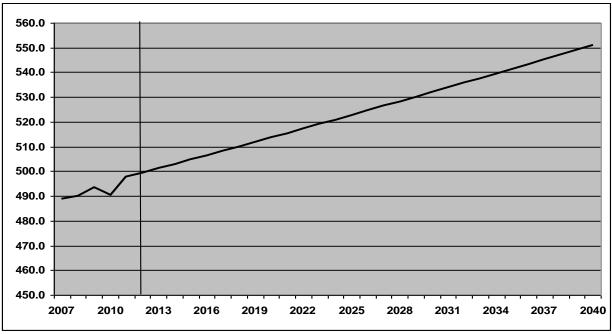


Figure 1: US EIA Diesel Real Price Growth Forecast, 2009 \$'s per gallon.

Source: 2011 Reference Case Scenario, Energy Information Agency

Inventory costs have been relatively flat compared to other generalized costs of transport. The US PPI fore Department Store Inventory costs shows a 5-year average annual increase of 0.35 percent. Projecting this forward yields the trajectory in Figure 2.

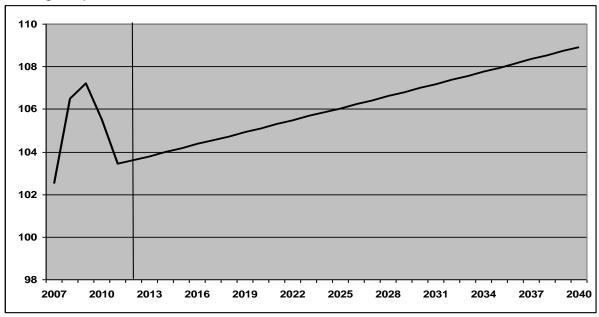
Figure 2: Department Store Inventory Cost Index History and Forecast (Base Case Assumption)



Source: Bureau of Labor Statistics

Warehousing costs are dependent to a large extent on capacity. Warehousing costs have thus been relatively flat, rising just 0.18 percent per year since 2007 on a compound average annual basis and falling sharply from 2009 to 2011. This low-growth trend is expected to continue over the long-term as the logistics industry continues to expand.

Figure 3: Warehousing and Storage Cost Index History and Forecast (Base Case Assumption)



Source: Bureau of Labor Statistics

### APPENDIX F: PASSENGER DEMAND AND RIDERSHIP FORECASTS

### Regional Service Summaries

The numbers of current average weekday trains are shown in 14 for both Amtrak and New Jersey Transit. Amtrak operates on the average weekday almost 50 round trip trains between Trenton and New York as noted below New Jersey Transit operates a higher number of round trip trains per day on key segments and slightly lower at Trenton.

Table I: Current Average Weekday Trains (by Interlocking Segment)

	Inter City Rail / Amtrak	Commuter Rail / NJT
New York to Trenton		
PSNY – Secaucus	100	359
Secaucus – Swift	100	359
Swift – Hudson	100	239
Hudson – Newark	100	313
Newark – Hunter	100	313
Hunter – Union	100	251
Union – County Interlocking	100	155
County Interlocking - Trenton	100	114

Source: NEC Infrastructure Master Plan

#### Summary of Current Ridership on Rail Lines

#### NJ Transit

Rail Transit ridership in the NJTPA Region is summarized in the table below that shows the average daily ridership by geographical station of boarding. On an average weekday nearly 259,900 riders used the New Jersey transit system. The highest trips are experienced by the Northeast Corridor (NEC) with over 100,000 riders per day.

The ridership data are based on the geographical location of each boarding station not the particular train service being utilized by the rider. For example a rider that boards the train at Secaucus (part of the Northeast Corridor) is considered a NEC rider even though trains such as the Coastline trains, Montclair-Boonton trains all provide connections between Secaucus and New York City. The ridership data does not consider which of those trains the rider may potentially use, rather treats all those riders as NEC riders geographically.

The transfers do not actually represent additional riders, but rather rail-to-rail transfers some of the daily 260,000 riders must make to complete their journey. For example a Ridgewood-NY Penn trip requires a transfer at Secaucus; that trip would be shown as a Ridgewood boarding and a transfer.

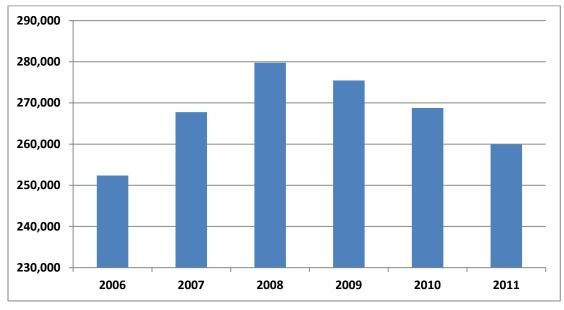
Table 2: Summary of Current NJ Transit Rail Ridership in the NJTPA Region

Line	FY 2011
Raritan Valley Line	21,250
Morris & Essex	52,300
Coastline	25,000
Northeast Corridor	110,800
Montclair Boonton Line	15,050
Main Line Bergen County	25,750
Pascack Valley	6,750
Atlantic City	2,950
Meadowlands	50
Rail Subtotal	259,900
Transfers	22,900
Rail Total	282,800

Source: New Jersey Transit

Figure 1 shows the rail system wide average weekday ridership growth for New Jersey Transit for fiscal years 2006 to 2011. Average weekday ridership reached a peak in 2008 and has since declined slightly to around 260,000 riders on the average weekday.

Figure 1: Historical Average Weekday Ridership



Source: New Jersey Transit

#### **Amtrak**

Amtrak's ridership on the Northeast corridor continues to grow. As shown in Figure 2 ridership in the Northeast corridor grew from 10.4 million riders in fiscal year 2010 (October 2009 – September 2010) to 10.9 million riders in fiscal year 2011. During 2010 – 11, Northeast regional service ridership and Acela ridership both increased approximately five percent over the previous year. In Fiscal year 2009 total ridership was 10 million. The ridership estimates show riders who travel through New Jersey as well as those riders who do not travel through New Jersey and are travelling for example from New York to Boston.

12,000
10,000
8,000
6,000
4,000
2,000
FY 11
FY 10

Figure 2: Amtrak Ridership on the Northeast Corridor

Source: Amtrak Monthly Performance Reports

Total Amtrak ridership (boardings and alightings) in New Jersey increased from 1.6 million riders during fiscal year 2010 to 1.67 million riders in fiscal year 2011. These ridership estimates include only to or from destinations within New Jersey and not passengers who are passing through New Jersey on their way to New York for example.

Table 3: Amtrak Ridership in New Jersey

City	FY 10 Boards + Alightings	FY 11 Boards + Alightings
Metropark	388,371	396,902
New Brunswick	6,609	6,678
Newark	658,089	683,626
Newark Airport	116,526	120,428
Princeton Junction	40,692	39,573
Trenton	420,533	424,068
Total	1,630,820	1,671,275

Source: Amtrak State Fact Sheet

### Summary of Ridership Forecasts on Rail lines

#### NJ Transit

Given recent developments with cancellation of the Access to the Regions Core (ARC) trans-Hudson tunnel, regional forecasts for ridership that included the ARC as planned development were likely to over predict ridership as well as train service assumptions. As a result the most relevant forecasts for ridership in the area were those that exclude the construction of the tunnel from forecast scenarios.

The table below shows peak period passenger rail trips by line and major terminal. The forecasts assume that the ARC tunnel is not constructed. Rail trips are expected to increase at about two percent per annum to 2030. The Northeast Corridor and the North Jersey Coast Line, despite accounting for almost 50 percent of the ridership currently, are expected to grow around two percent per annum. Faster growth is forecast for the Bergen Line, Monclair-Boonton Line and Port Jervis Line at about 2.5 percent per annum.

Table 4: New Jersey Transit Peak Period (6am – 10am) Rail Trips by Line & Terminal

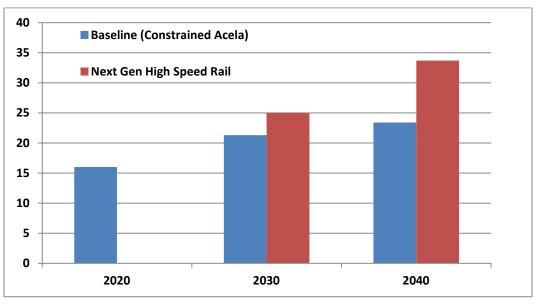
	2005 Existing			2030			2005	2030	2005-30
NJ Transit Lines	New York	Newark Penn	Hoboken	New York	Newark Penn	Hoboken	Total	Total	CAGR
Main / Bergen	1,150	-	5,500	4,775	-	7,618	6,650	12,393	2.5%
Montclair - Boonton	1,200	-	1,950	3,653	-	1,995	3,150	5,648	2.4%
Morris and Essex	9,600	-	3,600	13,012	-	4,744	13,200	17,756	1.2%
NEC and NJCL <sup>1</sup>	23,400	8,700	650	32,718	20,642	455	32,750	53,815	2.0%
Raritan Valley	3,000	3,650	-	4,661	5,944		6,650	10,605	1.9%
Pascack Valley	500	-	2,500	2,040	-	3,747	3,000	5,787	2.7%
Port Jervis	370		1,700	937	-	2,899	2,070	3,836	2.5%
Total	39,220	12,350	15,900	61,796	26,586	21,458	67,470	109,840	2.0%

Source: NJ Transit, Access to the Regions Core Final Environmental Impact Statement

#### Amtrak

Amtrak ridership is forecast to grow from 16 million riders in 2020 to 23.4 million riders in 2040. If improvements are made to the Northeast Corridor to provide high speed rail, ridership is expected to increase to 25 million by 2030 and nearly 33.7 million by 2040.

Figure 3: Amtrak Ridership Forecasts



Source: Amtrak Northeast Corridor Master plan

<sup>&</sup>lt;sup>1</sup> Northeast Corridor (NEC) and New Jersey Coast Line (NJCL)

The above ridership presents overall ridership growth in the Northeast corridor. Ridership passing through New Jersey is expected to be lower. Ridership for 2040 is shown in the table below. The Keystone Corridor links New York City with Philadelphia and Harrisburg.

Table 5: Ridership Forecasts for 2040 in the Northeast Corridor

	NE	C Master P	lan	Next- Gen High Speed Rail Plan			
Annual NEC Ridership 2040 (Millions)	Acela	Regular	Total	Next- Gen High Speed Rail	Regular	Total	
South of New York City	3.7	9.4	13.1	7.1	9	16.1	
Through New York City	0.6	1.5	2.1	3.4	1.5	4.9	
Keystone Corridor	0	2.1	2.1	0.5	2	2.5	

Source: Amtrak NEC Masterplan

Ridership south of New York City passing through New Jersey is expected to reach 13.1 million, along with through trips from New York City which are expected to be 2.1 million in 2040. Over all according to the NEC Masterplan ridership is expected to be 17.3 million for passengers in New Jersey compared to 23.4 million for the Northeast Corridor as a whole. If High speed rail improvements are made to the NEC then total ridership through New Jersey is expected to 23.5 million compared to 33.7 million for the NEC corridor as a whole.



